Data Collection Sheet **T1** Salvation Army Hall Name: 743 Sandy Bay Rd Sandy Bay Hobart Place of Worship Hall Type: Feature Type: Residential, Habitation Use: Archit. Style: Vernacular Weatherboard Corrugated Iron Walls: Roof: Floors: Integrity: Intact Attic: Basement: Nominated By: Set back from Sandy Bay Rd in an elevated position. The hall has a strong street presence with views to the road Visual and the river beyond. Relationships Erected by the Salvation Army in 1946 when the district surrounding it began to experience rapid suburbanisation. Historical Relationship: A plain weatherboard hall with a corrugated iron gabled roof with a skillion to the north. It is rectangular in plan and Description: rests on a concrete brick base. It features twelve pane double hung sash windows, gable vents and tin roof ventilators. Although now a private residence it retains signage identifying it as a Salvation Army Hall.

#### STATEMENTS OF SIGNIFICANCE

(a)-Historical: (e)-Creative / Technical:

The hall is of cultural heritage significance because it demonstrates the growth of suburbanisation of Lower Sandy Bay following World War II and the concomitant growth of social and religious services to cater for the population.

(b)-Rarity:

(c)-Research Potential:

(d)-Representative of:

The hall is of cultural heritage significance because it demonstrates the principal characteristics of postwar halls built at a time of material shortages.

Status:

(t)-Cc	mmunity:
--------	----------

The hall is of cultural heritage significance because it has strong links with the immediate community due to its former use as a place of worship.

(g)-Association:

The hall is of cultural heritage significance because it is part of a statewide network of religious structures erected by the Salvation Army.

Supported:	Not Supported:	Refer:	Signed:	/	/	01/11/2010

Name:	House

Type: Residential, Habitation Feature Type: House; Garden; Mature trees

Use: Residential, Habitation Archit. Style: Victorian domestic

Walls: Weatherboard Roof: Corrugated Iron

Floors: 1 Integrity: Intact

Attic: Basement: Nominated By:

Visual The cottage is set above Sandy Bay Rd with views over the Derwent River and backing onto extensive bushland. It is obscured from Sandy Bay Rd by a well established garden with shrubs and two large mature pines.

Historical Relationship:

The cottage dates from the late nineteenth century and is a remnant of the former rural character of the district.

Description: A small single storey weatherboard cottage with a corrugated iron hipped roof, corbelled chimneys, top and side lights to the front door and a verandah on three sides. The verandah is supported by timber posts and has a plain timber balustrade and frieze. It is set in established gardens with two very large pine trees at the front.





#### STATEMENTS OF SIGNIFICANCE

(a)-Historical:	(e)-Creative / Technical:
-----------------	---------------------------

The house is of cultural heritage significance because it demonstrates the early settlement and land use pattern of Lower Sandy Bay.

(b)-Rarity: (f)-Community:

(c)-Research Potential: (g)-Association:

(d)-Representative of:

The house is of cultural heritage significance because it is a typical example of late nineteenth century domestic and rural architecture in Tasmania.

Supported:	Not Supported:	Refer:	Signed:		01/11/2010

Name:	House
maille.	110000

Historical

Description:

764 Sandy Bay Rd Sandy Bay Hobart

Type: Residential, Habitation Feature Type: House;

Use: Residential, Habitation Archit. Style: Federation domestic

Walls: Asbestos cement Roof: Corrugated iron

Floors: 1 Integrity: Intact

Attic: Basement: Nominated By:

Visual Adjacent to Sandy Bay Rd and with extensive views over the Dewent River. A row of small trees separates the house from Sandy Bay Rd.

Relationships house from Sandy Bay Ro

Relationship:

A medium sized, early fibro house with a corrugated iron roof featuring a central hipped section and gabled wings on either side projecting to both street and river elevations. The gables feature roughcast and timber decoration typical of the period. The house is imposing from the river with a verandah running between the gables and square

An early asbestos cement house in Sandy Bay built in the style of the late nineteenth/early twentieth century.

bays in each gable.





#### STATEMENTS OF SIGNIFICANCE

(8	a)-Historical:	(e)-Creative / Technical:

The house is of cultural heritage significance because it demonstrates the early use of asbestos cement in Tasmania for building purposes.

(b)-Rarity: (f)-Community:

The house is of cultural heritage significance because it is a rare early example of asbestos cement construction in Tasmania.

(c)-Research Potential: (g)-Association:

(d)-Representative of:

The house is of cultural heritage significance as it demonstrates the characteristics of early twentieth century architecture utilising a newly developed building material.

Supported:	Not Supported:	Refer:	Signed:		 01/11/2010	

Hobart

Name:	Milepost
	780a opp Sandy Bay Rd
Type:	Transport, Land routes
Use:	Transport, Land routes
Walls:	Concrete
Floors:	

Feature Type:

Sandy Bay

Milepost

Archit. Style:

Not applicable

Roof:

Integrity:

Attic:

Basement:

Nominated By:

Slightly damaged

Visual Relationships Located adjacent to Sandy Bay Rd south of Long Beach on a narrow stretch of road.

Historical

One of series of concrete mileposts placed on Tasmanian roads in the 1950s and 1960s.

Relationship: Description:

A concrete milepost, triangular in form with the inscriptions,

ΗV

and Н 4

The milepost has been painted but is in poor condition, with several chips on the leading edge and top.





# STATEMENTS OF SIGNIFICANCE

(a)-Historical:

(e)-Creative / Technical:

The milepost is of cultural heritage significance because it demonstrates postwar road signage technologies, pre-metric measurement schema and the former importance of Sandy Bay Road as a major route to the Huon valley.

(b)-Rarity:

(f)-Community:

(c)-Research Potential:

(g)-Association:

(d)-Representative of:

The milepost is of cultural heritage significance as it demonstrates the principle characteristics of postwar concrete roadside mileposts.

Supported:	Not Supported:	Refe	er:	Signed:		01/11/2010	٥

Name:	Dunoon

Type: Residential, Habitation Feature Type: House; Hedge

Use: Residential, Habitation Archit. Style: Federation Queen Anne

Walls: Brick Roof: Tile

Floors: 1.5 Integrity: Intact

Attic: Basement: Nominated By:

Visual Divorced from Sandy Bay Rd by a high fence and hedge, the house has an imposing view of the River Derwent. It Relationships is located 500m south of Long Beach.

Historical Relationship:

The house was built in c1915 at a time when the area below Long Beach began to experience increased suburbanisation.

Description: A fine large one and half storey (two and half storeys at the rear) brick residence with a tiled hipped roof with gables projecting to each elevation. The house has dormers to the front and rear with the rear dormer having a small

balcony. There are exposed rafters, terracotta finials, a return verandah to the front with a gabled entranceway, a verandah at the rear with timber balustrade and frieze, and bays to the front and rear. The gables feature scalloped tin decoration. Chimneys are roughcast and surmounted by terracotta pots. Windows are triple casement with toplights The house is in extensive gardens with a large cypress hedge to the front and side and numerous shrubs

including mature fruit trees at the rear.





# STATEMENTS OF SIGNIFICANCE

(a)-Historical:	(e)-Creative /	Technical:

Dunoon is of cultural heritage significance because it demonstrates the increased suburbanisation of Lower Sandy Bay this century, particularly by well-to-do residents.

(b)-Rarity: (f)-Community:

(c)-Research Potential: (g)-Association:

(d)-Representative of:

Dunoon is of cultural heritage significance because it demonstrates the principle characteristics of a substantial Federation Queen Anne residence.

Supported:	Not Supported:	Refer:	Signed:		01/11/2010

Name:	Sentosa

Type: Residential, Habitation Feature Type: House; Garden; Mature trees

Use: Residential, Habitation Archit. Style: Federation Arts and Crafts

Walls: Brick Roof: Tile

Floors: 1 Integrity: Intact

Attic: Basement: Nominated By:

Visual Located in a very prominent site on Blinking Billy Point almost at the waters edge, Sentosa has landmark qualities and articulates strongly to the river. It is surrounded by a paling fence and has no visual link with Sandy Bay Rd .

Historical The house reflects the growth of the Long Beach area in the first two decades of the twentieth century. The property has been subdivided in the past twenty years.

Description: A fine one and a half storey arts and crafts house of rendered brick with long tiled gabled roofs projecting to each elevation, roughcast chimneys with terracotta pots. Various gables are roughcast or clad with shingles. The riverside gable features an oriel window surmounted by a small vent. There are flush casement windows in other gables and a dormer to the northern elevation. The house has triple casement windows with toplights and a partially enclosed verandah to the river frontage. It is located in extensive grounds with several mature pines.





# STATEMENTS OF SIGNIFICANCE

(a)-Historical:	(e)-Creative / Technical:
-----------------	---------------------------

Sentosa is of historic cultural heritage significance because it demonstrates the increasing suburbanisation of Lower Sandy Bay as public transport links to the city were improved.

(b)-Rarity: (f)-Community:

(c)-Research Potential: (g)-Association:

## (d)-Representative of:

Sentosa is of historic cultural heritage significance because it demonstrates the principal characteristics of a fine Federation Arts and Crafts residence located in a prominent and landmark site.

Supported:	Not Supported:	Refer:	Signed:	/	/	01/11/2010

Name: Blinking Billy Point Pumphouse

652 adj Sandy Bay Rd Sandy Bay Hobart

Type: Services, Sewage and drainage Feature Type: Pumphouse

Use: Services, Sewage and drainage Archit. Style: Inter War Stripped Classical

Walls: Concrete Roof: Concrete

Floors: 1 Integrity: Intact

Attic: Basement: Nominated By:

Visual Relationships Located in an open setting on reclaimed land at the end of Blinking Billy Point close to the former sewerage outfall. The pumphouse is a low yet prominent landmark adjacent to the former Blinking Billy navigation light and searchlight emplacements. It lies on a piece of land being developed for recreational purposes. The open setting is an important element of the site's significance, emphasising its utilitarian function. Recent repainting of the pumphouse draws attention to the pumphouse and gives it a sculptural presence at odds with its former utilitarian function.

Historical Relationship:

The pumphouse was built in 1919 as part of the extension of the Hobart sewerage scheme to Lower Sandy Bay. It continued to operate as a pumphouse until the mid 1990s.

Description: A small yet well proportioned pumphouse of concrete with a corniced, flat concrete roof and metal grills over paired arched openings on three sides. The pumphouse is basically square in plan with from a semi-circular bay to the

river frontage. Iron pumping infrastructure remains in situ at the rear of the pumphouse.





#### STATEMENTS OF SIGNIFICANCE

## (a)-Historical:

The Blinking Billy Point pumphouse is of historic cultural heritage significance because it demonstrates the development of sewerage services in Hobart in the early twentieth century and the extension of those services to newly developing suburban areas. It also demonstrates the amalgamation of Hobart and Queenborough Councils which led to expenditure on infrastructure in Sandy Bay.

(b)-Rarity:

The Blinking Billy Point pumphouse is of historic cultural heritage significance because it is a rare example of a concrete pumphouse from the early twentieth century still retaining its original setting.

(c)-Research Potential:

The Blinking Billy Point pumphouse is of historic cultural heritage significance because it has the potential to yield important information about sewage treatment techniques and technology in the first quarter of the twentieth century.

## (d)-Representative of:

The Blinking Billy Point pumphouse is of historic cultural heritage significance because it demonstrates the principal characteristics of an early twentieth century services facility.

#### Status:

Su

(e)-	Creative	/ I e	ecnni	car:

The Blinking Billy Point pumphouse is of historic cultural heritage significance because it demonstrates the sewage treatment technology and philosophies which underpinned waste treatment in the early twentieth century.

-Co		

(g)-Association:

pported:	Not Supported:	Refer:	Signed:	01/11/2010

Name: Derwent Water

2 Derwent Water Ave Sandy Bay Hobart

Type: Residential, habitation Feature Type: House; Mature trees; Garden

Use: Residential, habitation Archit. Style: Inter War Georgian Revival

Walls: Brick Roof: Tile

Floors: 2 Integrity: Intact

Attic: Basement: Nominated By:

Visual Set back from Derwent Water Ave and well back from Sandy Bay which it addresses. The house is in a large and Relationships established garden and is difficult to view form either road.

Historical Relationship: Derwent Water was built in c1923 on the site of the original c1830 two storey sandstone mansion of the same name. The property was owned by the Lord family for many years.

Description: An imposing two storey brick residence with a tiled hip roof, set in a large established garden. The house is similar in design and proportion to the original mansion which it replaced. It is a Georgian Revival residence, symmetrical in aspect with an arched portico to the front door. It has twelve pane double hung sash windows, the upper level windows featuring shutters, brick quoins and further two storey wings to the rear. There is a late twentieth century concrete brick fence on the street boundary. The house is fine restrained example of an Inter War Georgian revival

residence.



# STATEMENTS OF SIGNIFICANCE

(a)-Historical: (e)-Creative / Technical:

Derwent Water is of historic cultural heritage significance because it is a major interwar residence built on the site of an earlier colonial and with stylistic references to the earlier dwelling. It demonstrates the land use patterns of Sandy Bay, with the property giving its name to the immediate neighbourhood and to the street on which it lies.

(b)-Rarity:

(c)-Research Potential:

Derwent Water has the potential to yield important information, of an archaeological nature, that has the potential to contribute to a greater understanding of Tasmania's history.

(d)-Representative of:

Derwent Water is of historic cultural heritage significance because it is a fine example of an Inter War Georgian Revival mansion built with stylistic references to an earlier residence on the site and complete with an established garden and mature exotic trees.

Status:

Derwent Water is of historic cultural heritage significance because of its close association with the prominent Sandy Bay family, the Lord's

Supported:	Not Supported:	Refer:	Signed:		01/11/2010

(f)-Community:

(g)-Association:

Name:	House

13 Beach Rd Sandy Bay Hobart

Type: Residential, Habitation Feature Type: House; Garden

Use: Residential, Habitation Archit. Style: Federation Queen Anne

Walls: Rendered brick Roof: Tile

Floors: 1.5 Integrity: Intact

Attic: Basement: Nominated By:

Visual Relationships Located opposite Long Beach on the edge of extensive parkland and near the small Lower Sandy Bay shopping centre. The house is set in a mature garden and is largely obscured from the road. It is part of a small group of fine houses built in the early twentieth century after subdivision of the area.

Historical Relationship:

The house is one of three major houses built on Beach Road in the early twentieth century and reflects the increasing suburbanisation of the area after the extension of the tram service in the late nineteenth century.

Description:

A 1.5 storey rendered brick house with a tiled hip roof and a gable projecting to the street. There is a bay in the gabled wing and an octagonal turret at the opposite front corner. There are upstairs additions with gables to the front and rear and flat roofed dormers to the sides. Lower floor windows to the front are double hung sash while the upper level windows are casement. Top and side lights to the front door feature stained glass. The house is located in a fine established garden.

(g)-Association:





#### STATEMENTS OF SIGNIFICANCE

(a)-Historical: (e)-Creative / Technical:

The house is of historic cultural heritage significance because it is one of a number of fine and substantial house built in Lower Sandy Bay in the early twentieth century following the extension of the tram service. It demonstrates the increasing suburbanisation of the district as it changed from a predominantly rural area to a residential district.

(b)-Rarity: (f)-Community:

(d)-Representative of:

(c)-Research Potential:

The house is of historic cultural heritage significance because it demonstrates the principal characteristics of a Federation Queen Anne house in a fine garden setting.

Supported:	Not Supported:	Refer:	Signed:	01/11/2010

Hobart

Name:	Cranleig
	a

Beach Rd Sandy Bay

Type: Residential, Habitation Feature Type: House; Garden

Use: Residential, Habitation Archit. Style: Federation Arts and Crafts

Walls: Rendered brick Roof: Tile

Floors: 1 Integrity: Intact

Attic: Basement: Nominated By:

Visual Located opposite Long Beach on the edge of extensive parkland and near the small Lower Sandy Bay shopping Relationships centre. It is part of a small group of fine houses built in the early twentieth century.

Historical Relationship:

The house was built by Frederick Medhurst in 1914 and formerly had extensive formal gardens with hedges, paths, etc. Medhurst was a pioneer in electronic communication in Australia, making the nation's the first shore to ship radio transmission in 1901. The house is one of three major houses built on Beach Road and reflects the increasing suburbanisation of the area after the extension of the tram service in the late nineteenth century.

Description: A fine 1.5 storey brick house with a gabled tile roof. The gables front all elevations and feature upper infilled sections, rooms in the gables with flush and oriel windows. The brickwork is rendered in roughcast. There is a small porch over the main entrance which is at the side of the building. The house is in a fine established garden.



# STATEMENTS OF SIGNIFICANCE

(a)-Historical:	(e)-Creative / Technical

Cranleigh is of historic cultural heritage significance because it is one of a number of fine and substantial house built in Lower Sandy Bay in the early twentieth century following the extension of the tram service. It demonstrates the increasing suburbanisation of the district as it changed from a predominantly rural area to a residential district.

(b)-Rarity: (f)-Community:

(c)-Research Potential: (g)-Association:

Cranleigh is of historic cultural heritage significance because it was built by Frederick Medhurst, a pioneer in the field of electronic communication in Australia and a colleague of Alexander Graham Bell, the inventor of the telephone.

(d)-Representative of:

Cranleigh is of historic cultural heritage significance because it demonstrates the principal characteristics of a substantial Federation Arts and Crafts house in a fine garden setting.

Supported:	Not Supported:	Refer:	Signed:	 	 01/11/2010

Data Collection Sheet T11 Newland Name: Beach Rd Sandy Bay Hobart Residential, Habitation House Type: Feature Type: Community Services, Public Health Serv Archit. Style: Federation Queen Anne Use: Rendered Brick Tile Walls: Roof: Floors: Integrity: Intact Attic: Basement: Nominated By: Located opposite Long Beach on the edge of extensive parkland and near the small Lower Sandy Bay shopping Visual centre. It is part of a small group of fine houses built in the early twentieth century. The house is set back from the Relationships street but has a strong street presence. Built by jam manufacturer Fred Peacock in 1910 the house was a well known Hobart seafood restaurant for a Historical number of years. It is one of three major houses built on Beach Road in the early twentieth century and reflects the Relationship: increasing suburbanisation of the area after the extension of the tram service there in the late nineteenth century. A fine two storey rendered brick residence with a tiled hip roof, now used as a medical centre. The house has a Description: verandah across the front with turned timber posts, timber frieze and brackets, a bay window on one side of the front, and a door with stained glass panels and top and side lights. There is a two storey bay on one side. Upstairs there is a gabled roof over a major balcony to the street which is accessed through an arched opening and features a timber balustrade. The gable features pressed metal and timber screening and timber brackets. Dormer windows are cut into the façade flanking the balcony. The name of the house is in art nouveau cement render beside the front door. The property includes a small single storey brick cottage at the rear. STATEMENTS OF SIGNIFICANCE (e)-Creative / Technical: Newland is of historic cultural heritage significance because it is residential district. (f)-Community: (b)-Rarity:

(a)-Historical:

one of a number of fine and substantial house built in Lower Sandy Bay in the early twentieth century following the extension of the tram service. It demonstrates the increasing suburbanisation of the district as it changed from a predominantly rural area to a

(c)-Research Potential:

(d)-Representative of:

Newland is of historic cultural heritage significance because it demonstrates the principal characteristics of a substantial Federation Queen Anne residence.

Status:

(g)-Association:

Newland is of historic cultural heritage significance because of its association with the prominent Hobart jam maker, Fred Peacock.

Supported:	Not Support	ed:	Refer:	Signed:		01/11/2010

Name: Long Beach Shelter Shed

Long Point Rd Sandy Bay Hobart

Type: Community Services, Recreation Feature Type: Shelter shed

Use: Community Services, Recreation Archit. Style: Federation

Walls: Weatherboard Roof: Corrugated iron

Floors: 1 Integrity: Intact

Attic: Basement: Nominated By:

Visual Located amongst mature trees towards Long Point in the popular Long Beach Reserve, the shelter shed has a Palationships picturesque setting near the beach.

retutionships 1 1 0

Historical Relationship: Erected after the Hobart City Corporation acquired the Long Point area for recreational purposes early in the twentieth century.

Description: A delightful weatherboard shelter shed with a colorbond gabled roof including a gabled section projecting to the

front elevation. The front gable features barge boards, a finial and timber screening. The shelter is sited on a

concrete floor and includes seats and tables.





#### STATEMENTS OF SIGNIFICANCE

(a)-Historical: (e)-Creative / Technical:

The Long Beach Shelter Shed is of historic cultural heritage significance because it demonstrates the extension of public open space in Hobart in the early twentieth century and the provision of public recreational facilities. This development reflects progressive philosophical thought and the moves to make Tasmania a picturesque and healthy holiday destination.

(b)-Rarity: (f)-Community:

The Long Beach Shelter Shed is of historic cultural heritage significance because it is a rare surviving example of a modest early twentieth century public recreational facility.

(c)-Research Potential: (g)-Association:

(d)-Representative of:

The Long Beach Shelter Shed is of historic cultural heritage significance because it demonstrates the principal features of modest public recreational facilities of the early twentieth century.

Supported: Not Supported: Refer: Signed: 01/1	11/2010

Name: N	Nutgrove
---------	----------

16 Nutgrove Ave Sandy Bay Hobart

Type: Primary Industry, Agriculture Feature Type: House

Use: Residential, Habitation Archit. Style: Victorian Georgian

Walls: Weatherboard Roof: Corrugated iron

Floors: 2 Integrity: Intact

Attic: Basement: Nominated By:

Visual Located near the beach in the Nutgrove area of Lower Sandy Bay, the house is a prominent defining landmark in a Relationships largely 1920s/30s suburban area of heritage significance. The house has a strong street presence.

Historical Relationship:

A major late Victorian residence in Lower Sandy Bay, the house was built by the Plenty farmer James Read in the 1880s. The house was named after a small grove of walnut trees on the property, which was subdivided by the Campbell family in the 1930s.

Description: A two storey weatherboard house with a corrugated iron hipped roof. It has a return verandah to both levels, partially enclosed across the front and one side. The verandah is supported by paired timber posts and features a timber frieze to the lower floor. Windows are double hung sash and there are top and side lights to the front door.

There is a skillion roofed ground floor pavilion to one side.





# STATEMENTS OF SIGNIFICANCE

(a)-Historical:	(e)-Creative / Technical:
(a)-Historical:	(e)-Creative / Technical:

Nutgrove is of historic cultural heritage significance because it was a major late Victorian farmhouse, which gave its name to the district after subdivision in the 1930s. It provides a strong reminder of the former rural history of an otherwise twentieth century neighbourhood and defines the district through its name.

(b)-Rarity: (f)-Community:

Nutgrove is of historic cultural heritage significance because it is a rare surviving example of a substantial late Victorian farmhouse in Lower Sandy Bay.

(c)-Research Potential: (g)-Association:

(d)-Representative of:

Nutgrove is of historic cultural heritage significance because of its ability to demonstrate the characteristics of a substantial late Victorian farm and its subsequent subdivision into an important residential area.

Supported:	Not Supported:	Refer:	Signed:	01/11/2010

Data Co	llection	ı Sheet		T14		
Name:	House					
	2	Nutgrove Ave	Sandy Ba	y Hobart		
Type:	Residentia	al, Habitation	Feature Type:	House; Garden; Garage; Fence		
Use:	Residentia	al, Habitation	Archit. Style:	Inter War Old English		
Walls:	Brick		Roof:	Tile		
Floors:	2		Integrity:	Intact		
Attic:		Basement:	Nominated By:			
Visual Relationships	Located in the Nutgrove estate, below Sandy Bay Rd and a short walk away from Nutgrove Beach. A prominent					
Historical Relationship:		er the subdivision o	of the Nutgrove estate by the Camp	obell family in the early 1930s.		
Description:	roof line gables, which is	s. The square bay a tall brick chimne	to the front also features a small ti y and ivy growing up the walls. It is nal brick fence with sandstone cop property.	d roof with gables projecting to all elevations and long filed roof. The house has leadlight windows in the situated in a picturesque and established gardening and a timber gate. A brick garage of similar style to		





The house is of historic cultural heritage significance because it is the major twentieth century residence on the Nutgrove estate demonstrating the growth of Lower Sandy Bay as a popular residential area. Its garage demonstrates the growth in popularity and affordability of private motor vehicles in the 1930s.

(f)-Community: (b)-Rarity:

(c)-Research Potential: (d)-Representative of:

(a)-Historical:

The house is of historic cultural heritage significance because it

The nouse is of historic cultural heritage significance because it	
demonstrates the principal characteristics of an Inter War Old	
English residence in its features, proportions, setting and fencing.	
Status:	

(g)-Association:

Supported:	Not Supported:	Refer:	Signed:	 01/11/2010

limatta

16 Elma Rd Sandy Bay Hobart

Type: Residential, Habitation Feature Type: House

Use: Residential, Habitation Archit. Style: Inter War Old English

Walls: Brick Roof: Corrugated iron

Floors: 1 Integrity: Intact

Attic: Basement: Nominated By:

Visual Located on an important corner in the Nutgrove estate, a short distance from Nutgrove Beach. The house is set close to the street boundary and has a strong articulation with both streets.

Historical Relationship: Elimatta was built by Dr Nairn Butler in the 1930s after the Nutgrove estate had been subdivided by the Campbell family. Dr Butler lived there with Allan Young (his batman from the war years) and Young's wife.

Description: An unusual low single storey brick house with a hipped corrugated iron roof with half hipped sections. The house has picturesque elements with contrasting colours in the brickwork, a half hipped roof (with pressed metal and timber screening below) over the entrance, prominent brick chimneys, eave brackets and a bay to the Nutgrove Ave elevation. There are modern iron gates to the front door and a picket fence. Windows are multi-paned sash and

casements. There is an extension to the rear of the house.





# STATEMENTS OF SIGNIFICANCE

(e)-Creative	Technical:
	(e)-Creative /

Elimatta is of historic cultural heritage significance because it is an important element of the Nutgrove estate and demonstrates the growing popularity of the district as a residential suburb.

(b)-Rarity: (f)-Community:

(c)-Research Potential: (g)-Association:

(d)-Representative of:

Elimatta is of historic cultural heritage significance because it demonstrates the principal characteristics of an Inter War Old English residence.

Supported:	Not Supported:	Refe	er:	Signed:		01/11/2010	٥

Name:	House
	2
Type	Resident

Sandy Bay

House, Garden

Residential, Habitation Type:

Residential, Habitation

Feature Type:

Walls: Brick Archit. Style:

**Federation Bungalow** 

Hobart

Tile Roof:

Floors:

Integrity:

Intact

Visual Relationships

Attic:

Use:

Located below Sandy Bay Rd on an important corner site in the Nutgrove area, the house is a short distance from Nutgrove Beach. It is set back from Elma Rd, but close to Heathorn Ave and has a modern block of flats to the rear.

Historical Relationship: The house was built in the early stages of the suburbanisation of the Nutgrove area after the subdivision of the

Sandown estate by the Heathorn family.

Basement:

Heathorn Ave

A fine modest single storey residence of brick with a tiled roof with both hips and gables. It has roughcast gables Description:

Nominated By:

over bays and paired windows. The tall battered chimneys are surmounted with terracotta pots. Verandahs are supported by masonry piers and timber posts and feature plain timber friezes and balustrades. The house retains

its original brick fence.





# STATEMENTS OF SIGNIFICANCE

(a)	-п	isto	1102	11.
(~,				~

(e)-Creative / Technical:

The house is of historic cultural heritage significance because it demonstrates the initial stages of the suburbanisation of the Nutgrove area.

(b)-Rarity:

(f)-Community:

(g)-Association:

(c)-Research Potential:

(d)-Representative of:

The house is of historic cultural heritage significance because it demonstrates the principal characteristics of a Federation Bungalow in an appropriate garden setting.

Supported:	Not Supported:	Refer:	Signed:		01/11/2010

Data Co	llection	n Sheet		T17				
Name:	Sorrento							
	593	Sandy Bay Rd	Sandy Bay	Hobart				
Type:	Residentia	al, Habitation	Feature Type:	House; Garden				
Use:	Residentia	al, Habitation	Archit. Style:	Federation				
Walls:	Weatherb	oard	Roof:	Corrugated iron				
Floors:	1		Integrity:	Largely Intact				
Attic:		Basement:	Nominated By:					
Visual Relationships		hed gardens and its		residence is partially shielded form the road by ndown Park and enjoys extensive views to the				
Historical Relationship:		The house predates the major twentieth century suburbanisation of Lower Sandy Bay, although it was built following the subdivision of part of the Fisher estate in 1895.						
Description:	from the been ex	A 1.5 storey weatherboard residence with a corrugated iron hipped roof and gabled bays projecting at 45 degrees from the front corners. The house is raised on posts and has a front verandah with timber frieze. The verandah has been extended with a treated pine deck. An added eyelid dormer was added to the front elevation in the 1920s. The house is set in established gardens.						
		And						



# STATEMENTS OF SIGNIFICANCE

(a)-Historical:	(e)-Creative / Technical:
The house is of historic cultural heritage significance because it is one of the early houses in the suburbanisation of Lower Sandy Bay.	
(b)-Rarity:	(f)-Community:
(c)-Research Potential:	(g)-Association:
(d)-Representative of:	
The house is of historic cultural heritage significance because it demonstrates the principal characteristics of a weatherboard Federation residence.	

Supported:	Not Sup	oorted:	Refer:	Signed:		01/11/2010

Data Co	llection Sheet			T18
Name:	House			
	1 Folder St	Sandy Ba	ау	Hobart
Type:	Primary industry, Agriculture	Feature Type:	House	
Use:	Residential, Habitation	Archit. Style:	Victorian Georgian	
Walls:	Weatherboard	Roof:	Corrugated iron	
Floors:	1	Integrity:	Largely Intact	
Attic:	□ Basement: □	Nominated By:		
Visual Relationships		dy Bay Rd south of Churchill Avening houses impede views to		
Historical Relationship:	The house is a late nineteent of the district's history.	h century farmhouse in Lower S	Sandy Bay and serves as a	reminder of an earlier phase
Description:	house has a front partially en with an iron railing. There is a	y weatherboard cottage with a closed verandah with a timber a four panelled timber door with cades subsequent to the cottag	frieze and balustrade and ac top and side lights and larg	ccessed by concrete steps
STATEMENT	IS OF SIGNIFICANCE			
(a)-Historical:		(e)-Crea	tive / Technical:	
	of historic cultural heritage signific the late nineteenth/early twentiet district.			
(b)-Rarity:		(f)-Com	munity:	
(c)-Research P	Potential:	(g)-Asso	ociation:	
(d)-Representa	ative of:			

The house is of historic cultural heritage significance because it demonstrates the principal characteristics of a modest late nineteenth century timber farm cottage.

Supported:	Not Supported:	Refer:	Signed:		01/11/2010

Name: L.J. Hooker

531 Sandy Bay Rd Sandy Bay Hobart

Type: Residential, Habitation Feature Type: Shop

Use: Trade and Exchange, Commercial Archit. Style: Victorian Georgian

Walls: Rendered brick Roof: Corrugated iron

Floors: 2 Integrity: Altered

Attic: Basement: Nominated By:

Visual Located on a prominent corner on Sandy Bay Rd, opposite the former Beach Tavern, the building is built to the

Relationships footpath alignment and has a strong street presentation. The single storey wing to the rear similarly is built to the footpath alignment. The building is a strong streetscape element which reinforces the nineteenth century character of the corner.

or the comer

Historical Relationship:

The single storey rear wing dates from the mid-nineteenth century while the two storey front wing appears to date from the late nineteenth. The bottom end of Lipscombe Avenue was one of the small early nodes of settlement in Lower Sandy Bay and is associated with the Lipscombe family.

Description: A two storey rendered brick building with a corrugated iron hip roof. There is a two storey weatherboard skillion at

the rear, while at the front there is now a shop with large plate glass windows and an awning cantilevered and suspended by an iron rod. Adjoining at the rear is a mid-nineteenth century brick cottage with a hipped corrugated

iron roof and sandstock brick chimneys.





# STATEMENTS OF SIGNIFICANCE

(a)-Historical: (e)-Creative / Technical:

The building is of historic cultural heritage significance because it demonstrates the early settlement pattern of Lower Sandy Bay around Lipscombe Ave.

(b)-Rarity: (f)-Community:

The building, in particular the single storey rear wing, is of historic cultural heritage significance because it is a rare example of a mid nineteenth century structure in Sandy Bay.

(c)-Research Potential: (g)-Association:

(d)-Representative of:

The site is of historic cultural heritage significance because it demonstrates the characteristics of mid to late nineteenth century architecture.

Supported: Not Supported: Refer: Signed: 01/1	11/2010

Name:	House
maille.	110000

3 Lipscombe Ave Sandy Bay Hobart

Type: Residential, Habitation Feature Type: House

Use: Residential, Habitation Archit. Style: Victorian Georgian

Walls: Brick Roof: Corrugated iron

Floors: 1 Integrity: Intact

Attic: Basement: Nominated By:

Visual Abutting the street the near the corner of Lipscombe Avenue and Sandy Bay Rd, the cottage reinforces the Relationships nineteenth century character of the lower end of Lipscombe Ave with its narrow lane like quality.

Historical A mid nineteenth century cottage, later extended in the twentieth century. The cottage was part of a small cluster of nineteenth century buildings on land owned by the Lipscombe family.

Description: A small brick cottage with an early gabled wing fronting the footpath and a twentieth century hipped wing set back. The early wing has a window with stone sill and shutters to the street adjacent to a bricked-in former entrance.

There is a weatherboard extension to the rear.





#### STATEMENTS OF SIGNIFICANCE

(a)-Historical:	(e)-Creative / Technical:

The cottage is of historic cultural heritage significance because it demonstrates the early settlement pattern of Lower Sandy Bay.

(b)-Rarity: (f)-Community:

The cottage is of historic cultural heritage significance because it is a rare surviving mid-nineteenth century brick cottage in Lower Sandy Bay.

(c)-Research Potential: (g)-Association:

The cottage is of historic cultural heritage significance because it has the potential to yield information on mid-nineteenth century building techniques.

### (d)-Representative of:

The cottage is of historic cultural heritage significance because it demonstrates the principal characteristics of a mid-nineteenth century brick cottage.

Supported:	Not Supported:	Refer:	Signed:	01/11/2010	

Name:	Thalassa
name:	HIIAIASSA

Type: Residential, Habitation Feature Type: House; Garden

Use: Residential, Habitation Archit. Style: Federation Queen Anne

Walls: Brick Roof: Corrugated iron

Floors: 1 Integrity: Intact

Attic: Basement: Nominated By:

Visual Relationships Located on the waterfront although its earlier direct river frontage has been severed by later subdivision. The house nonetheless retains a significant presence to and from the river. It is obscured from Sandy Bay Rd by a garden featuring mature exotic trees and shrubs.

Historical Thalassa wa

Thalassa was built around the turn of the century when Lower Sandy Bay was an increasingly popular residential area for successful Hobart businessmen, a popularity reinforced by the introduction of tram services in 1893.

Description:

Relationship:

A fine single storey brick house with a corrugated iron hip roof with gables projecting both to the road and river frontages. The house features bays, polychromatic brickwork, roughcast and timber infill in the gables, a gabled porch over the entrance, tall double hung sash windows and roughcast elements to the chimneys. There is a hip roofed extension to the side and a skillion roofed addition on the river frontage. There are two entrances at the front, one much grander than the other, suggesting a main and tradesman's entrance. The house is fronted by an established garden of exotic trees and shrubs.



#### STATEMENTS OF SIGNIFICANCE

(a)-Historical:

Thalassa is of historic cultural heritage significance because it demonstrates the development of Lower Sandy Bay as a residential area for successful Hobart businessmen in the late nineteenth/early twentieth centuries, particularly after the introduction of tram services in 1893.

(b)-Rarity:

(d)-Representative of:

(c)-Research Potential:

Thalassa is of historic cultural heritage significance because it demonstrates the principal characteristics of a Federation Queen Anne residence with Victorian Italianate elements.

Status:



e)-(	Creative	/ Tecl	hnical:

(f)-Community:

(g)-Association:

Supported:	Not Supported:	Refer:	Signed:	/		01/11/2010

Name:	House

Type: Residential, Habitation Feature Type: House

Use: Residential, Habitation Archit. Style: Federation bungalow

Walls: Weatherboard Roof: Corrugated iron

Floors: 1 Integrity: Intact

Attic: Basement: Nominated By:

Visual A house with a major presence to the Derwent River and Nutgrove Beach. Although its address is Sandy Bay Rd it is situated well away from the road and addresses the river and its neighbours. An integral element in a row of four

riverfront properties it is the best house in the group.

Historical Built by Mrs Golding in c1914. Mrs Golding's daughters, Mrs Ikin and Mrs Forsythe lived in the houses flanking Mrs

Relationship: Golding's residence.

Description: A fine single storey late Federation weatherboard house with a large hipped corrugated iron roof, a bay to the beach with a flying gable and tall chimneys with significant roughcast elements and surmounted by terracotta pots.

There is an infilled verandah on the beach frontage. The house has a small established garden.





#### STATEMENTS OF SIGNIFICANCE

(a)-Historical: (e)-Creative / Technical:

The house is of historic cultural heritage significance because it demonstrates the development of Lower Sandy Bay as a residential suburb in the first quarter of the twentieth century, particularly after the introduction of tram services in 1893. The house's historic significance is increased by its relationship to the adjacent properties which were originally owned by members of the same family.

(b)-Rarity:	f)-	Commu	nity
-------------	-----	-------	------

(c)-Research Potential: (g)-Association:

## (d)-Representative of:

The house is of historic cultural heritage significance because it demonstrates principle characteristics of a Federation Bungalow. This significance is increased by the residence's relationship to the adjoining property's and its relationship to the river.

Supported:	Not Support	ed:	Refer:	Signed:		01/11/2010

е	
(	Э

Description:

561 Sandy Bay Rd Sandy Bay Hobart

Residential, Habitation House; Garden Type: Feature Type:

Use: Residential, Habitation Archit. Style: Federation Queen Anne

Brick Corrugated iron Walls: Roof:

Floors: Integrity: Intact

Attic: Basement: Nominated By:

Located on a rise above Sandy Bay Rd with views to the River Derwent. The house is screened to some extent Visual from the road by hedges and gardens as well as its elevated position. The house is one of a row of substantial Relationships early twentieth century residences and is an integral element of the Sandy Bay Rd streetscape.

The house was built in the early twentieth century when Lower Sandy Bay was becoming an increasingly popular Historical residential location for successful Hobart businessmen. This development was reinforced by the provision of tram Relationship: services from 1893.

A very fine single storey brick house with a hipped corrugated iron roof with a pair of gables projecting to the road. The gables have pressed metal and timber decoration. There is a bullnosed verandah across the front of the house with timber posts and cast iron lace brackets. There are bays to the front elevation, flanking a front door featuring

(g)-Association:

top and side lights. The tall chimneys have terracotta pots and roughcast bulbous elements.





# STATEMENTS OF SIGNIFICANCE

(a)-Historical: (e)-Creative / Technical:

The house is of historic cultural heritage significance because it demonstrates the evolution of Sandy Bay as a popular residential suburb for successful Hobart businessmen in the late nineteenth/early twentieth century, a popularity reinforced by the introduction of tram services in 1893.

(f)-Community: (b)-Rarity:

(c)-Research Potential:

(d)-Representative of: The house is of historic cultural heritage significance because it

demonstrates the principal characteristics of a Federation Queen Anne residence with Italianate elements.

Supported:	Not Supported:	Refer:	Signed:	 01/11/2010

Name:	Otira
ranic.	Othic

Type: Residential, Habitation Feature Type: House; Garden

Use: Residential, Habitation Archit. Style: Federation Arts and Crafts

Walls: Brick Roof: Tile

Floors: 2 Integrity: Intact

Attic: Basement: Nominated By:

Visual Located on a rise above Sandy Bay Rd with views to the River Derwent. The house is screened to some extent from the road by hedges, gardens and its elevated position. The house is part of a row of substantial early twentieth

century residences and is an integral element in the Sandy Bay Rd streetscape.

Historical Relationship: The house was built in the first decades of the twentieth century when Lower Sandy Bay was becoming an increasingly popular residential suburb for successful Hobart businessmen. Its popularity was reinforced by the introduction of tram services in 1893.

Description: An unusual two storey brick home with a gabled tile roof, featuring three gables projecting to the road, side and

corner. The roof has terracotta ornamentation, while the gables feature small roughcast infill and paired arched

double hung sash windows. There is an enclosed verandah on the ground floor.





#### STATEMENTS OF SIGNIFICANCE

(a)-Historical: (e)-Creative / Technical:

Otira is of historic cultural heritage significance because it demonstrates the evolution of Lower Sandy Bay as a popular residential suburb for successful Hobart businessmen, particularly after the introduction of a tram service in 1893.

(b)-Rarity: (f)-Community:

(c)-Research Potential:

(g)-Association:

(d)-Representative of:

Otira is of historic cultural heritage significance because it demonstrates the principal characteristics of a Federation Arts and Crafts residence.

Supported:	Not Supported:	Refer:	Signed:		01/11/2010

Type: Residential, Habitation Feature Type: House; Garden

Use: Residential, Habitation Archit. Style: Federation Arts and Crafts

Walls: Brick Roof: Corrugated iron

Floors: 1 Integrity: Intact

Attic: Basement: Nominated By:

Visual Relationships Located on a rise above Sandy Bay Rd with views to the River Derwent. The house is screened to some extent from the road by hedges, gardens and its elevated position. The house is part of a row of substantial early twentieth century residences and is an integral element in the Sandy Bay Rd streetscape.

Historical Relationship:

The house was built in the first decades of the twentieth century when Lower Sandy Bay was becoming an increasingly popular residential suburb for successful Hobart businessmen. Its popularity was reinforced by the introduction of tram services in 1893.

Description: An eclectic early twentieth century brick home of 1.5 storeys with a hipped corrugated iron roof featuring timber finials at its corners. There is an eyelid dormer to the front, a hip roofed pavilion to the front with a square bay and

timber and roughcast decorative elements, a verandah with a timber frieze and paired timber posts. The tall chimneys have a roughcast section in the upper guarter. The house is set in an established garden.





# STATEMENTS OF SIGNIFICANCE

(a)-Historical: (e)-Creative / Technical:

The house is of historic cultural heritage significance because it demonstrates the evolution of Lower Sandy Bay as a popular residential suburb for successful Hobart businessmen, particularly after the introduction of a tram service in 1893.

(b)-Rarity: (f)-Community:

(c)-Research Potential: (g)-Association:

(d)-Representative of:

The house is of historic cultural heritage significance because it demonstrates the principal characteristics of a Federation Arts and Crafts residence.

Supported:	Not Supported:	Refer:	Signed:		01/11/2010

Name:	Highfield

Type: Residential, Habitation Feature Type: House; Garden

Use: Residential, Habitation Archit. Style: Federation Arts and Crafts

Walls: Brick Roof: Tile

Floors: 2 Integrity: Intact

Attic: Basement: Nominated By:

Visual Relationships Located on a rise above Sandy Bay Rd with views to the River Derwent. The house is screened to some extent from the road by hedges, gardens and its elevated position. The house is part of a row of substantial early twentieth century residences and is an integral element in the Sandy Bay Rd streetscape.

Historical Relationship:

The house was built in the first decades of the twentieth century when Lower Sandy Bay was becoming an increasingly popular residential suburb for successful Hobart businessmen. Its popularity was reinforced by the introduction of trop continue in 1902.

introduction of tram services in 1893.

Description: A fine two storey brick residence with roughcast upper level and a corrugated iron hip roof with a prominent gable projecting to the street. The gable has an infilled upper section, brackets, timber elements in the upper floor and

triple casement windows with toplights. The residence also features an eyelid dormer in the roof and a small roofed balcony. There is a bay in the ground floor. The battered chimneys are roughcast and feature painted rendered

diamond motifs. The house is set in an established garden.





# STATEMENTS OF SIGNIFICANCE

(a)-Historical:	(e)-Creative / Technical:
-----------------	---------------------------

Highfield is of historic cultural heritage significance because it demonstrates the evolution of Lower Sandy Bay as a popular residential suburb for successful Hobart businessmen, particularly after the introduction of a tram service in 1893.

(b)-Rarity: (f)-Community:

(c)-Research Potential: (g)-Association:

(d)-Representative of:

Highfield is of historic cultural heritage significance because it demonstrates the principal characteristics of a Federation Arts and Crafts residence in an established garden.

Supported:	Not Support	ed:	Refer:	Signed:		01/11/2010

Name:	House
maille.	110000

Residential, Habitation House; Hedge Type: Feature Type:

Inter War Arts and Crafts Use: Residential, Habitation Archit. Style:

Walls: Brick Tile Roof:

Floors: Integrity: Intact

Attic: Basement: Nominated By:

Set back from and elevated above Sandy Bay Rd with views to the River Derwent. The house has a low hawthorn Visual hedge in front and is an integral element in the Sandy Bay Rd streetscape. Relationships

Historical Relationship: The house was built in the first decades of the twentieth century when Lower Sandy Bay was becoming an increasingly popular residential suburb.

A well proportioned modest arts and crafts cottage with a tiled hip roof featuring a gabled wing projecting to the Description: street. The is timber infill in the gable and a three faceted bay below with diamond shaped timber glazing bars in the

upper half of the windows. The street facade also features a large arched window to the living area while there is a porthole window in the side elevation. There is a porch to the side and narrow brick buttresses at the corners of the

(g)-Association:

residence.





# STATEMENTS OF SIGNIFICANCE

(a)-Historical: (e)-Creative / Technical:

The house is of historic cultural heritage significance because it demonstrates the evolution of Lower Sandy Bay as a popular residential suburb, particularly after the introduction of a tram service in 1893.

(f)-Community: (b)-Rarity:

(c)-Research Potential: (d)-Representative of:

The house is of historic cultural heritage significance because it demonstrates the principal characteristics of a modest Inter War

Arts and Crafts residence.

Supported:	Not Supported:	Refer:	Signed:	01/11/2010	

Name: Telstra Exchange

535 Sandy Bay Rd Sandy Bay Hobart

Type: Communications, Telephone/telegraph Feature Type: Telephone exchange

Use: Communications, Telephone/telegraph Archit. Style: Inter War Georgian Revival

Walls: Rendered Brick Roof: Tile

Floors: 1 Integrity: Largely intact

Attic: Basement: Nominated By:

Visual Relationships A utilitarian building with a strong presence on the street emphasised by its frontage on the street edge and relationship with the two storey building adjacent and the former Beach Tavern opposite. The building is an important part of the Sandy Bay Rd streetscape south of Lipscombe Ave. Later additions to the exchange are set

back from the street.

Historical Relationship:

A telephone exchange erected in the interwar period to service the growing suburb of Lower Sandy Bay. The site was formerly the site of the Lipscombe tea gardens, a well known landmark in Lower Sandy Bay for many years.

Description: A small rendered brick telephone exchange, square in plan, with a tiled hip roof and a hipped wing to the south.

There are three large openings in the main wing, covered with wire mesh and separated by rendered pilasters which give the structure a grander aspect. The later additions to the exchange are set back from the street and are

of little heritage interest.



#### STATEMENTS OF SIGNIFICANCE

(a)-Historical:

The telephone exchange is of historic cultural heritage significance because it demonstrates the evolution of telecommunications services in Hobart and reflects the rapid growth of Lower Sandy Bay as a residential area.

(b)-Rarity:

(c)-Research Potential:

The telephone exchange is of historic cultural heritage significance because it has the potential to yield information on the technology of telecommunication in the interwar period.

(d)-Representative of:

The telephone exchange is of historic cultural heritage significance because it demonstrates the principal characteristics of a services structure in the Inter War Georgian Revival style. It is also representative of interwar communications structures in general.

Status:

# (e)-Creative / Technical:

The telephone exchange is of historic cultural heritage significance because it demonstrates the evolution of communications technology since the 1930s.

(f)-Community:

(g)-Association:

The telephone exchange is of historic cultural heritage significance because it has a special association with the history of the Post Master General's Department and later Telecom and Telstra.

Supported:	Not Supported:	Refer:	Signed:		01/11/2010

Data Co	llectio	on Sheet						T29
Name:	Woodbu	ıry						
	10	Fisher Ave	)			Sandy Bay	/	Hobart
Type:	Residen	tial, Habitation			Featu	re Type:	House; Garden	
Use:	Residen	tial, Habitation			Arch	it. Style:	Federation Queen	Anne
Walls:	Brick					Roof:	Tile	
Floors:	1				I	ntegrity:	Intact	
Attic:		Basement:	$\square$ N	lominated	By:			
Visual Relationships		ed in a park-like driveway. It ha				large block,	the house is set on a	rise and is accessed by a
Historical Relationship:	decad		eth centur	y as Lowe	r Sandy	Bay gained	popularity as a reside	ouse was built in the first ential suburb for successful
Description:	elevat staine	ions. The gable d glass in topliç	es have roghts. The o	ughcasting chimneys h	and tim	nber screens ighcast elem	s. Windows are casem	es projecting to the various nent and grouped in fours with cated in a very large and to the road.
STATEMENT	TS OF SI	GNIFICANC	E					
(a)-Historical:						(e)-Creati	ve / Technical:	
Woodbury is o demonstrates residential sub introduction of	the evolutourb for su	tion of Lower S accessful Hoba	andy Bay	as a popul	ar			
(b)-Rarity:						(f)-Comm	nunity:	
(c)-Research P	otential:					(g)-Assoc	ciation:	
							ation with the Davies t	heritage significance because of family and the prominent lawyer,
(d)-Representa	ative of:							
Woodbury is o	f historia	cultural baritaa	a cianifica	nce hecou	ερ it			

# (0

Woodbury is of historic cultural heritage significance because it demonstrates the principal characteristics of a substantial Federation Arts and Crafts residence located in a fine established garden.

Supported:	Not Supported:	Refer:	Signed:		 01/11/2010	

Name:	Fahan		
	Fisher Ave	Sandy Bay	Hobart
Type:	Primary Industry, Agriculture	Feature Type:	House; Dairy; School; Mature trees; Hedge
Use:	School	Archit. Style:	Inter War Stripped Classical
Walls:	Brick	Roof:	Corrugated iron
Floors:	3	Integrity:	Altered sympathetically
Attic:	□ Basement: □	Nominated By:	
Visual Relationships		•	des buildings, sports grounds, trees, gardens ar of the property and has vistas over the sports gr

ound and down to the Derwent River. A driveway through mature exotic trees creates an impressive entrance to the school. The adjacent Federation residence, Nateby, now used as a boarding house, provides a striking counterpoint to the postwar school building. Other structures are less dominant in the school setting. The school's setting is being affected by the erection of numerous units and town houses on its southern boundary.

Historical Relationship: Prior to becoming a prominent Hobart girls' school the property was a 30 acre dairy farm called Nateby which was owned by the Travers family. The modest cottage is probably the Nateby farmhouse prior to the erection of the brick house in the early twentieth century. The weatherboard farm buildings date to the ownership of the property as a dairy by the Travers family. The brick Federation house was originally built as a farmhouse for Nateby, then was acquired by Miss Isobel Travers and Audrey Morphett in 1938 for use as a boarding house for their Fahan school. Extensions were made to the rear of the building and the house has continued to be used as a boarding house since. The vertical board cottage at the rear, Hedgeland, was built as a residence for boarders in 1939 and was later occupied by Misses Morphett and Travers after their retirement. The main school building was opened in 1948 after being designed by the well known firm of Walker and Hutchinson, and built by Mr Hurburgh. It was built to replace the previous school property at Lauramont in Upper Sandy Bay. The school had been founded in 1935 By Misses Isobel Travers and Audrey Morohett as an independent non-denominational girls school. The school was sold to the Presbyterian Church in the early 1960s. It continues to be one of the major girls schools in Hobart.

Description:

The site contains numerous structures of which the following are significant elements: \*A three storey brick school with a corrugated hip roof. The building has a symmetrical palladian façade with four bays in the central wing and a prominent entrance porch to one side with rendered square columns and detailing and stained glass toplights to the entrance. Fenestration is in groups of three with concrete lintels. There have been substantial additions to the rear of the main school building. \*A fine 1.5 storey Queen Anne house with a corrugated iron hipped roof featuring three large gables to the main elevation. The flanking gables have projecting vents, timber brackets and pressed metal and timber infill while the central gable has a door to an attic room with a balcony featuring timber balustrades and frieze. There is a partially enclosed verandah with bay windows downstairs on three sides. The entrance features stained glass in the door, top and side lights. The tall chimneys are partially roughcast and are surmounted by terracotta pots. \*A modest late Victorian weatherboard cottage with a corrugated iron hip roof and external brick chimneys. There are verandahs to the front and rear - the front verandah having been partially infilled. An unsympathetic large window has been cut into the northern façade of the building. \*To the north of the school are two weatherboard buildings with corrugated iron gabled roofs. The larger of the buildings was a state of the art dairy, later converted to use as a gymnasium by the school. It has a loft entrance and timber doors. The smaller structure was an earlier four stall dairy used before the being replaced by the larger structure. \*The school is situated in extensive grounds with gardens, mature trees and sports grounds. There is a hawthorn hedge along the northern bank above the sports ground.



STATEMENTS OF SIGNIFICANCE

(a)-Historical:

(e)-Creative / Technical:

Fahan is of historic cultural heritage significance because it demonstrates the elements and structures associated with an

Supported:	Not Supported:	I KE	efer:	Signed:	 	01/11/2010	

early twentieth century dairy farm. It has major significance in the
history of the development of education for girls in Hobart with all
the structures in the property being either converted for
educational use or purpose built.

(b)-Rarity:

(c)-Research Potential:

### (d)-Representative of:

Fahan is of historic cultural heritage significance because it demonstrates the principal characteristics of a successful turn of the century dairy farm as well as of a major twentieth century girls' educational institution. The layout of the buildings and grounds and the recycling of numerous buildings demonstrate the philosophy of the school and in particular its founders.

Status:

# (f)-Community:

Fahan is of historic cultural heritage significance because it has special meanings and associations for several generations of Hobart women who have been educated there. In particular the Federation farmhouse, Nateby, has special meaning for the generations of boarders who resided there during their school years.

# (g)-Association:

Fahan has a special association with the Travers family and in particular with Isobel Travers and Audrey Morphett, the founders of the school.

Supported:	Not Supported:	Refer:	Signed:	/ /	01/11/2010
• •	• •		•	/	

Data Co	llection Sheet		T31
Name:	Cottage (formerly Sayers orcha	ard)	
	22 Queen St	Sandy Bay	Hobart
Type:	Primary Industry, Agriculture	Feature Type:	House
Use:	Residential, Habitation	Archit. Style:	Victorian domestic
Walls:	Artificial brick boarding	Roof:	Slate
Floors:	1.5	Integrity:	Intact
Attic:	Basement:	Nominated By:	
Visual Relationships	predates the late nineteenth		Bay Rivulet rather than the street and clearly the area. It is located on a large block which gives it ding neighbourhood.
Historical Relationship:	Nursery between Sandy Bay on the property. It was surrou	Rd and Marieville Beach by 1852.	orne who had established the Pineapple Place By 1891 the fruit grower William Sayers was living ards for much of the nineteenth century, before the late Victorian period.
Description:	•		on to one side, an enclosed verandah to the Sandy ent to the verandah. There are upstairs attic

roof in poor condition and has been clad with artificial brick boarding.



# STATEMENTS OF SIGNIFICANCE

(a)-Historical:	(e)-Creative / Technical:

The building has historic heritage significance as it illustrates the historical and sequential settlement of Sandy Bay as it developed from a market gardening district supplying Hobart's fresh food to a popular residential suburb.

(f)-Community: (b)-Rarity:

The house is of historic heritage significance as a rare example of a modest timber cottage able to demonstrate a building type that was once widespread and numerous. Its largely intact condition enhances this significance.

(g)-Association: (c)-Research Potential:

(d)-Representative of:

The cottage is of historic cultural heritage significance because it demonstrates the principal characteristics of a modest Victorian farmhouse.

Status:

Supported:	Not Supported:	Refer:	Signed:	 01/11/2010

windows, sandstock brick chimneys and early twelve paned double hung sash windows. The cottage has a slate

Data Co	llectio	n Sheet				T32
Name:	The Arch	es				
	31	Fisher Ave	:	Sandy Bay		Hobart
Type:	Residenti	ial, Habitation	Feature	Type:	House; Garden	
Use:	Residenti	ial, Habitation	Archit.	Style:	Federation Queen Ann	e
Walls:	Brick			Roof:	Corrugated iron	
Floors:	2		Inte	egrity:	Intact	
Attic:		Basement:	Nominated By:			
Visual Relationships		d in a large allotmen d in an established g		se is visible	from an adjacent pedest	rian lane. It is set back from
Historical Relationship:	increas		ntial suburb for successf		when Lower Sandy Bay sinessmen. Its popularity	
Description:	to the s	street façade topped s. There are pointed a	by a gable with timber in	nfill and a ga	on gable roof and finials. able ventilator. Windows he house is set in extens	
				The state of the s		
STATEMENT	IS OF SIG	GNIFICANCE				
a)-Historical:				(e)-Creative	e / Technical:	
demonstrates t	the evoluti	cultural heritage sigr on of Lower Sandy E ccessful Hobart busi				

The Arches is of historic cultural heritage significance because it demonstrates the evolution of Lower Sandy Bay as a popular residential suburb for successful Hobart businessmen, particularly after the introduction of a tram service in 1893.	
(b)-Rarity:	(f)-Community:
(c)-Research Potential:	(g)-Association:
(d)-Representative of:	
The Arches is of historic cultural heritage significance because it demonstrates the principal characteristics of a Federation Arts and Crafts residence.	

Supported:	Not Supported:	Refer:	Signed:	 /	01/11/2010

Data Co	llection	Sheet		T	33
Name:	House				
	5	Chessington Ave	Sandy	Bay Hobart	
Type:	Residential,	House	Feature Type:	House; Hedge; Garden	
Use:	Residential,	House	Archit. Style:	Federation Queen Anne	
Walls:	Brick		Roof:	Corrugated iron	
Floors:	1		Integrity:	Intact	
Attic:		Basement: Nominated	Ву:		
Visual Relationships	Rd. The h			nd overlooks the Derwent River and Lower Sandy B n and a large cypress hedge. The hedge is an impo	
Historical Relationship:	increasing			entury when Lower Sandy Bay was becoming an art businessmen. Its popularity was reinforced by th	е
Description:  STATEMENT	eastern e a bay win house wit sections. rear. The	levation, a gable to Chessington dow to Chessington Street with ghat imber frieze and a gabled power windows are double hung with a street boundary of the property is	Street and a turn gable brackets all orch over the ma arched heads and	roof. The house has a pair of gables projecting to the ret surmounted by a flagpole at the front corner. The nd a bullnosed verandah around the front and side in entrance. The chimneys are tall with roughcast dithere are several French doors to a courtyard at try large maintained cypress hedge.	ere is of the
(a)-Historical:			(e)-Cro	eative / Technical:	
demonstrates t residential sub	the evolution urb for succe	tural heritage significance becaus of Lower Sandy Bay as a popula essful Hobart businessmen, partic am service in 1893.	ar		
(b)-Rarity:			(f)-Con	mmunity:	
(c)-Research P	otential:		(g)-As	sociation:	
(d)-Representa	tive of:				
demonstrates t	the principal e. The signifi	tural heritage significance becaus characteristics of a Federation Q cant elements of the property ind ntage.	lueen		

Supported:	Not Supported:	Refer:	Signed:		 01/11/2010

Data Co	llecti	on Sheet				
Name:	House					
	31	Red Chap	el Ave			
Type:	Resider	ntial, Habitation				
Use:	Residential, Habitation					
Walls:	Weathe	erboard				
Floors:	1					
Attic:		Basement:		Nor		
Visual	Located on a corner in upper Rec					

Sandy Bay House Feature Type:

Hobart

Archit. Style: Federation

> Corrugated iron Roof:

Integrity: Largely Intact

minated By:

d Chapel Ave, the house is only slightly set back from the street and is a strong Relationships element in the local streetscape.

Historical Relationship: The house was built in the early twentieth century when Lower Sandy Bay was becoming an increasingly popular residential suburb for successful Hobart businessmen. Its popularity was reinforced by the introduction of tram

services in 1893.

A fine single storey weatherboard cottage with a corrugated iron hip roof with a gable projecting to Red Chapel Ave. Description:

There are roof ventilators, a timber screen in the gable with a square bay below, a return verandah with timber posts, frieze and brackets, tripled sash windows in the bay and doubled windows to the verandah. The house has

(e)-Creative / Technical:

(g)-Association:

been extended at the rear and is situated in an established garden.





01/11/2010

# STATEMENTS OF SIGNIFICANCE

(a)-Historical:		

The house is of historic cultural heritage significance because it demonstrates the evolution of Lower Sandy Bay as a popular residential suburb, particularly after the introduction of a tram service in 1893. In particular it demonstrates the creep of suburbanisation up Red Chapel Ave.

(f)-Community: (b)-Rarity:

Refer:

# (d)-Representative of:

(c)-Research Potential:

The house is of historic cultural heritage significance because it demonstrates the principal characteristics of a Federation residence.

Not Supported:

Status:

Supported:

Signed:

Data Co	llection	n Sheet					T35
Name:	House						
	33	Red Chapel Ave		Sandy	Bay		Hobart
Type:	Residentia	al, Habitation		Feature Type:	:	House; Hedge	
Use:	Residentia	al, Habitation		Archit. Style:	:	Federation Bungalow	
Walls:	Brick			Roof:	:	Tile	
Floors:	1			Integrity:	:	Intact	
Attic:		Basement:	Nominated	Ву:			
Visual Relationships	streetsc		early twentieth	century suburl		Red Knights Ave, the ho ling. The setting is enha	
Historical Relationship:	resident					andy Bay was becoming rity was reinforced by the	g an increasingly popular he introduction of tram
STATEMENT	two vera		paired round	columns on ma	asonry p	piers, oriel windows, tile	gable brackets. There are ad awnings, roughcast
(a)-Historical:				(e)-C	reative /	/ Technical:	
The house is o demonstrates residential sub	the evolution urb, particu 3. In particu	ultural heritage signi on of Lower Sandy B ularly after the introd ular it demonstrates t Chapel Ave.	ay as a popula uction of a trar	se it			
(b)-Rarity:				(f)-Co	ommuni	ty:	
(c)-Research P	otential:			(g)-A	ssociati	on:	
(d)-Representa	tive of:						
demonstrates to Bungalow. The	the principa significant	ultural heritage signiful all characteristics of a telements of the proel along the street bo	a Federation perty include t				

Supported:	Not Supported:	Refer:	Signed:		01/11/2010

Data Co	llection	ı Sheet			T36		
Name:	House						
	39	Red Chapel Ave	Sandy Bay	,	Hobart		
Type:	Residentia	ll, Habitation	Feature Type:	House; Garden			
Use:	Residentia	II, Habitation	Archit. Style:	Federation Italianate			
Walls:	Weatherbo	oard	Roof:	Tile			
Floors:	1		Integrity:	Intact			
Attic:		Basement:	Nominated By:				
Visual Relationships							
Historical Relationship:	The house was built in the early twentieth century when Lower Sandy Bay was becoming an increasingly popular						
Description:							



(e)-Creative / Technical:

## STATEMENTS OF SIGNIFICANCE

The house is of historic cultural heritage significance because it

The house is of historic cultural heritage significance because it demonstrates the principal characteristics of a Federation

(a)-Historical:

Italianate house.

demonstrates the evolution of Lower Sandy Bay as a popular residential suburb, particularly after the introduction of a tram service in 1893. In particular it demonstrates the creep of suburbanisation up Red Chapel Ave.	
(b)-Rarity:	(f)-Community:
(c)-Research Potential:	(g)-Association:
(d) Representative of	

Supported:	Not Supported:	Refer:	Signed:		01/11/2010

Data Co	llection	Sheet			T37
Name:	House				
	8	Red Chapel Ave	Sandy Ba	у	Hobart
Type:	Residential,	Habitation	Feature Type:	House	
Use:	Residential,	Habitation	Archit. Style:	Federation Bungalow	
Walls:	Brick		Roof:	Tile	
Floors:	1.5		Integrity:	Intact	
Attic:		Basement:	Nominated By:		
Visual Relationships	Located o	n a corner in Red C	hapel Ave the house with its ele	evated form has a strong s	treet presence.
Historical Relationship:			rly twentieth century when Lowe troduction of tram services in 18		ng an increasingly popular
Description:	verandahs ridge orna	s, an oriel window w nments. The upper p	alf storeys with a tiled roof featurith timber brackets, a balcony sparts of the walls are roughcast the major corner of the house.	et inside the top of one of	the gables and terracotta
STATEMENT	S OF SIGN	IFICANCE			
(a)-Historical:			(e)-Creat	ive / Technical:	
demonstrates t residential subt	he evolution urb, particula . In particula	ural heritage signific of Lower Sandy Bay Irly after the introduc r it demonstrates th apel Ave.	y as a popular ction of a tram		

suburbanisation up Red Chapel Ave.	
(b)-Rarity:	(f)-Community
(c)-Research Potential:	(g)-Association

(d)-Representative of:

The house is of historic cultural heritage significance because it demonstrates the principal characteristics of a Federation Bungalow.

Status:

(g)-Association:

Supported:	Not Supported:	Refe	er:	Signed:		01/11/2010	٥

Data Co	llection	Sheet			Т38
Name:	House				
	2	Willowdene Ave	Sand	у Вау	Hobart
Type:	Residential	, Habitation	Feature Type	»:	House
Use:	Residential	, Habitation	Archit. Style	»:	Federation Queen Anne
Walls:	Rendered E	Brick	Roof	÷:	Tile
Floors:	1		Integrity	<b>'</b> :	Intact
Attic:		Basement:	Nominated By:		
Visual Relationships					a rural character unusual in Sandy Bay and s extensive views over the Derwent River.
Historical Relationship:			arly twentieth century when I ntroduction of tram services		andy Bay was becoming an increasingly popular
Description:  STATEMENT	timber orn leading to timber po window s	namentation and is a front door with sets and has a timb urmounted by two	topped with a terracotta orn stained glass in the door and	ament. the top	able projecting to the east. The gable features There is a front verandah with concrete stairs and side lights. The verandah is supported by ing is roughcast and there is a triple casement
(a)-Historical:			` '	Creative	/ Technical:
demonstrates t	the evolution urb, particula	tural heritage signi of Lower Sandy B arly after the introd	ay as a popular		
(b)-Rarity:			(f)-C	ommun	ity:
(c)-Research P	otential:		(g)-A	Associat	ion:
(d)-Representa	tive of:				
		tural heritage signit characteristics of a	ficance because it a Federation Queen		

Supported:	Not Supported:	Refer:	Signed:	01/11/2010

Name:	Weston
-------	--------

507 Sandy Bay Rd

Sandy Bay

Hobart

Type:

Residential, Habitation

Feature Type:

House; Garden

Use:

Floors:

Attic:

Residential, Habitation

Archit. Style:

Victorian Italianate

Walls:

Rendered brick

Roof:

ricionan italianak

☐ Basement:

Integrity:

Intact

Tile

Visual Relationships A prominent house set back from Sandy Bay Rd in an established garden and divorced from its earlier setting by

infill subdivision.

Historical Relationship:


Designed by Henry Hunter and built by William Cheverton for Frederick Salier in 1885. The house was formerly sited on land extending to Sandy Bay Rd and included substantial gardens and a circular drive. The curtilage of the

property has been substantially reduced through subdivision.

Nominated By:

Description:

A fine two storey rendered residence with a tiled gable roof, with gables projecting to the eastern and southern elevations. The gables feature rendered decorative motifs and a row of brackets which continue as eave brackets. There are ground floor square bays in the gables with French doors giving to a balcony over the eastern bay. There is a prominent two level return verandah with a tiled roof, timber posts, cast iron railing on the upper level and frieze and brackets to the lower. The chimneys are rendered and decorated with dentils and terracotta pots. There are round headed windows in the gables and an arched toplight to the six paneled front door. There is also a two storey Edwardian conservatory on the northern elevation. The house includes remnants of what must have once been a superb garden.



#### STATEMENTS OF SIGNIFICANCE

(a)-Historical:

Weston is of historic cultural heritage significance because it demonstrates the beginnings of Lower Sandy Bay as a popular residential suburb for successful Hobart businessmen.

(b)-Rarity:

(f)-Community:

(e)-Creative / Technical:

(g)-Association:

Weston is of historic cultural heritage significance because it has special associations with Tasmania's best known late Colonial architect, Henry Hunter, and with a number of prominent Hobart families resident there, including the Salier and Chesterman families.

(c)-Research Potential:

(d)-Representative of:

Weston is of historic cultural heritage significance because it is an outstanding example of a substantial Victorian Italianate residence with established garden. The significance its enhanced by the quality of the house and its detailing.

Supported:	Not Supported:	Refer:	Signed:		01/11/2010

ottage

12 Balmoral St Sandy Bay Hobart

Primary Industry, Agriculture Feature Type: House Type:

Residential, Habitation Victorian Domestic Use: Archit. Style:

Walls: Weatherboard Corrugated iron Roof:

Floors: Integrity: Largely Intact

Attic: Basement: Nominated By:

Tucked away behind late nineteenth century houses the cottage has no street presence and addresses the Sandy Visual

Bay Rivulet. Relationships

The cottage was probably built in the late Victorian period prior to the erection of spec housing in Balmoral St in the Historical

1890s. It appears to have been a farm cottage. Relationship:

A small double fronted single storey weatherboard cottage on a stone base and with a corrugated iron hipped roof Description:

and several mid to late twentieth century skillion additions at the rear. The original cottage was very small, just two rooms. It has had a verandah added to the front and has been partially reclad with asbestos cement sheeting at the

side.



#### STATEMENTS OF SIGNIFICANCE

(8	a)-Historical:	(e)-Creative / Technical:

The cottage is of historic heritage significance as an illustration of the historical and sequential settlement of land in Sandy Bay from a rural industrial base to a residential suburban base in the late nineteenth century.

(f)-Community: (b)-Rarity:

(g)-Association: (c)-Research Potential:

#### (d)-Representative of:

The cottage is of historic heritage significance because of its ability to demonstrate the principal characteristics of a late Victorian domestic building.

Supported:	Not Supported:	Refer:	Signed:		01/11/2010

Name:	House

4 Maning Ave Sandy Bay Hobart

Type: Residential, Habitation Feature Type: House

Use: Residential, Habitation Archit. Style: Federation Bungalow

Walls: Rendered Brick Roof: Tile

Floors: 1 Integrity: Extended sympathetically

Attic: Basement: Nominated By:

Visual A prominent house on Maning Ave with a strong presence to the street although the presence diminished by a brick and timber fence. The house previously addressed Sandy Bay Rd - this has been severed by late twentieth century

subdivision

Historical The house was built in the first quarter of the twentieth century and reflects the growth of lower Sandy Bay as a

Relationship: popular residential suburb for successful Hobart businessmen.

Description: A rambling large one and a half storey rendered brick bungalow with a tiled hip roof with several gables projecting to various elevations. The gables have timber infill, brackets, gable ventilators and windows to upper level rooms. There is return verandah supported by squared stone posts and with a timber balustrade. A gabled porch with paired timber posts leads to the front door which features stained glass panels, sidelights and toplights. Chimneys are roughcast and there is a gabled dormer in the major roof mass. The house has seen substantial additions at the

rear.





#### STATEMENTS OF SIGNIFICANCE

(a)-Historical: (e)-Creative / Technical:

The house is of historic cultural heritage significance because it demonstrates the evolution of Lower Sandy Bay as a popular residential suburb for successful Hobart businessmen, particularly after the introduction the tram service in 1893.

(b)-Rarity: (f)-Community:

(c)-Research Potential: (g)-Association:

(d)-Representative of:

The house is of historic cultural heritage significance because it demonstrates the principal characteristics of a Federation Bungalow.

Supported:	Not Supported:	Refer:	Signed:		

Name:	House
Name:	nouse

20 Maning Ave Sandy Bay Hobart

Type: Residential, Habitation Feature Type: House; Garden

Use: Residential, Habitation Archit. Style: Federation Queen Anne

Walls: Brick Roof: Tile

Floors: 1 Integrity: Intact

Attic: Basement: Nominated By:

Visual Set back from the street and in established gardens, the residence is situated on a rise above the street.

Relationships

Historical The house was built in the first quarter of the twentieth century and reflects the growth of lower Sandy Bay as a Relationship: popular residential suburb for successful Hobart businessmen.

Relationship: Popular residential suburb for successful riobart businessmen

Description: A substantial single storey brick residence on a stone base with a hipped corrugated iron roof and three flying gables to the eastern elevation. The gables feature roughcast and timber infill and the major gable is surmounted by a finial. There is a small verandah porch to the front door with a corrugated iron roof and timber posts and frieze. The house is dominated by a tall square tower with a hipped tin roof and windows at the upper level. There is also a

dormer and an oriel window. It is located in an established garden which includes mature trees.





## STATEMENTS OF SIGNIFICANCE

(a)-Historical: (e)-Creative / Technical:

The house is of historic cultural heritage significance because it demonstrates the evolution of Lower Sandy Bay as a popular residential suburb for successful Hobart businessmen, particularly after the introduction of the tram service in 1893.

(b)-Rarity: (f)-Community:

(c)-Research Potential: (g)-Association:

(d)-Representative of:

The house is of historic cultural heritage significance because it demonstrates the principal characteristics of a Federation Queen Anne residence.

Supported:	Not Supported:	Refer:	Signed:	01/11/2010	

Name:	House
-------	-------

6 Balfour Court Sandy Bay Hobart

Type: Primary Industry, agriculture Feature Type: House; Garden

Use: Residential, Habitation Archit. Style: Federation Italianate

Walls: Weatherboard Roof: Corrugated iron

Floors: 1 Integrity: Intact

Attic: Basement: Nominated By:

Visual An older house located in a post war suburban development on a large piece of land with house set on a rise well back from the road.

Relationships Baok from the road

Historical The cottage dates from the rural period of the district and is likely to have been an early twentieth century farmhouse.

Relationship: farmhouse

Description: A well detailed early twentieth century weatherboard cottage of one storey and with a corrugated iron hipped roof

with a gable projecting to the street. There is a roofed, three faceted bay in the gable with timber pilasters separating the facets, and a bullnosed verandah with timber posts and frieze. There are additions at the side and

rear. The cottage is set on a large block.





#### STATEMENTS OF SIGNIFICANCE

(a)-Historical:	(e)-Creative	/ Technical:
-----------------	--------------	--------------

The house is of historic cultural heritage significance because it is one of the earliest houses in the immediate area and reflects its former rural character.

(b)-Rarity: (f)-Community:

(c)-Research Potential: (g)-Association:

#### (d)-Representative of:

The house is of historic cultural heritage significance because it demonstrates the principal characteristics of a Federation Italianate cottage in a large block. Its significance is reinforced by its location in a postwar suburban development.

Supported:	Not Supported:	Refer:	Signed:	/	/	01/11/2010

ook
נ

441 Sandy Bay Rd Sandy Bay Hobart

Type: Residential, Habitation Feature Type: House; Wall; Hedge; Garden

Use: Residential, Habitation Archit. Style: Federation Arts and Crafts

Walls: Rendered brick Roof: Slate

Floors: 2 Integrity: Intact

Attic: Basement: Nominated By:

Visual Located in a prominent elevated position off Sandy Bay Rd with sweeping views to the River Derwent and the Relationships casino. The house has a hawthorn hedge on the Ethelmont Rd frontage.

Historical Relationship:

Built in the first quarter of the twentieth century, the house reflects the growing suburbanisation of Sandy Bay and the construction of substantial houses along Sandy Bay Road. It is built on land once part of the Ethelmont property and near the former White Conduit (later York) Inn.

Description: A fine two storey brick house, rendered with roughcast and with large roof planes of slate. The house has informal roof massing and window arrangement, a tall roughcast chimney with terracotta pots and casement windows with shutters. Rafters are exposed in the eaves. There is a substantial nineteenth century sandstock brick fence to the front and side and a hawthorn hedge along the Ethelmont Rd boundary. The property includes a fine period garden with stone paving.



#### STATEMENTS OF SIGNIFICANCE

(a)-Historical: (e)-Creative / Technical:

The Nook is of historic cultural heritage significance because it demonstrates the evolution of Sandy Bay as a popular residential suburb for successful Hobart businessmen, particularly following the introduction of tram services in 1893. The hawthorn hedge and sandstock wall have significance as they demonstrate early settlement and land use patterns as well as landscaping and building techniques.

(b)-Rarity: (f)-Community:

The Nook is of historic cultural heritage significance because it includes rare remnants of early to mid nineteenth century brick walls and a rare remnant of an early hawthorn hedge.

(c)-Research Potential: (g)-Association:

The Nook is of historic cultural heritage significance because it has the potential to yield information about early wall building technologies. There may also be archaeological remains of early to mid nineteenth century structures on the site.

(d)-Representative of:

The Nook is of historic cultural heritage significance because it demonstrates the principal characteristics of a Federation Arts and Crafts residence in an established garden.

Supported: Not Supported: Refer: Signed: 01/1	11/2010

Name:	Waimea	House
Name:	vvaimea	nouse

44 Waimea Ave Sandy Bay Hobart

Type: Residential, Habitation Feature Type: House; Garden

Use: Residential, Habitation Archit. Style: Federation Arts and Crafts

Walls: Rendered brick Roof: Slate

Floors: 2 Integrity: Intact

Attic: Basement: Nominated By:

Visual Relationships Located on a rise off Waimea Avenue, the house is in extensive gardens and has sweeping views of the city and River Derwent. It is visible from Sandy Bay Rd and the Derwent River, although its original unimpeded address to Sandy Bay Rd has long been severed by subdivision.

Historical Relationship:

Built in 1908 by Charles Webster of the prominent firm, A.G Webster & Sons, after the design of a leading Sydney architect, the house was offered for sale to the State government in 1924 as a residence for the Governor. At that time it already had connections to power, sewerage and gas. The house was originally on a very large allotment and dominated the landscape. This domination has been largely curtailed by incremental subdivision throughout the twentieth century.

Description:

A very large two storey arts and crafts residence of brick rendered in roughcast and with a complex gabled slate roof. The house is picturesque in form with informal massing of roofs and windows. It includes oriel windows, a sunroom with extensive areas of leadlight windows, two gabled parapets, a first floor bay with slate roofed awning and a large balcony within the largest front facing gable. Gables have timber decoration and ventilators. There is a porte cochere at the main entrance. The property also includes a large established garden which includes a stone fountain, a stone sundial, expanses of lawn, mature trees and shrubs and a modern swimming pool.





#### STATEMENTS OF SIGNIFICANCE

(a)-Historical: (e)-Creative / Technical:

Waimea House is of historic cultural heritage significance because it demonstrates the evolution of Lower Sandy Bay as a popular residential suburb for successful Hobart businessmen, particularly after the introduction of a tram service in 1893. It was the major house in the Waimea Ave area for forty years.

(b)-Rarity: (f)-Community:

(c)-Research Potential: (g)-Association:

Waimea House is of historic cultural heritage significance for its association with C.E. Webster of A.G. Webster & Sons.

(d)-Representative of:

Waimea House is of historic cultural heritage significance because it demonstrates the principal characteristics of a substantial Federation Arts and Crafts residence in an extensive and formal garden setting.

Supported:	Not Supported:	Refer:	Signed:	/	/	01/11/2010

Name:	Lonsdale
Name:	Lonsdale

399 Sandy Bay Rd Sandy Bay Hobart

Type: Residential, Habitation Feature Type: House

Use: Residential, Habitation Archit. Style: Victorian Italianate

Walls: Brick Roof: Slate

Floors: 2 Integrity: Intact

Attic: Basement: Nominated By:

Visual Located on the corner of Lambert Ave and Sandy Bay Rd the house is in a prominent corner site and has views to Relationships the casino and the River Derwent. It forms a fine gateway to Lambert Ave, an important heritage precinct in Sandy

Bay

Historical Built in the late nineteenth century, Lonsdale reflects the growing popularity of Sandy Bay as a residential suburb

Relationship: for successful Hobart businessmen.

Description: A very fine and substantial two storey brick house with a gabled slate roof. The house has numerous rooflines with the major gable fronting sandy Bay Rd. The gables feature barge boards, decorative timber screens, finials, and

paired double hung sash windows. There is a ground floor bay, topped by a widow's walk, in the street facing gable, and an enclosed sunroom addition on the upper floor. The front door has been altered with a porch having been

enclosed in glass.



# STATEMENTS OF SIGNIFICANCE

(a)-Historical:	(e)-Creative / Technical
-----------------	--------------------------

Lonsdale is of historic cultural heritage significance because it demonstrates the evolution of Sandy Bay as a popular residential suburb for successful Hobart businessmen, particularly after the introduction of a tram service in 1893

(b)-Rarity: (f)-Community:

(c)-Research Potential: (g)-Association:

(d)-Representative of:

Lonsdale is of historic cultural heritage significance because it demonstrates the principal characteristics of a substantial Victorian Italianate residence.

Supported:		Not Supported:	Refer:	Signed:		01/11/2010
------------	--	----------------	--------	---------	--	------------

Name: Milepost

403 Sandy Bay Rd Sandy Bay Hobart

outside

Type: Transport, Land routes Feature Type: Milepost

Use: Transport, Land routes Archit. Style: Not applicable

Walls: Sandstone Roof:

Floors: n/a Integrity: Intact

Attic: Basement: Nominated By:

Visual Located adjacent to the footpath outside a block of flats on Sandy Bay Road and opposite Wrest Point, the

Relationships milepost has little presence in its current setting.

Historical Probably installed after the completion of the browns River Rd in 1845, the milepost is an example of Nineteenth

Relationship: century road sign technology.

Description: A semi-cylindrical sandstone milepost with the inscription:- "II Miles from Hobart"





## STATEMENTS OF SIGNIFICANCE

(a)-Historical: (e)-Creative / Technical:

The milepost is of historic cultural heritage significance because it demonstrates the evolution of road transport through Sandy Bay and the original importance of Browns River Rd to the local economy.

(b)-Rarity: (f)-Community:

The milepost is of historic cultural heritage significance because it is a rare surviving example of a mid nineteenth century sandstone milepost, particularly in an urban area. Its significance is enhanced by the good condition the milepost is in.

(c)-Research Potential: (g)-Association:

(d)-Representative of:

The milepost is of historic cultural heritage significance because it demonstrates the principal characteristics of a mid nineteenth century sandstone milepost.

Supported:	Not Supported:	Refer:	Signed:	01/11/2010

Name:	House

8 Lambert Ave Sandy Bay Hobart

Type: Residential, Habitation Feature Type: House

Use: Residential, Habitation Archit. Style: Inter War Functionalist

Walls: Brick Roof: Not seen

Floors: 2 Integrity: Intact

Attic: Basement: Nominated By:

Visual Located on a leafy street the house makes an important pair with its identical neighbour at 8a Lambert Ave and forms part of an important heritage streetscape. The setting is adversely affected by a tall paling fence.

Historical Relationship: The house and its neighbour were erected by H.C. Ikin in 1941-2. They are early examples of modernist residential architecture in Hobart. Originally built as two flats 8 Lambert Ave is now a single residential dwelling.

Description: A two storey brick structure built as two flats, but now a single residence. It has a pitched roof concealed behind a parapet, but otherwise conforms to the modernist architectural vocabulary with its asymmetrical massing, simple geometric shapes, semi-circular wing, floor to ceiling corner windows, concrete roofed porch and concrete string course at the top of window height. The house was roughcast rendered in 1999.





#### STATEMENTS OF SIGNIFICANCE

(a)-Historical:

The house is of historic cultural heritage significance because it demonstrates the evolution of Sandy Bay as a popular residential suburb. It is important in the history of domestic architecture in Tasmania being an early and textbook example of a modernist dwelling.

- (b)-Rarity:
- (c)-Research Potential:
- (d)-Representative of:

The house is of historic cultural heritage significance because it demonstrates the principal characteristics of a modernist dwelling.

Status:

### (e)-Creative / Technical:

The house is of historic cultural heritage significance because it demonstrates a high degree of technical and design innovation in Tasmania.

(f)-Community:

(g)-Association:

Supported: Not Supported: Refer:	Signed:	01/11/2010

Name:	House

8a Lambert Ave Sandy Bay Hobart

Type: Residential, Habitation Feature Type: House

Use: Residential, Habitation Archit. Style: Inter War Functionalist

Walls: Brick Roof: Not seen

Floors: 2 Integrity: Intact

Attic: Basement: Nominated By:

Visual Located on a leafy street the house makes an important pair with its identical neighbour at 8 Lambert Ave and forms part of an important heritage streetscape. The setting is adversely affected by a tall paling fence.

Historical Relationship: The house and its neighbour were erected by H.C. Ikin in 1941-2 They are early examples of modernist residential architecture in Hobart. Built as two flats 8a Lambert Ave continues to be configured in that way.

Description: A two storey brick structure built as two flats. It has a pitched roof concealed behind a parapet, but otherwise conforms to modernist architectural vocabulary with its asymmetrical massing, simple geometric shapes, semi-circular wing, floor to ceiling corner windows, concrete roofed porch and concrete string course at the top of window

height.



#### STATEMENTS OF SIGNIFICANCE

### (a)-Historical:

The house is of historic cultural heritage significance because it demonstrates the evolution of Sandy Bay as a popular residential suburb. It is important in the history of domestic architecture in Tasmania being an early and textbook example of a modernist dwelling.

- (b)-Rarity:
- (c)-Research Potential:
- (d)-Representative of:

The house is of historic cultural heritage significance because it demonstrates the principal characteristics of a modernist dwelling.

Status:



### (e)-Creative / Technical:

The house is of historic cultural heritage significance because it demonstrates a high degree of technical and design innovation in Tasmania.

(f)-Community:

(g)-Association:

Supported:	Not Supported:	Refer:	Signed:		01/11/2010
------------	----------------	--------	---------	--	------------

Name:	House

10 Lambert Ave Sandy Bay Hobart

Type: Residential, Habitation Feature Type: House; Garden; Garage

Use: Residential, Habitation Archit. Style: Inter War Old English

Walls: Brick Roof: Tile

Floors: 1 Integrity: Intact

Attic: Basement: Nominated By:

Visual Located on a leafy street, the house is an integral element of an important heritage streetscape. It is set back from the street in an established garden.

Relationships the street in an established garden

Historical Relationship: Built in the interwar period the house reflects the increasing popularity of Lambert Ave as a residential street for successful Hobart business proprietors.

Description: A 1.5 storey brick house with a half hipped tile roof. The roof has long planes and is broken by a large curve roofed

dormer. The house is roughly rectangular in plan with a roughcast upper, a skillion roofed penthouse at the front and leadlight casement windows. It is set in a large established garden which has a driveway along one side

(g)-Association:

leading to a garage.



#### STATEMENTS OF SIGNIFICANCE

(a)-Historical:	(e)-Creative	/ Technical:
-----------------	--------------	--------------

The house is of historic cultural heritage significance because it demonstrates the development of Lambert Ave as a popular residential suburb in the twentieth century for successful Hobart business people.

(b)-Rarity: (f)-Community:

(c)-Research Potential:

#### (d)-Representative of:

The house is of historic cultural heritage significance because it demonstrates the principal characteristics of an Inter War Old English residence and garage in an appropriate garden setting.

Supported:	Not Supported:	Refer:	Signed:		01/11/2010

Name: House

Description:

12 Lambert Ave Sandy Bay Hobart

Type: Residential, Habitation Feature Type: House

Use: Residential, Habitation Archit. Style: Federation Bungalow

Walls: Brick Roof: Corrugated iron

Floors: 1 Integrity: Altered sympathetically

Attic: Basement: Nominated By:

Visual Located opposite Queenborough Oval the house has been divorced from the street by a recently erected rendered masonry fence. It nonetheless is an integral part of an important heritage streetscape.

Historical Relationship: Built in 1911 by S.F. Tinning, the house reflects the increasing popularity of Lambert Ave as a residential street for successful Hobart business proprietors.

A large rambling one and a half storey brick residence with a corrugated iron roof with both hipped and gabled sections. The house has been extended substantially since its construction with dormers introduced and wings added to the rear. The house has roughcast uppers, gable ventilators, arched casement windows with toplights and rendered keystones and a return verandah with timber posts and brackets and bay windows. A high rendered masonry fence has also been recently erected.



## STATEMENTS OF SIGNIFICANCE

(a)-Historical: (e)-Creative / Technical:

The house is of historic cultural heritage significance because it demonstrates the development of Lambert Ave as a popular residential suburb in the twentieth century for successful Hobart business people.

(b)-Rarity: (f)-Community:

(c)-Research Potential:(d)-Representative of:

The house is of historic cultural heritage significance because it demonstrates the principal characteristics of a fine Federation Bungalow.

Status:

\ <b>U</b> /			

(g)-Association:

Supported:		Not Supported:	Refer:	Signed:		01/11/2010
------------	--	----------------	--------	---------	--	------------

20 Lambert Ave Sandy Bay Hobart

Residential, Habitation House Type: Feature Type:

Federation Arts and Crafts Use: Residential, Habitation Archit. Style:

Brick Tile Walls: Roof:

Floors: Integrity: Intact

Attic: Basement: Nominated By:

Visual Relationships Located on an elevated allotment adjacent to a bushland reserve at the top of Lambert Ave, the house dominates the streetscape and has sweeping views of the River Derwent. Set well back from the street, it maintains a fine relationship with its similarly aged neighbour at 18 Lambert Ave and is an integral part of an important heritage

streetscape.

Historical Relationship: Built in the first decades of the twentieth century the house reflects the increasing popularity of Lambert Ave as a residential street for successful Hobart business proprietors.

A very fine large two storey brick residence with a hipped and gabled tile roof. The house has informal roof Description:

massing, gables with timber infill and skirts, terracotta roof ornamentation, informal window arrangements including an off-centre oriel in the main gable, tall roughcast chimneys, casement windows and bays. There is a roughcast portico to the front door which features stained glass and a large arched window in the front pavilion. The property

has recently terraced garden beds down to the street.





#### STATEMENTS OF SIGNIFICANCE

(a)-Historical:	(e)-Creative / Technical:

The house is of historic cultural heritage significance because it demonstrates the development of Lambert Ave as a popular residential suburb in the twentieth century for successful Hobart business people.

(f)-Community: (b)-Rarity:

(g)-Association: (c)-Research Potential:

(d)-Representative of:

The house is of historic cultural heritage significance because it demonstrates the principal characteristics of a Federation Arts and Crafts residence in a dominant elevated setting.

Supported: Not Supported: Refer: Signed: 01/1	11/2010

Name:	House

18 Lambert Ave Sandy Bay Hobart

Type: Residential, Habitation Feature Type: House; Garden

Use: Residential, Habitation Archit. Style: Federation Arts and Crafts

Walls: Brick Roof: Tile

Floors: 2 Integrity: Intact

Attic: Basement: Nominated By:

Visual
Relationships
Located in an elevated position near the top of Lambert Ave, the house has sweeping views of the River Derwent.
Set back from the street, it maintains a fine relationship with its similarly aged neighbour at 20 Lambert Ave and is an integral element of an important heritage streetscape.

Historical Relationship: Built in the first decades of the twentieth century the house reflects the increasing popularity of Lambert Ave as a residential street for successful Hobart business proprietors.

Description: A fine 2 storey brick residence with a tiled gabled roof and roughcast upper storey. The house features informal roof massing and window arrangement with upper level square bays with casement windows, and roofs with timber brackets. It has timber infill in the upper gables, gable brackets, a small oriel and a smaller lodge, now linked to the main wing, adjacent to the footpath gate. A feature of the house are a number of small obelisk shaped windows in corner pillars.



#### STATEMENTS OF SIGNIFICANCE

(a)-Historical:	(e)-Creative / Technical
-----------------	--------------------------

The house is of historic cultural heritage significance because it demonstrates the development of Lambert Ave as a popular residential suburb in the twentieth century for successful Hobart business people.

(b)-Rarity: (f)-Community:

(d)-Representative of:

(c)-Research Potential:

The house is of historic cultural heritage significance because it demonstrates the principal characteristics of a Federation Arts and Crafts residence in an appropriate garden setting.

Status:

Supported:	Not Supported:	Refer:	Signed:		01/11/2010	

(g)-Association:

Name:	House
maille.	110000

6a Lambert Ave Sandy Bay Hobart

Type: Residential, Habitation Feature Type: House; Garage; Garden

Use: Residential, Habitation Archit. Style: Inter War Old English

Walls: Brick Roof: Tile

Floors: 1 Integrity: Intact

Attic: Basement: Nominated By:

Visual Located in the lower end of Lambert Ave, it is set back from the street in an established garden behind a high brick and timber fence. The house is an integral part of the important Lambert Ave heritage streetscape, although its

presentation to the street is diminished by the fence.

Historical Relationship: Built in the first decades of the twentieth century the house reflects the increasing popularity of Lambert Ave as a residential street for successful Hobart business proprietors.

Description: A large one and a half storey brick residence with a large tiled hip roof and a street facing gable with windows in the gable. The house has informal roof massing, tall chimneys with terracotta pots, casement windows with toplights

and an adjacent garage of similar design. It is set in an established garden



#### STATEMENTS OF SIGNIFICANCE

(a)-Historical:	(e)-Creative / Technical:
The house is of historic cultural heritage significance because it	
domanstrates the development of Lambert Ave as a popular	

demonstrates the development of Lambert Ave as a popular residential suburb in the twentieth century for successful Hobart business people.

(b)-Rarity: (f)-Community:

### (d)-Representative of:

(c)-Research Potential:

The house is of historic cultural heritage significance because it demonstrates the principal characteristics of an Inter War Old English residence and garage in an appropriate garden setting.

Status:

Supported:	Not Supported:	Refer:	Signed:		01/11/2010

(g)-Association:

Name:	House
maille.	110000

393 Sandy Bay Rd Sandy Bay Hobart

Type: Residential, Habitation Feature Type: House; Hedge; Stable; Garden

Use: Residential, Habitation Archit. Style: Victorian Italianate

Walls: Brick Roof: Slate

Floors: 2 Integrity: Intact

Attic: Basement: Nominated By:

Visual Relationships A prominent freestanding residence on Sandy Bay Rd set back from the road behind a mature cypress hedge in an established garden, the house has views across to the casino and the River Derwent. The house forms a pair with its identical neighbour at 391 Sandy Bay Rd and is an integral part of an important heritage streetscape.

Historical Relationship:

The house was built in 1897 on land subdivided by Sir Lambert Dobson in 1895. It reflects the growing popularity of Sandy Bay as a residential suburb for successful Hobart business proprietors.

Description:

A very fine two storey brick residence with a slate hip roof and tall brick faceted chimneys. The house features a two storey three faceted bay to the street with arched windows and a moulded string course between the storeys. There is a return verandah on both levels with timber posts, and cast iron railings, brackets and frieze. There are paired eave brackets and a four panelled timber front door with stained glass in the top and side lights. The property also has a weatherboard stable at the rear. The house is set in an established garden which features a fine cypress hedge to the street.





#### STATEMENTS OF SIGNIFICANCE

(a)-Historical: (e)-Creative / Technical:

The house is of historic cultural heritage significance because it demonstrates the development of Sandy Bay as a popular residential suburb for successful Hobart business proprietors. It has further significance as its garden and street hedge demonstrate the evolution of landscaping ideals in Hobart from the late Victorian period.

(b)-Rarity: (f)-Community:

(c)-Research Potential: (g)-Association:

(d)-Representative of:

The house is of historic cultural heritage significance because it demonstrates the principle characteristics of a late Victorian Italianate mansion with established garden and later cypress hedge.

Supported:	Not Supported:	Refer:	Signed:	01/11/2010

Data Co	llectio	on Sheet					T56	
Name:	Amberley House							
	391	Sandy Bay	Rd	S	Sandy Bay		Hobart	
Type:	Resident	tial, Habitation		Feature '	Type:	House; Garden; Hedg	e	
Use:	Resident	tial, Habitation		Archit.	Style:	Victorian Italianate		
Walls:	Brick				Roof:	Slate		
Floors:	2			Inte	egrity:	Intact		
Attic:		Basement:	□ Nominate	d By:				
Visual Relationships	views	across to the ca		er Derwent. T	The house fo	rms a pair with its iden	shed garden, the house has tical neighbour at 393 Sandy	
Historical Relationship:	promin reflects	ent manufactur the growing po	er of soap and ca	ndles and fo Bay as a res	unding pres sidential sub	ident of the Sandy Bay ourb for successful Hob	t occupant was John Miller, a Bowling Club. The house art business proprietors. A	
Description:	two sto There bracke	orey three facet is a return vera ets and a four pa	ed bay to the streendah on both leve	et with arche lls, enclosed nt door with s	ed windows a on the uppe stained glass	and a moulded string co or level, with timber pos or in the top and side ligh	eys. The house features a purse between the storeys. ts. There are paired eave hts. The house is set in an	
STATEMEN'	TS OF SI	GNIFICANCI	Ε					
(a)-Historical:					(e)-Creative	/ Technical:		
demonstrates residential sub has further sig	the develong the development of	opment of Sand ccessful Hobar as its garden ar	e significance bec ly Bay as a popula t business proprie nd street hedge ng ideals in Hobar	ar tors. It				
(b)-Rarity:				1	(f)-Commur	ity:		
(c)-Research F	Potential:				(g)-Associa	tion:		

Amberley House is of historic cultural heritage significance because it demonstrates the principle characteristics of a late Victorian Italianate mansion with established garden and later cypress hedge.

Status:

(d)-Representative of:

Supported: Not Supported: Refer: Signed: 01/1	11/2010

Name: Wrest Point Casino

410 Sandy Bay Rd Sandy Bay Hobart

Type: Tourism Feature Type: Casino; Hotel; Fence; Mature trees

Use: Tourism Archit. Style: Late 20th Century International

Walls: Concrete Roof: Concrete

Floors: 18 Integrity: Largely intact

Attic: Basement: Nominated By:

Visual Relationships A prominent landmark on the waters edge of an important point in Hobart's and Sandy Bay's post European history. The tower is visible from many parts of the city and has sweeping 360 degree views. The 1930s stone fence and iron gates and row of mature pines are a significant landscape feature along Sandy Bay Rd. The former Wrest Point Riviera Hotel has been altered significantly and has a poor visual relationship with the rest of the site and the street.

Historical Relationship:

The tower was built in 1973 to a design by the seminal Australian modernist architect, Roy Grounds. It was the first legal casino in Australia and became a major tourist drawcard to the state. The casino is situated on an important site in Sandy Bay and Hobart history. The Riviera Hotel was built by millionaire Arthur Drysdale on a design by well known Tasmanian architect, David Hartley Wilson and Colin Philp. The hotel was built on the site of a seven year old 70 square mansion designed by Lauriston Crisp and built for Mrs Minette Lucas. The hotel was advertised as the most luxurious in the country on its opening and cashed in on the American serviceman trade during World War II. The fence was built by Mrs Minette Lucas in c1930 to enclose her newly built mansion. After the house was purchased by Arthur Drysdale in 1936 and the Wrest Point Riviera Hotel built the fence and gates were retained and remain as a reminder of the short-lived mansion that existed on the site.

Description:

The site consists of a number of potentially significant elements. These include the 18 storey casino tower, the former Wrest Point Riviera Hotel and the 1930s stone fence and adjacent trees. \*The casino tower is a circular in situ concrete tower of 18 storeys with an entrance foyer and gaming rooms on the ground floor and shops on a mezzanine. There are fifteen floors of bedrooms with fifteen bedrooms on each floor and a revolving restaurant at the top. There have been subsequent ground floor additions to the building to provide conference and other facilities. \*The former Riviera Hotel is a fine two storey functionalist hotel of rendered brick with curved walls and windows, and a flat roof concealed by a parapet. It incorporates elements of the Wrest Point mansion demolished to make way for it and has a number of one and two storey intrusive additions. \*The fence is a prominent stone fence with faceted gateposts and iron gates, backed by mature cypress trees. It stretches along the Sandy Bay Rd boundary of the casino to Derwent Water Beach. A number of mature pines line the fence.



#### STATEMENTS OF SIGNIFICANCE

(a)-Historical:

The casino is of historic heritage significance as it demonstrates the evolution of major tourism facilities in Tasmanian since World War II, in particular the opening of the first legal casino in Australia 1973. The various structures on the site tell the story of the site since c1930.

(b)-Rarity:

(c)-Research Potential:

(e)-Creative / Technical:

The Wrest Point Casino tower has historic cultural heritage significance as a significant example of the work of seminal modernist Australian architect, Roy Grounds.

(f)-Community:

(g)-Association:

The Wrest Point Casino has historic cultural heritage significance for its associations with important national and state architects, Roy Grounds and David Hartley Wilson.

Supported:		Not Supported:	Refer:	Signed:		01/11/2010
------------	--	----------------	--------	---------	--	------------

(d)-Representative of:

The former Riviera Hotel demonstrates the broad characteristics of functionalist hotels, although this has been somewhat degraded by intrusive additions. The stone fence, gates and trees have historic cultural heritage significance as a fine example of a 1930s boundary fence and landscaping philosophy.

Supported:	Not Supported:	Refer:	Signed:		01/11/2010

Not Supported:

Refer:

Supported:

01/11/2010

Signed:

Name:	Queenborough Memorial Ga	rden			
	Peel St	Sa	ndy Bay		Hobart
Type:	Phases of Life	Feature Ty	/pe:	Cemetery	
Use:	Recreation	Archit. St	yle:	Not applicable	
Walls:		Ro	oof:		
Floors:		Integr	rity:		
Attic:	□ Basement: □	Nominated By:			
Visual Relationships			ıs School	the garden presents as	s a small streetside park with
Historical Relationship:	although it was acquired by	etery at Cornelian Bay. The  / Hobart City Council in 191	cemetery 5-16. It re	y was established as a emained in use until its	
Description:	grave stones dating from the	ne mid-nineteenth century to nent Tasmanian jurist, Fede ding free in the grass, a me und. There are a number of	o the 1920 erationist a emorial wa	Os displayed. The head and author of the State all, memorials placed in	Istones include that of 's electoral system. The site a rear retaining wall and
STATEMEN	TS OF SIGNIFICANCE				
(a)-Historical:		(e	)-Creative	e / Technical:	
	rough Memorial Garden is of c s it was the major cemetery for s from 1872.				
(b)-Rarity:		(f)	-Commu	nity:	
		siç		e as it has important so	den is of cultural heritage cial and spiritual meaning to
(c)-Research P	Potential:	(g	)-Associa	ition:	
		si Cl Fe	gnificance lark, an im ederationi	e because of its associa	
(d)-Representa	ntive of:				
significance as	rough Memorial Garden is of c is its remaining memorials dem of funerary art over a sixty yea	onstrate the			
Status:					

Name:	Bitaili

16 Nelson Rd Sandy Bay Hobart

Type: Residential, Habitation Feature Type: House

Use: Residential, Habitation Archit. Style: Federation Bungalow

Walls: Brick Roof: Corrugated iron

Floors: 1 Integrity: Intact

Attic: Basement: Nominated By:

Visual A modest house with a straightforward and slightly elevated presentation to a suburban street, Bitaili is an integral Part of a heritage streetscape.

Historical Built in the first decades of the twentieth century the house reflects the growth of Sandy Bay as a popular residential suburb after the provision of tram services.

Description: A good example of a modest Federation Bungalow, Bitaili is a single storey brick residence with a corrugated iron

gabled roof with a large street facing gable. Concrete steps rise to a return verandah which features a porthole window, door with stained glass panels and top and side light, casement windows with leadlight toplights, and corner bay. There is an oriel, timber gable brackets, brick piers supporting the verandah and roughcast rendering

on the chimneys.





## STATEMENTS OF SIGNIFICANCE

(a)-Historical:	(e)-Creative / Technica
(a)-1113t011ca1.	(c)-creative / reclinit

Bitaili is of cultural heritage significance as it demonstrates the development of Sandy Bay as popular residential suburb after the introduction of tram services in 1893.

(b)-Rarity: (f)-Community:

(c)-Research Potential:

(g)-Association:

(d)-Representative of:

Bitaili is of cultural heritage significance as it demonstrates the principal characteristics of a Federation Bungalow.

Supported:	Not Supported:	Refer:	Signed:		01/11/2010

Name:	House
Name:	nouse

16 Earl St Sandy Bay Hobart

Type: Residential, Habitation Feature Type: House

Use: Residential, Habitation Archit. Style: Federation Arts and Crafts

Walls: Brick Roof: Tile

Floors: 2 Integrity: Intact

Attic: Basement: Nominated By:

Visual Located on a prominent suburban street corner, the house forms a landmark on that corner. It overlooks the Relationships University of Tasmania sports grounds and has views to the River Derwent.

Historical Relationship:

Built in the first decades of the twentieth century the house reflects the growth of Sandy Bay as a popular residential suburb after the provision of tram services.

(g)-Association:

Description: A fine two storey brick residence with a steep tiled gable roof. The house has informal massing of the roof, informal window arrangement, exposed rafters in the eaves, casement windows with toplights, a roughcast upper, an oriel

window, gable ventilators and terracotta gable decoration. There are tile roofed bays on the ground floor.





#### STATEMENTS OF SIGNIFICANCE

(a)-Historical: (e)-Creative / Technical:

The house is of cultural heritage significance as it demonstrates the development of Sandy Bay as popular residential suburb for successful Hobart business proprietors, particularly after the introduction of tram services in 1893.

(b)-Rarity: (f)-Community:

(d)-Representative of:

(c)-Research Potential:

The house is of cultural heritage significance as it demonstrates the principal characteristics of a Federation Arts and Crafts residence.

Supported:	Not Supported:	Refer:	Signed:	 /11/2010

Data Collection Sheet **T61** Hawthorn Hedge Name: Earl St Sandy Bay Hobart Primary Industry, Agriculture Feature Type: Hedge Type: Transport, road Not Applicable Use: Archit. Style: Walls: Roof: Floors: Integrity: Intact Basement: Attic: Nominated By: A substantial hawthorn hedge along Earl Street providing a boundary edge between the street and the university Visual ovals. Relationships Hawthorn was introduced to Tasmania in the late 1820s and used extensively throughout the colony as field and Historical property boundary markers. It was also used extensively in Sandy Bay and the few remnants provide indication of Relationship: the former rural character of the suburb. It marks the boundary between the 1808 land grants to George Brown and Ann Hussey. A hawthorn hedge stretching from near the corner of Sandy Bay Rd to the university Earl St carpark. The hedge is Description: well maintained by pruning and features remnant fencing within.



The hedge is of cultural heritage significance as it demonstrates the principal characteristics of nineteenth century boundary and



(e)-Creative / Technical:

## STATEMENTS OF SIGNIFICANCE

The hedge is of cultural heritage significance as it is a remnant of hawthorn hedges common in the district in the nineteenth century and into the twentieth. The hedge also has significance as it marks the boundary between two of the initial land grants in the district.	
(b)-Rarity:	(f)-Community:
The hedge is of cultural heritage significance as a rare surviving example of hawthorn hedges, particularly in an urban setting.	
(c)-Research Potential:	(g)-Association:
(d)-Representative of:	

Status:

field markers.

(a)-Historical:

Supported:	Not Supported:	Refer:	Signed:	/	/	01/11/2010

Name:	House

6 Earl St Sandy Bay Hobart

Type: Residential, Habitation Feature Type: House; Garden

Use: Residential, Habitation Archit. Style: Federation Arts and Crafts

Walls: Brick Roof: Slate

Floors: 1.5 Integrity: Largely Intact

Attic: Basement: Nominated By:

Visual Set back from Earl St in an elevated position, views to the house are obscured by an large and established garden.

Relationships

Historical

Built in the first decades of the twentieth century the house reflects the growth of Sandy Bay as a popular residential suburb after the provision of tram services.

Relationship: suburb after the provision of tram services

Description: A large 1.5 storey brick residence with a complex slate roof with large planes and both hips and gables. The house

is on a stone base and has a gable with timber screen to the street and another corner gable. The upper walls are roughcast and there is a front verandah with timber balustrade, square bay with slate roof and multi-paned casement windows, tall roughcast chimneys and a two storey extension at the rear. The house is set in a large

established garden.





#### STATEMENTS OF SIGNIFICANCE

(a)-Historical: (e)-Creative / Technical:

The house is of cultural heritage significance as it demonstrates the growing popularity of Sandy Bay as a residential suburb for successful Hobart business proprietors in the late nineteenth/early twentieth century, particularly after the introduction of tram services in 1893.

(b)-Rarity: (f)-Community:

(c)-Research Potential: (g)-Association:

(d)-Representative of:

The house is of cultural heritage significance as it demonstrates the principal characteristics of a Federation Arts and Crafts residence in an appropriate setting.

Supported:	Not Supported:	Refer:	Signed:		01/11/2010

Name:	House

348 Sandy Bay Rd Sandy Bay Hobart

Type: Residential, Habitation Feature Type: House

Use: Residential, Habitation Archit. Style: Federation Queen Anne

Walls: Brick Roof: Slate

Floors: 1 Integrity: Intact

Attic: Basement: Nominated By:

Visual The house directly addresses Sandy Bay Road from a slightly elevated position. Only slightly set back from the street it presents as a turn of the century town house. It also has a strong presentation to the River Derwent at the

rear

Historical Built in c1900 the house reflects the growth of Sandy Bay as a popular residential suburb following the provision of

Relationship: tram services.

Description: A fine single storey brick cottage with a slate roof with hipped and gabled elements. The cottage has a face brick chimney with complex strapping, a gable to the northern elevation, a bay to the street with arched windows, stone

sills and multi-paned top sashes and a door with frosted top and side lights. There is a small front porch supported

by a timber post.





#### STATEMENTS OF SIGNIFICANCE

(a)-Historical:	(e)-Creative / Technical
-----------------	--------------------------

The house is of cultural heritage significance as it demonstrates the growing popularity of Sandy Bay as a residential suburb in the late nineteenth/early twentieth centuries, particularly after the introduction of tram services in 1893.

(b)-Rarity: (f)-Community:

(c)-Research Potential: (g)-Association:

(d)-Representative of:

The house is of cultural heritage significance as it demonstrates the principal characteristics of a Federation Queen Anne residence.

Supported:	Not Supported:	Refer:	Signed:	 /	01/11/2010

Name: House

> 356 Sandy Bay Rd Sandy Bay Hobart

Residential, Habitation House Type: Feature Type:

Residential, Habitation Federation Arts and Crafts Use: Archit. Style:

Walls: Rendered brick Corrugated iron Roof:

Floors: 1.5 Integrity: Intact

**✓** Attic: Basement: Nominated By:

The house directly addresses Sandy Bay Road from a slightly elevated position. It also has a strong presentation to Visual the River Derwent at the rear.

Relationships

Built in 1913 the house reflects the growth of Sandy Bay as a popular residential suburb after the provision of tram Historical services.

Relationship:

A fine one and half storey rendered brick (roughcast) residence with a corrugated iron gabled roof, with large Description: gables to each elevation. There are bay and oriel windows with timber brackets, casement windows with toplights, tall battered roughcast chimneys with diamond decorative motifs, diamond decorative motifs in the street facade

and ornate downpipe heads on the street façade with the date of construction in Art Nouveau lettering.





## STATEMENTS OF SIGNIFICANCE

(a)-Historical:	(e)-Creative	/ Technical:
-----------------	--------------	--------------

The house is of cultural heritage significance as it demonstrates the growing popularity of Sandy Bay as a residential suburb in the late nineteenth/early twentieth centuries, particularly after the introduction of tram services in 1893.

(f)-Community: (b)-Rarity:

(g)-Association: (c)-Research Potential:

(d)-Representative of:

The house is of cultural heritage significance as it demonstrates the principal characteristics of a Federation Arts and Crafts residence.

Supported:	Not Supported:	Refer:	Signed:		01/11/2010

Name:	St Alva

362 Sandy Bay Rd Sandy Bay Hobart

Residential, Habitation Flats; Garage Type: Feature Type:

Residential, Habitation Inter War Functionalist Use: Archit. Style:

Walls: Brick Concrete Roof:

Floors: 3 Integrity: Intact

Attic: Basement: Nominated By:

St Alva directly addresses Sandy Bay Road and has a strong presentation to the River Derwent at the rear. Visual

Relationships

Built by W.L. Merchant in 1939 as a block of flats. Its functionalist design is a good early example of modernist Historical

architecture in Hobart. Relationship:

A three storey block of flats in brick with a flat concrete roof concealed by a parapet. The structure is a simple, Description:

rectangular modernist edifice, painted white and with curved balconies on the river frontage. It features corner windows with metal frames, has a strong horizontality emphasised by the fenestration and the plain faced brickwork. Internal balconies incorporated in the stairwell on the road frontage. There are garages at each corner

on the Sandy Bay Rd frontage.





## STATEMENTS OF SIGNIFICANCE

(a)-Historical:	(e)-Creative / Techn
(a)-1118t011ca1.	(e)-Cleative / lec

St Alva is of cultural heritage significance as it is an early block of flats in Sandy Bay and demonstrates changing patterns of living for wealthier citizens.

(f)-Community: (b)-Rarity:

(c)-Research Potential:

(g)-Association:

(d)-Representative of:

St Alva is of cultural heritage significance as it demonstrates the principal characteristics of a Functionalist apartment block.

Supported:	Not Supported:	Refer:	Signed:	/	01/11/2010

Data Co	llectio	n Sheet				T66
Name:	Chandle	rs Nursery				
	75	Queen St		Sandy Bay	у	Hobart
Type:	Primary I	Industry, Agriculture	e	Feature Type:	Nursery;	
Use:	Trade an	d Exchange, Comr	nercial	Archit. Style:	Victorian Georgia	า
Walls:	Weather	board		Roof:	Corrugated iron	
Floors:	2			Integrity:	Largely Intact	
Attic:		Basement:	Nominated	Ву:		
Visual Relationships	house/		ell back from th		lecloth fencing restric rear boundary and is	ts views to it. The surrounded by modern structures
Historical Relationship:	nursery lived in addition	/ from North Hobar until c 1993 after v	to Queen St ir which it was cor	n 1891. At this time the nserved and used to	ne property was a run display garden produ	en William Chandler moved his down orchard. The house was cts. There have been several e nursery remains in the
Description:	corruga sash w	ated iron roof. It fea rindows, as dormer	tures beaded vision the uppers	weatherboards fixed storey and very wide	with rose headed nail	ion at the rear and a gabled s, early twelve pane double hung rds. There is a later verandah to n the nursery.
STATEMENT	TS OF SIG	GNIFICANCE				

## S

## (a)-Historical:

The house is of historic heritage significance as an illustration of the historical and sequential settlement of land in Upper Sandy Bay, demonstrating the growth and development of agricultural and later nursery enterprises in Victorian and twentieth century Tasmania.

(b)-Rarity:

The house is of historic heritage significance as a rare example of a two storey mid-Victorian timber cottage able to demonstrate a building type that was once widely spread and numerous. Its largely intact condition enhances this significance.

(c)-Research Potential:

## (d)-Representative of:

The house is of cultural heritage significance as it demonstrates the principal characteristics of a Victorian Georgian cottage.

Status:

(e)-Creative / Technical:

(f)-Community:

## (g)-Association:

The nursery is of cultural heritage significance for its association with the Chandler's, a prominent Hobart nursery family, for over a century.

Supported:	Not Supported:	Refer:	Signed:	/	01/11/2010

Name: House

191 Waterworks Rd Dynnyrne Hobart

Type: Primary industry, Agriculture Feature Type: House; Garden

Use: Residential, Habitation Archit. Style: Victorian Georgian

Walls: Weatherboard Roof: Corrugated iron

Floors: 1.5 Integrity: Intact

Attic: Basement: Nominated By:

Visual Set in a semi-rural location above the road with a forested hill behind and with views across Waterworks Rd to Relationships South Hobart. The house is also situated in an established garden which obscures views to it from the road.

Historical The house was built in the late nineteenth century when the valley was dominated by dairy and market garden primary industries.

Description: A one and a half storey double fronted late Victorian weatherboard cottage with a corrugated iron hipped roof and a

barrel roofed dormer added later. The chimneys are corbelled and have a roughcast band and terracotta pots. There is a bullnosed return verandah with a timber balustrade and extensions at the rear. An established garden is

(g)-Association:

in front of the house.





#### STATEMENTS OF SIGNIFICANCE

(a)-Historical: (e)-Creative / Technical:

The house is of cultural heritage significance as it demonstrates the earlier rural character of Dynnyrne.

(b)-Rarity: (f)-Community:

(c)-Research Potential:(d)-Representative of:

The house is of cultural heritage significance as it demonstrates the principal characteristics of a late nineteenth century rural farmhouse with an appropriate semi-rural setting.

Supported:	Not Sup	oorted:	Refer:	Signed:		01/11/2010

Name:	Elmtree
manne:	

152 Waterworks Rd Dynnyrne Hobart

Type: Primary Industry, Agriculture Feature Type: House; Garden; Paddocks

Use: Residential, Habitation Archit. Style: Victorian Georgian

Walls: Weatherboard Roof: Corrugated iron

Floors: 1 Integrity: Intact

Attic: Basement: Nominated By:

Visual Located on the lower side of Waterworks Rd in open paddocks with fruit trees and grass leading down a steep hill Relationships to Sandy Bay Rivulet. The house has a rural setting and features mature trees and shrubs on the street frontage.

Historical The house was built in the late nineteenth century when the valley was dominated by dairy and market garden primary industries.

Description: A modest single storey double fronted weatherboard cottage with a hipped corrugated iron roof. The cottage is plain in style and has a turn of the century gabled extension at the rear with decorative bargeboards and finial and later one and a half storey gabled extension adjacent to that. There are also garages and sheds. The house is set in a

rural landscape with early fruit trees, paddocks and stone terracing.





#### STATEMENTS OF SIGNIFICANCE

(8	a)-Historical:	(e)-Creative / Technical:

The house is of cultural heritage significance as it demonstrates the earlier rural character and history of Dynnyrne.

(b)-Rarity: (f)-Community:

(c)-Research Potential: (g)-Association:

#### (d)-Representative of:

The house is of cultural heritage significance as it demonstrates the principal characteristics of a late nineteenth century rural farmhouse with an appropriate semi-rural setting. The open setting is integral to the significance of the property and should be maintained.

Supported:	Not Supported:	Refer:	Signed:	/	/	01/11/2010

Name:	House
-------	-------

4 Hurle St Dynnyrne Hobart

Primary Industry, Agriculture House Type: Feature Type:

Residential, Habitation Use: Archit. Style: Victorian Italianate

Walls: Weatherboard Corrugated iron Roof:

Floors: Integrity: Intact

Attic: Basement: Nominated By:

Located at the top of a steep street the house has impressive views to the city and River Derwent, although views Visual to the house itself are limited. Relationships

Historical Relationship: The house was built in c1900, possibly by John Gibbs Tolman as a worker's residence for his adjacent dairy farm. It has been extended from its original small dwelling.

A well detailed double fronted late nineteenth century single storey weatherboard cottage with two parallel hip Description: roofed pavilions and a gabled wing perpendicular to the hips. There is a decorative bargeboard in the gable and a

three faceted bay with its own roof featuring eave brackets. A front verandah has been enclosed. The tall chimneys

are of sandstock bricks.





#### STATEMENTS OF SIGNIFICANCE

(a)-Historical:	(e)-Creative / Technical:
-----------------	---------------------------

The house is of cultural heritage significance as it dates from the earlier rural history of Dynnyrne and may be related to John Gibbs Tolman's adjacent dairy.

(b)-Rarity: (f)-Community:

(g)-Association: (c)-Research Potential:

(d)-Representative of:

The house is of cultural heritage significance as it demonstrates the principal characteristics of a late Victorian Italianate residence built onto an earlier plain cottage.

Supported:	Not Supported:	Refer:	Signed:	/	/	01/11/2010

Name:	Dynnyrne House

31 Dynnyrne Rd Dynnyrne Hobart

Primary Industry, Agriculture House Type: Feature Type:

Residential, Habitation Use: Archit. Style: Victorian Italianate

Weatherboard Corrugated iron Walls: Roof:

Floors: Integrity: Unsympathetic alterations

Attic: Basement: Nominated By:

Visual Relationships

Located at the top of a steep hill off the street the house has impressive views to the city and River Derwent, although views to the house itself are limited by residences in front. It has a strong presence from Zomay Ave at the rear where the roof massing indicates the evolution and age of the structure.

Historical Relationship: The house was built by John Gibbs Tolman as a dairy farmhouse in the late nineteenth century and reflects the

former rural character of Tolmans Hill.

Description:

A late nineteenth century single storey weatherboard farmhouse with a corrugated iron hipped roof with two gables projecting to the front. One of these gables is a c1960 addition. The front of the house has been much changed with larger windows cut in, the verandah removed and a gable added. It retains an impressive set of stairs to the verandah and the four panelled timber door with top and side lights. From the rear the house has impressive roof massing suggesting a number of stages in its construction. There are also skillion additions at the rear. The house is on a large block with access via a long driveway.





#### STATEMENTS OF SIGNIFICANCE

(a)-Historical:	(e)-Creative / Technical:
-----------------	---------------------------

Dynnyrne House is of cultural heritage significance as it dates from the early rural history of Dynnyrne and is related to the late nineteenth century dairy industry in Hobart. It has added significance as an early residence on Tolmans Hill.

(b)-Rarity:	(f)-Community:
-------------	----------------

(g)-Association: (c)-Research Potential:

(d)-Representative of:

Dynnyrne House is of cultural heritage significance as it demonstrates the principal characteristics of a late nineteenth century farmhouse built in a number of stages.

Supported:	Not Supported:	Refer:	Signed:	01/11/2010

Name:	House

5a Kendrick Court Dynnyrne Hobart

Residential, Habitation House Type: Feature Type:

Use: Residential, Habitation Archit. Style: Federation Queen Anne

Brick Corrugated iron Walls: Roof:

Floors: Integrity: Intact

Attic: Basement: Nominated By:

Located at the end of Kendrick St across a concrete barrier from the Southern Outlet, the residence is set in a Visual rather bare garden with some trees and shrubs and little street presence. Its original setting has been degraded by Relationships the construction of the Southern Outlet.

Built around the turn of the twentieth century the house reflects the growth of Sandy Bay as a popular residential Historical suburb. Kendrick St was Waterworks Rd until the construction of the Southern Outlet in the 1960s. Relationship:

A rambling single storey brick residence with a corrugated iron roof with hips and gables and an octagonal corner Description: turret topped by a finial. There is a return verandah supported by timber posts and with a timber balustrade. It is

partially enclosed with a parapet over a section of the enclosed portion. Chimneys are tall and mostly roughcast,

(g)-Association:

there is a bay window and substantial additions to the rear of the building.





## STATEMENTS OF SIGNIFICANCE

(a)-Historical:	(e)-Creative / Technical:

The house is of cultural heritage significance as it demonstrates the growing popularity of Sandy Bay as a residential suburb in the late nineteenth/early twentieth centuries.

(b)-Rarity: (f)-Community:

(d)-Representative of:

(c)-Research Potential:

The house is of cultural heritage significance as it demonstrates the principal characteristics of a Federation Queen Anne residence.

Supported:	Not Supported:	Refer:	Signed:	 01/11/2010

Name:	Cottag3
-------	---------

5 Erina St Sandy Bay Hobart

Type: Residential, Habitation Feature Type: House

Use: Residential, Habitation Archit. Style: Old Colonial Georgian

Walls: Brick Roof: Corrugated iron

Floors: 1 Integrity: Largely Intact

Attic: Basement: Nominated By:

Visual Located at the end of Erina St and set below the road the cottage has little street presence. It presents as an early

Relationships humble cottage.

Historical An early colonial cottage in an area first subdivided in the 1830s.

Relationship:

Description:

A small double fronted single storey brick cottage, rendered on the façade, with a hipped corrugated iron roof. It has a later door, windows and awning to the front door, and shutters. There is a brick skillion at the rear and

modern brickwork repairs to the tops of the chimneys.





#### STATEMENTS OF SIGNIFICANCE

(a)-Historical:	(e)-Creative / Technical:
-----------------	---------------------------

The house is of cultural heritage significance as it a very early brick cottage in Hobart.

(b)-Rarity: (f)-Community:

The house is of cultural heritage significance as it is a rare surviving example of an early colonial cottage.

(c)-Research Potential: (g)-Association:

(d)-Representative of:

The house is of cultural heritage significance as it demonstrates the principal characteristics of a small Old Colonial Georgian cottage.

Supported:	Not Supported:	Refer:	Signed:		01/11/2010

Name:	House
maille.	110000

26 Byron St Sandy Bay Hobart

Type: Residential, Habitation Feature Type: House

Use: Residential, Habitation Archit. Style: Federation Queen Anne

Walls: Brick Roof: Corrugated iron

Floors: 1 Integrity: Intact

Attic: Basement: Nominated By:

Visual The cottage is set close to the street alignment to which it has a strong presentation. It displays a unity with its neighbour at 28 Byron St and is an important element in the Byron St streetscape.

Historical Relationship:

Built in the first decades of the twentieth century the house reflects the growth of Sandy Bay as a popular residential suburb.

Description: A well detailed single storey brick residence with a corrugated iron hip roof with a gable projecting to the street and a bullnosed return verandah. The gable features pressed metal and timber decoration and a finial which surmounts

a square bay with triple arched windows. The verandah has timber posts, balustrade, frieze and brackets. The front door, sidelights and arched toplight have stained glass panels. The chimney has a roughcast section and is topped

(g)-Association:

by terracotta pots.





# STATEMENTS OF SIGNIFICANCE

(a)-Historical: (e)-Creative / Techn	(e)-Creative / Technical:
--------------------------------------	---------------------------

The house is of cultural heritage significance as it demonstrates the growing popularity of Sandy Bay as a residential suburb in the early twentieth century.

(b)-Rarity: (f)-Community:

(c)-Research Potential:

## (d)-Representative of:

The house is of cultural heritage significance as it demonstrates the principal characteristics of a Federation Queen Anne residence and makes an important contribution to a heritage precinct.

Supported:	Not Supported:	I KE	efer:	Signed:	 	01/11/2010	

Hobart

Name:	House
	42

Type: Residential, Habitation Feature Type: House; Garden

Use: Residential, Habitation Archit. Style: Federation Bungalow

Walls: Brick Roof: Corrugated iron

Floors: 1 Integrity: Intact

Attic: Basement: Nominated By:

Quayle St

Visual Relationships Set back a little from the street behind a small front garden. The cottage is part of an important heritage group stretching from 32 to 46 Quayle St. The cottages form a unity with each other and articulate strongly to the earlier

Sandy Bay

houses opposite.

Historical Relationship:

The best of a group of spec houses built in the second decade of the twentieth century with the neighbouring cottages, numbers 32-36 built shortly before in weatherboard. The juxtaposition of the two groups demonstrate the

passing of the 1918 Building Act which designated Sandy Bay a brick only area.

Description: A single storey double fronted brick cottage with a corrugated iron hipped roof featuring gabled wings projecting to

the street and western elevation. There is a bay in the street gable surmounted by pressed metal and timber infill, a return front verandah with timber posts and frieze and a square corner bay. The bays feature casement windows with toplights in the bays and there are narrow paired windows onto the verandahs. The house has a small front

garden and a side driveway to a carport at the rear.



## STATEMENTS OF SIGNIFICANCE

(a)-Historical: (e)-Creative / Technical:

The house is of cultural heritage significance as it demonstrates the growing popularity of Sandy Bay as a residential suburb in the early twentieth century. It also reflects changing urban planning philosophies which demanded a more aesthetic environment than previously and, as part of the larger group, the passing of the 1918 Building Act.

(b)-Rarity: (f)-Community:

(c)-Research Potential:

(g)-Association:

(d)-Representative of:

The house is of cultural heritage significance as it is a fine example of a Federation Bungalow in an appropriate setting reflecting prevailing urban design philosophies.

Supported:	Not Supported:	Refer:	Signed:		01/11/2010

Name:	Dereel

120 Sandy Bay Rd Sandy Bay Hobart

Residential, Habitation House Type: Feature Type:

Use: Residential, Habitation Archit. Style: Federation Queen Anne

Walls: Brick Corrugated iron Roof:

Floors: Integrity: Intact

Attic: Basement: Nominated By:

Set back slightly from the street in a narrow block, Dereel is hemmed in by its neighbours. It forms an integral Visual element of the streetscape of this part of Sandy Bay Rd. Relationships

Historical Relationship: Built in the first decades of the twentieth century the residence reflects the growing popularity of Sandy Bay as a residential district.

A modest, but well proportioned two storey brick house with a corrugated iron hip roof and gable projecting to the Description: street. There is a square bay under the gable to both storeys with three sash windows in each bay. A verandah runs along the front of the house at both levels and is supported by timber posts with timber brackets and balustrade at the top floor and a timber frieze on the lower. The main entrance has top and side lights while the upstairs door has

stained glass.



## STATEMENTS OF SIGNIFICANCE

(a)-Historical: (e)-Creative / Technical:

Dereel is of cultural heritage significance as it demonstrates the growing popularity of Sandy Bay as a residential suburb in the early twentieth century.

(f)-Community: (b)-Rarity:

(c)-Research Potential:

(g)-Association:

(d)-Representative of:

Dereel is of cultural heritage significance as it demonstrates the principal characteristics of a Federation Queen Anne townhouse.

Supported:	Not Supported:	Refer:	Signed:		 01/11/2010	I

Former Queenborough Arms Stable Name:

> 57 Queen St Sandy Bay Hobart

Trade and Exchange, Commercial Stable Type: Feature Type:

Use: Trade and Exchange, Commercial Archit. Style: Victorian Georgian

Stone Corrugated iron Walls: Roof:

Floors: 1.5 Integrity: Altered unsympathetically

**✓** Attic: Basement: Nominated By:

The structure is hidden down a laneway behind a mid twentieth century house and has almost no street presence. Visual Rendering of the eastern end of the building conceals its early origins.

Relationships

Part of the former Queenborough Arms hotel which was licensed in 1850. The hotel was sold to Owen Coyle in Historical 1861 and he turned it into a bakery which operated until well into the twentieth century. Relationship:

A one and a half storey stone building with a gabled corrugated iron roof. The building is of coursed squared Description:

sandstone with stone quoins. There is a concrete brick addition to the south and the structure abuts a c1950s house on the street frontage. There is an upper window in the stone gable and a metal framed window on the

ground level. Windows on the rendered façade are metal framed.





## STATEMENTS OF SIGNIFICANCE

(a)-Historical: (e)-Creative / Technical:

The former stable is of cultural heritage significance as it is a very early commercial building in Sandy Bay.

(f)-Community: (b)-Rarity:

The former stable is of cultural heritage significance as it is a rare surviving remnant of a mid- nineteenth century commercial building in Sandy Bay.

(g)-Association: (c)-Research Potential:

(d)-Representative of:

The former stable is of cultural heritage significance as it demonstrates the principal characteristics of a mid-nineteenth century outbuilding attached to a public house.

Supported:	Not Sup	oorted:	Refer:	Signed:		01/11/2010

Name:	House

55 Queen St Sandy Bay Hobart

Residential, Habitation House Type: Feature Type:

Residential, Habitation Use: Archit. Style: Victorian Regency

Walls: Stone Corrugated iron Roof:

Floors: Integrity: Largely intact

Attic: Basement: Nominated By:

The house addresses the street directly with little front garden separating it from the street. It forms a pair with the Visual nearby residence at 47 Queen St. Relationships

The house was built in the middle of the nineteenth century and is an integral part of the nineteenth century Historical streetscape of Queen St. Relationship:

A double fronted single storey brick cottage with a corrugated iron hip roof. The façade is rendered and scored to Description: resemble ashlar, and there are stone quoins and stone sills and lintels. Windows have been altered to casement with toplights and the front door has glass panels and a narrow toplight. There is a recent picket fence at the front

and a meter box on the front wall.



## STATEMENTS OF SIGNIFICANCE

a)	-Historical:	(e)	)-	Cre	ative /	/ ]	Гес	chr	nica	al:

The house is of cultural heritage significance as it is an early cottage in Sandy Bay.

(f)-Community: (b)-Rarity:

The house is of cultural heritage significance as it is a rare surviving example of an mid-Victorian stone cottage.

(g)-Association: (c)-Research Potential:

(d)-Representative of:

The house is of cultural heritage significance as it demonstrates the principal characteristics of nineteenth century colonial stone cottages in the Victorian Regency style.

Supported:	Not Supported:	Refer:	Signed:	01/11/2010

Name:	House
-------	-------

47 Queen St Sandy Bay Hobart

Residential, Habitation House Type: Feature Type:

Use: Residential, Habitation Archit. Style: Victorian Regency

Walls: Stone Tile Roof:

Floors: Integrity: Intact

Attic: Basement: Nominated By:

The house addresses the street directly with little front garden separating it from the street. It forms a pair with the Visual nearby residence at 55 Queen St.

Relationships

The house was built in the middle of the nineteenth century and is an integral part of the nineteenth century Historical

streetscape of Queen St. Relationship:

A double fronted single storey brick cottage with a twentieth century tiled hip roof and small Federation porch to the Description:

front door. The façade is rendered and scored to resemble ashlar, and there are stone quoins, sills and lintels. Windows are double hung sash and the front door has glass panels and a narrow toplight. There is a recent picket

fence at the front, a meter box on the side wall, modern box guttering and a bay at the side.



## STATEMENTS OF SIGNIFICANCE

a)-Historical:	(e)-Creative /	Technical:

The house is of cultural heritage significance as it is an early cottage in Sandy Bay.

(f)-Community: (b)-Rarity:

The house is of cultural heritage significance as it is a rare surviving example of an mid-Victorian stone cottage.

(g)-Association: (c)-Research Potential:

(d)-Representative of:

The house is of cultural heritage significance as it demonstrates the principal characteristics of nineteenth century colonial stone cottages in the Victorian Regency style.

Supported:	Not Supported:	Refer:	Signed:	 01/11/2010

Name:	Cottage

37 Queen St Sandy Bay Hobart

Type: Residential, Habitation Feature Type: House

Use: Residential, Habitation Archit. Style: Victorian vernacular

Walls: Weatherboard Roof: Corrugated iron

Floors: 1 Integrity: Altered

Attic: Basement: Nominated By:

Visual Twentieth century alterations to the cottage and a c1950 brick fence conceal the early structure to the rear. The cottage is set back from the street with a small front lawn and a concrete driveway on one side. Its setback

suggests it may have been erected prior to the laying out of the street.

Historical Relationship: The house was built in the middle of the nineteenth century and has the potential make an important contribution to the nineteenth century streetscape of Queen St.

Description: A small mid-nineteenth century double fronted weatherboard cottage with two parallel corrugated iron hips and a skillion addition to the front. The addition has a c1950 porch on steel posts with wrought iron railing. The original

fenestration has been replaced by large aluminium windows at the side. There is a concrete driveway down one

side and a c1950 brick and iron fence at the front.





## STATEMENTS OF SIGNIFICANCE

/ X ***		
(a)-Historical:	(e)-Creative / Te	echnical:

The house is of cultural heritage significance as it is an early cottage in Sandy Bay.

(b)-Rarity: (f)-Community:

The house is of cultural heritage significance as it is a rare surviving example of an mid-Victorian vernacular cottage.

(c)-Research Potential: (g)-Association:

(d)-Representative of:

The house is of cultural heritage significance as it demonstrates the principal characteristics of a small nineteenth century Victorian vernacular cottage.

Supported:	Not Supported:	Refe	er:	Signed:		01/11/2010	٥

Name:	House

31 Queen St Sandy Bay Hobart

Type: Residential, Habitation Feature Type: House

Use: Residential, Habitation Archit. Style: Victorian Georgian

Walls: Weatherboard Roof: Corrugated iron

Floors: 1 Integrity: Intact

Attic: Basement: Nominated By:

Visual Set close to the street alignment this weatherboard cottage makes a pair with the slightly earlier cottage at number Relationships 29. It forms an important part of the nineteenth century streetscape of Queen St.

Historical Relationship: The house was built in the second half of the nineteenth century and is an integral part of the nineteenth century streetscape of Queen St.

Description: A double fronted single storey weatherboard cottage with a corrugated iron hip roof and front verandah with timber posts, frieze, brackets and balustrade. It has double hung sash windows and a four panelled front door with glass

panels and a small toplight. There is provision for off street carparking at the side.





#### STATEMENTS OF SIGNIFICANCE

(a)-Historical:	(e)-Creative / Technical:
-----------------	---------------------------

The house is of cultural heritage significance as it is a mid-Victorian cottage in Sandy Bay.

(b)-Rarity: (f)-Community:

The house is of cultural heritage significance as it is a rare surviving example of an mid-Victorian weatherboard cottage.

(c)-Research Potential: (g)-Association:

(d)-Representative of:

The house is of cultural heritage significance as it demonstrates the principal characteristics of a small nineteenth century Victorian weatherboard cottage.

Supported:	Not Sup	oorted:	Refer:	Signed:		01/11/2010

Name: House

29 Queen St Sandy Bay Hobart

Type: Residential, Habitation Feature Type: House

Use: Residential, Habitation Archit. Style: Victorian Georgian

Walls: Weatherboard Roof: Corrugated iron

Floors: 1 Integrity: Intact

Attic: Basement: Nominated By:

Visual
Relationships
Set close to the street alignment behind a picket fence and a few shrubs this weatherboard cottage makes a pair with the slightly later cottage at number 31. It forms an important part of the nineteenth century streetscape of Oueen St.

Queen St

Historical The house was built in the second half of the nineteenth century and is an integral part of the nineteenth century

Relationship: streetscape of Queen St.

Description: A double fronted single storey weatherboard cottage with a corrugated iron hip roof and front verandah with timber posts. It has double hung sash windows with early six paned top sashes and a c1950 glass front door with a small

toplight. There is also a later eyelid dormer. The chimneys are of sandstock brick.





### STATEMENTS OF SIGNIFICANCE

(a)-Historical:	(e)-Creative / Technical:
(a)-HISIOHCAL	(C)-C)Calive / Technical.

The house is of cultural heritage significance as it is a mid-Victorian cottage in Sandy Bay.

(b)-Rarity: (f)-Community:

The house is of cultural heritage significance as it is a rare surviving example of an mid-Victorian weatherboard cottage.

(c)-Research Potential: (g)-Association:

(d)-Representative of:

The house is of cultural heritage significance as it demonstrates the principal characteristics of a small nineteenth century Victorian weatherboard cottage.

Supported:	Not Supported:	Refer:	Signed:		01/11/2010

Cottage

29a Norfolk Cres Sandy Bay Hobart

Type: Residential, Habitation Feature Type: House

Use: Residential, Habitation Archit. Style: Victorian domestic

Walls: Weatherboard Roof: Corrugated iron

Floors: 1 Integrity: Largely intact

Attic: Basement: Nominated By:

Visual The cottage is located down a laneway adjacent to the Victorian mansion, Manresa. It has little street presence but is an important element in the Manresa landscape.

Historical Relationship:

The cottage appears to have been built in two stages, with the first in the Victorian period and the later in the early twentieth century. The cottage is currently part of the Manresa estate and is rented out by the owners.

Description: The cottage presents as a modest double fronted early twentieth weatherboard cottage with a hipped corrugated iron roof featuring a gabled wing projecting to the laneway. There is a verandah supported by timber posts and with

cast iron frieze and brackets. The gable has pressed metal and timber screening. The rear, earlier hip, is on a stone

(g)-Association:

base.





(a)-Historical: (e)-Creative / Technical:

The cottage is of cultural heritage significance as a mid to late Victorian cottage illustrating the historical and sequential settlement of land, with one wing possibly predating the sandstone mansion. It is an important part of the Manresa estate.

(b)-Rarity: (f)-Community:

(c)-Research Potential:

,

(d)-Representative of:

The cottage is of cultural heritage significance as it demonstrates the principal characteristics of a modest Victorian brick cottage later extended.

Supported: Not Supported	d: Refer: S	Signed:	01/11/2010

Name:	House

4 Marieville Esp Sandy Bay Hobart

Type: Residential, Habitation Feature Type: House; Mature tree;

Use: Residential, Habitation Archit. Style: Federation domestic

Walls: Weatherboard Roof: Corrugated iron

Floors: 1 Integrity: Intact

Attic: Basement: Nominated By:

Visual The house is set well back in a plain garden featuring a mature pepper tree. It has a modest presence to the street but is located opposite Marieville Beach and has important views to the Derwent River.

Historical The house was built in c1900 and reflects the growth of the district as a popular residential area.

Relationship:

Description:

A single storey weatherboard cottage with a hipped corrugated iron roof and verandah (partially enclosed) at the front with a gabled porch to the front door. There are bays on either side of the front door and another wing at the

rear. A large mature pepper tree is adjacent to a low concrete brick front fence.





#### STATEMENTS OF SIGNIFICANCE

(a)-Historical:	(e)-Creative / Technical:

The house is of cultural heritage significance as an early twentieth century suburban dwellings reflecting the increasing popularity of Sandy Bay as a residential area.

(b)-Rarity: (f)-Community:

(c)-Research Potential: (g)-Association:

(d)-Representative of:

The house is of cultural heritage significance as it demonstrates the principal characteristics of a Federation suburban dwelling in a fine setting.

Supported:	Not Supported:	Refer:	Signed:	/	01/11/2010

Data Co	llection Sheet				T84		
Name:	House & Stable						
	2 King St	5	Sandy Bay	Hobart			
Type:	Primary Industry, Agricultu	re Feature	Type:	House; Stable; Garden			
Use:	Residential, Habitation	Archit.	Style:	Victorian Italianate			
Walls:	Weatherboard		Roof:	Corrugated iron			
Floors:	1	Inte	egrity:	Intact			
Attic:	Basement:	Nominated By:					
Visual Relationships	established garden with		ing views to	ng of the house is set back from Kin and from the street. The Marsden S modern paling fence.			
Historical Relationship:	photographs. The house		ages with th	with the stable on Marsden St show e prominent King St wing built in the			
Description:	tion: A richly detailed late Victorian double-fronted weatherboard cottage with a hipped corrugated iron roof with gable projecting to the street and a bull-nosed verandah with timber posts and railing. There is a three faceted bay in the gabled wing surmounted by a decorative timber gable screen. To the rear is an earlier hip roofed wing with an external sandstock chimney. A weatherboard stable with a corrugated iron gable roof and a loft door is on the Marsden St boundary.						
STATEMENT	IS OF SIGNIFICANCE						
(a)-Historical:			(e)-Creative	e / Technical:			
historical and s agricultural lan	of cultural heritage significan sequential settlement of upp and use from its initial settlem ourb in the late nineteenth co	er Sandy Bay from ent to a popular					
(b)-Rarity:			(f)-Commu	nity:			
example of a n demonstrate a	of cultural heritage significan nid to late Victorian weather building type that was once largely intact condition enha	board stable able to widely spread and					
(c)-Research P	otential:		(g)-Associa	tion:			
(d)-Representa	ative of:						
the principal ch	s of cultural heritage signification naracteristics of mid-ninetee extended with the growth of puildings.	nth century rural					

Supported:	Not Supported:	Refer:	Signed:		01/11/2010

Cottage

27 King St Sandy Bay Hobart

Type: Residential, Habitation Feature Type: House

Use: Residential, Habitation Archit. Style: Victorian vernacular

Walls: Weatherboard Roof: Corrugated iron

Floors: 1 Integrity: Largely Intact

Attic: Basement: Nominated By:

Visual Relationships The cottage is located on a corner and, while set right up to both street frontages, has a modest profile. It does not address the street and was clearly erected prior to the current street alignment. There are clear uninhibited views to

and from the cottage.

Historical Relationship: Built in the early to mid nineteenth century the cottage is one of the earliest structures in the area, predating the current street configuration. It is likely to have been a worker's or artisan's residence, possibly related to a

neighbouring property such as Ashfield or Frederick Bell's Queen St farm house. It has seen several phases of

building.

Description: A small very early weatherboard cottage of several hip roofed wings. These include two pavilions parallel to Russell

St and a single pavilion parallel to King. There are enclosed verandahs at the front and rear and a skillion roofed addition to the south. The cottage has plain rendered brick chimneys, and rough weatherboard cladding.





# STATEMENTS OF SIGNIFICANCE

(a)-Historical:	(e)-Creative / Tech	nical

The cottage is of cultural heritage significance as a very early worker's residence.

(b)-Rarity: (f)-Community:

(c)-Research Potential: (g)-Association:

The cottage is of cultural heritage significance as it has the potential to yield information about early to mid-nineteenth century building techniques.

(d)-Representative of:

The house is of cultural heritage significance as it demonstrates the principal characteristics of a very modest early Victorian worker's cottage.

Supported:	Not Supported:	Refer:	Signed:		01/11/2010

Name:	Cottage

25 King St Sandy Bay Hobart

Type: Residential, Habitation Feature Type: House

Use: Residential, Habitation Archit. Style: Victorian vernacular

Walls: Weatherboard Roof: Corrugated iron

Floors: 1 Integrity: Altered

Attic: Basement: Nominated By:

Visual A small cottage set back from King St in a modern garden with a carport at the street frontage. The street presence is degraded by an infilled verandah. Skillion additions at the rear of the cottage descend a slope at the rear of the

property.

Historical Built in the mid to late nineteenth century the cottage is an early structure in the area. It is likely to have been a

Relationship: worker's or artisan's residence.

Description: A very small weatherboard cottage on a large allotment. It has a corrugated iron hipped roof with skillion to the rear

and later additions behind the skillion. There is an enclosed verandah at the front and a modern timber carport on

(g)-Association:

the street frontage.





### STATEMENTS OF SIGNIFICANCE

(a)-Historical:	(e)-Creative / Technical:
-----------------	---------------------------

The cottage is of cultural heritage significance as a very early worker's residence.

(b)-Rarity: (f)-Community:

(d)-Representative of:

(c)-Research Potential:

The cottage is of cultural heritage significance as it demonstrates the principal characteristics of a very modest early Victorian worker's cottage.

Supported:	Not Supported:	Refer:	Signed:		01/11/2010

Name:	Terrace

4-8 Ashfield St Sandy Bay Hobart

Type: Residential, Habitation Feature Type: House

Use: Residential, Habitation Archit. Style: Victorian Georgian

Walls: Weatherboard Roof: Corrugated iron

Floors: 2 Integrity: Intact

Attic: Basement: Nominated By:

Visual The terrace is located on the street edge of Ashfield St and has a very strong presence both to that street and to Stanley St which runs down the side. It is an integral part of the late nineteenth century streetscape of Ashfield St.

Historical Built in the late nineteenth century on land subdivided by landowner and chemist, Horace Watson. Relationship:

Description: A group of three two storey terrace houses with brick firewalls, verandahs upstairs and down, and shiplap weatherboards on the main street façade. There are cast iron railings to the upstairs verandahs and cast iron

brackets and friezes. Front doors have top and side lights and there are paired double hung sash windows on both levels. There are skillion roofed wings to the rear. A c1950 wrought iron fence on the Ashfield St boundary

completes the site.





# STATEMENTS OF SIGNIFICANCE

(a)-Historical: (e)-Creative / Techn	(e)-Creative / Technical:
--------------------------------------	---------------------------

The terrace is of cultural heritage significance as it demonstrates the development of Sandy Bay as popular residential suburb in the late nineteenth century.

(b)-Rarity: (f)-Community:

(c)-Research Potential: (g)-Association:

(d)-Representative of:

The terrace is of cultural heritage significance as it demonstrates the principal characteristics of a late Victorian terrace.

Supported:	Not Supported:	Refer:	Signed:	/	01/11/2010

Name:	Group
-------	-------

2-4 Stanley St Sandy Bay Hobart

Type: Residential, Habitation Feature Type: House

Use: Residential, Habitation Archit. Style: Victorian domestic

Walls: Weatherboard Roof: Corrugated iron

Floors: 1 Integrity: Intact

Attic: Basement: Nominated By:

Visual
Relationships
The group is located on the street edge of Stanley St. It descends the hill and has a strong presence to the street with views to the bowling club and across a small valley to the rear of properties on King St. It forms an integral part of the late nineteenth century streetscape of the area, and a particular unity with the conjoined houses opposite.

Historical Built in the late nineteenth century on land subdivided by landowner and chemist, Horace Watson. Relationship:

Description: A pair of small shiplap weatherboard cottages with a corrugated iron hip roof, front verandahs with timber posts and balustrades, paired double hung sash windows and top lights over the front doors. The houses are separated by a

brick firewall. Both have been extended at the rear.





### STATEMENTS OF SIGNIFICANCE

(a)-Historical:	(e)-Creative / Technical:
-----------------	---------------------------

The terrace is of cultural heritage significance as it demonstrates the development of workers' cottages in Upper Sandy Bay in the late nineteenth century.

(b)-Rarity: (f)-Community:

(c)-Research Potential: (g)-Association:

(d)-Representative of:

The group is of cultural heritage significance as it demonstrates the principal characteristics of late Victorian worker's cottages.

Supported:	Not Supported:	Refe	er:	Signed:		01/11/2010	٥

Name:	Group

3-5 Stanley St Sandy Bay Hobart

Type: Residential, Habitation Feature Type: House

Use: Residential, Habitation Archit. Style: Victorian domestic

Walls: Weatherboard Roof: Corrugated iron

Floors: 1 Integrity: Intact

Attic: Basement: Nominated By:

Visual
Relationships
The group is located on the street edge of Stanley St. It descends the hill and has a strong presence to the street with views to the bowling club and across a small valley to the rear of properties on King St. It forms an integral part of the late nineteenth century streetscape of the area, and a particular unity with the conjoined houses opposite.

Historical Built in the late nineteenth century on land subdivided by landowner and chemist, Horace Watson. Relationship:

Description: A pair of small shiplap weatherboard cottages with a corrugated iron hip roof, front verandahs with timber posts and balustrades, paired double hung sash windows and top lights over the front doors. A third freestanding cottage of

similar proportions and design completes the group. The conjoined cottages are separated by a brick firewall. All cottages have been extended. The freestanding cottage has had its verandah removed and has an intrusive late

(e)-Creative / Technical:

twentieth century brick fence to the street.





The group is of cultural heritage significance as it demonstrates the development of workers' cottages in Upper Sandy Bay in the late nineteenth century.

(b)-Rarity: (f)-Community:

(c)-Research Potential: (g)-Association:

(d)-Representative of:

(a)-Historical:

The group is of cultural heritage significance as it demonstrates the principal characteristics of late Victorian worker's cottages.

Supported:	Not Supported:	Refer:	Signed:	 01/11/2010

Name: House

74 King St Sandy Bay Hobart

Type: Residential, Habitation Feature Type: House

Use: Residential, Habitation Archit. Style: Victorian Georgian

Walls: Weatherboard Roof: Corrugated iron

Floors: 1 Integrity: Intact

Attic: Basement: Nominated By:

Visual The cottage is set back slightly from the street and is raised on piers. Views to and from the front of the house are unimpeded. The house is backed by late twentieth century brick flats which detract from its visual setting.

Historical A mid to late Victorian cottage reflecting the growth of Sandy Bay as a residential suburb in the second half of the nineteenth century.

Description: A plain double fronted single storey weatherboard building with a hipped corrugated iron roof and a verandah at the front supported by timber posts with plain brackets and a later timber railing. The cottage has double hung sash

windows and a toplight to the front door.





# STATEMENTS OF SIGNIFICANCE

(a)-Historical:	(e)-Creative / Technical:
-----------------	---------------------------

The house is of cultural heritage significance because it demonstrates the growth of Upper Sandy Bay as a residential district in the second half of the nineteenth century.

(b)-Rarity: (f)-Community:

(c)-Research Potential: (g)-Association:

(d)-Representative of:

The house is of cultural heritage significance as it demonstrates the principal characteristics of a mid to late Victorian cottage.

Supported:	Not Supported:	Refer:	Signed:			01/11/2010
------------	----------------	--------	---------	--	--	------------

Name: Ashfield Court

17 Margaret St Sandy Bay Hobart

Type: Residential, Habitation Feature Type: Flats

Use: Residential, Habitation Archit. Style: Late 20th Century International

Walls: Brick Roof: Concrete

Floors: 4 Integrity: Intact

Attic: Basement: Nominated By:

Visual Located adjacent to the historic Ashfield property at the end of Margaret St, Ashfield Court has a modest street presence, with just one end and part of the curved front curtain wall visible. The upper floors of the building have

sweeping views of the River Derwent. The curved façade is a metaphor for a ship.

Historical Relationship:

Designed by émigré Czech architect, Frank Stary, and built in 1960.

Description: A fine streamlined cubiform and curved four storey block of flats of brick with a flat concrete roof. There are concrete columns, iron railings to balconies and metal framed curtain walls. A penthouse was added to the roof by the builder.



# STATEMENTS OF SIGNIFICANCE

(a)-Historical:

Ashfield Court is of cultural heritage significance because it demonstrates the early stages of the broad scale walk-up apartment block construction which took place in Sandy Bay from the 1950s

(b)-Rarity:
(c)-Research Potential:

(d)-Representative of:

Ashfield Court is of cultural heritage significance because it demonstrates the principal characteristics of an apartment block built in the Late 20th Century Internationalist style

Status:



(e)-Creative / Technical:

Ashfield Court is of cultural heritage significance because it a fine and unusual example of a Late 20th Century Internationalist apartment block.

(f)-Community:

(g)-Association:

Supported:	Not Supported:	Refer:	Signed:	01/11/2010

Name:	Pepperco	rn Tree			
	10-12 outside	Margaret St	Sandy B	ay	Hobart
Type:	Transport	, Land	Feature Type:	Mature Tree	
Use:	Transport	, Land	Archit. Style:	Not applicable	
Walls:			Roof:		
Floors:			Integrity:	intact	
Attic:		Basement:	Nominated By:		
Visual elationships		I in the carriageway etscape.	of Margaret St adjacent to a he	ritage listed terrace,	the tree is a prominent feature
Historical Relationship:					
Description:	A matur	re and gnarled pepp	percorn tree growing in the carria	geway outside 10-12	Margaret St.

Attic:	☐ Basement: ☐ Nominated By:	
Visual Relationships	Located in the carriageway of Margaret St adj the streetscape.	jacent to a heritage listed terrace, the tree is a prominent feature of
Historical Relationship:		
Description:	A mature and gnarled peppercorn tree growing	g in the carriageway outside 10-12 Margaret St.
STATEMENT	S OF SIGNIFICANCE	
(a)-Historical:		(e)-Creative / Technical:
The peppercorn demonstrates e	tree is of cultural heritage significance because arlier landscaping and tree planting philosophies	it s.
(b)-Rarity:		(f)-Community:
(c)-Research Po	tential:	(g)-Association:
(d)-Representati	ive of:	
Status:		

Supported: Not Supported: Refer: Signed: 01/11/2010				
Supported: Not Supported: Refer: Signed: 01/11/2010				
Supported: Not Supported: Signed: 01/11/2010				 24/44/2242
	Supported: Not Supported:	Refer:	Signed:	 01/11/2010

Name:	Cottage

8 Grosvenor St Sandy Bay Hobart

Type: Residential, Habitation Feature Type: House

Use: Residential, Habitation Archit. Style: Victorian Georgian

Walls: Brick Roof: Corrugated iron

Floors: 1 Integrity: Intact

Attic: Basement: Nominated By:


Visual Located in a modern garden setting set back from a narrow early street the cottage has a strong views to and from the street.

Relationships the street

Historical An early Victorian cottage in Sandy Bay demonstrating the early land settlement patterns and suburbanisation. Relationship:

Description: A double fronted early Victorian single storey brick cottage with a corrugated iron hip roof and a later verandah with

timber posts and cast iron frieze. The cottage has twelve pane double hung sash windows, glass panels in the main entrance and a toplight to the door.



#### STATEMENTS OF SIGNIFICANCE

(a)-Historical:	(e)-Creative / Technical:
The cottage is of cultural heritage significance because it is an	

The cottage is of cultural heritage significance because it is an early brick cottage demonstrating early land settlement patterns and suburbanisation in the district.

(b)-Rarity: (f)-Community:

The cottage is of cultural heritage significance because it is a rare surviving example of an early Victorian brick cottage.

(c)-Research Potential: (g)-Association:

(d)-Representative of:

The cottage is of cultural heritage significance because it is a fine example of an early Victorian brick cottage.

Supported:	Not Supported:	Refer:	Signed:		01/11/2010	ı

Shop Name:

> 143 Sandy Bay Rd Sandy Bay Hobart

Trade and Commerce, Retail Shop Type: Feature Type:

Use: Trade and Commerce, Retail Archit. Style: Colonial Georgian

Brick Corrugated iron Walls: Roof:

Floors: Integrity: Façade altered substantially

Attic: Basement: Nominated By:

The nineteenth century form of the cottage is difficult to see from the street which is dominated by a mid twentieth Visual century concrete façade and plate glass shopfront windows. The early form of the structure is apparent in the roof Relationships visible from the rear and from the side wall and window visible down the side lane.

A colonial cottage used as a shop from at least the first years of the twentieth century when George Manterfield had Historical a saddlery business there. The cottage reflects the early stages of development along Sandy Bay Rd Relationship:

A very small early Victorian brick hipped cottage with three parallel corrugated iron hip roofed pavilions of Description: sandstock brick. There are two early twelve pane double hung sash windows on the side lane. The façade is a

modern concrete and plate glass shopfront with parapet concealing the original roof form.





### STATEMENTS OF SIGNIFICANCE

(a)-Historical:	(e)-Creative / Technic	cal:
-----------------	------------------------	------

The cottage is of cultural heritage significance because it is a very early brick cottage demonstrating the early stages of suburbanisation in the district.

(f)-Community: (b)-Rarity:

The cottage is of cultural heritage significance because it is a rare surviving example of a colonial brick cottage.

(g)-Association: (c)-Research Potential:

(d)-Representative of:

The building is of cultural heritage significance because it is a good example of a colonial brick cottage in Sandy Bay.

Supported:	Not Supported:	Refer:	Signed:	/	/	01/11/2010

Sho	p
	Sho

165-7 Sandy Bay Rd Sandy Bay Hobart

Type: Trade and Commerce, Retail Feature Type: Shop

Use: Trade and Commerce, Retail Archit. Style: Victorian Georgian

Walls: Rendered brick Roof: Corrugated iron

Floors: 2 Integrity: Façade altered completely

Attic: Basement: Nominated By:

Visual Set on the alignment of Sandy Bay Rd, the building has a mid to late twentieth century parapeted façade. Its earlier form is visible in the roofline and chimneys from the rear of the building.

Historical Relationship:

Description: A two storey rendered brick building with a hipped corrugated iron roof concealed behind a mid to late twentieth century parapet. From Sandy Bay Rd the building presents as a modern retail outlet with plate glass shopfront

windows. There are several accretions at the rear of one and two storeys.





**T95** 

#### STATEMENTS OF SIGNIFICANCE

(a)-Historical:	(e)-Creative / Technical:
-----------------	---------------------------

The shop is of cultural heritage significance because it demonstrates the early stages of development along the upper reaches of Sandy Bay Rd.

(b)-Rarity: (f)-Community:

(c)-Research Potential: (g)-Association:

(d)-Representative of:

The shop is of cultural heritage significance because it demonstrates the principal characteristics of a substantial Victorian commercial structure.

Supported:	Not Sup	oorted:	Refer:	Signed:		01/11/2010

Name:	Hillton
ranic.	

58 King St Sandy Bay Hobart

Type: Residential, Habitation Feature Type: House

Use: Residential, Habitation Archit. Style: Victorian Georgian

Walls: Weatherboard Roof: Corrugated iron

Floors: 1 Integrity: Intact

Attic: Basement: Nominated By:

Visual Relationships Hillton is set close to the road alignment on the edge of the commercial sector of King St. Views to and from the house from the street are slightly impeded by a paling fence. The house is very close to 56 King St and with the same setback forms an important element of the nineteenth century streetscape.

Historical A mid to late Victorian cottage reflecting the growth of Sandy Bay as a residential suburb in the second half of the Relationship:

Description: A very plain double fronted single storey weatherboard building with a hipped corrugated iron roof and an earlier hipped wing to the rear. An earlier bullnosed verandah at the front has been reduced to a porch with timber posts sheltering the front door. There is a toplight to the front door and early double hung sash windows.





### STATEMENTS OF SIGNIFICANCE

(a)-Historical:	(e)-Creative / Technical:
Hillton is of cultural heritage significance because it demonstrates the late 19th century suburban development in Upper Sandy Bay.	
(b)-Rarity:	(f)-Community:
(c)-Research Potential:	(g)-Association:

(d)-Representative of:

Hillton is of cultural heritage significance because it demonstrates the principal characteristics of a modest mid to late Victorian cottage.

Supported:	Not Sup	oorted:	Refer:	Signed:		01/11/2010

Name: Ecton

70 King St Sandy Bay Hobart

Type: Residential, Habitation Feature Type: House

Use: Residential, Habitation Archit. Style: Victorian Georgian

Walls: Brick Roof: Corrugated iron

Floors: 1 Integrity: Intact

Attic: Basement: Nominated By:

Visual The cottage is set behind a narrow garden fronted by a low rendered fence. Otherwise clear views to and from the house are slightly impeded by large shrubs at the corners.

Historical A mid nineteenth century brick cottage in Sandy Bay reflecting its early development as a residential suburb. Relationship:

Description: A well proportioned modest double fronted brick cottage with a hipped corrugated iron roof and a front verandah supported by timber posts and with c1950 iron railings. Side walls are rendered while there is a rendered skillion

and a gabled weatherboard wing at the rear. The front door features a semi-circular fanlight.





# STATEMENTS OF SIGNIFICANCE

(a)-Historical:	(e)-Creative / Technical:
-----------------	---------------------------

Ecton is of cultural heritage significance because it is an early cottage in the 19th century suburban development of Upper Sandy Bay.

(b)-Rarity: (f)-Community:

Ecton is of cultural heritage significance because it is a rare surviving example of an early Victorian brick cottage.

(c)-Research Potential: (g)-Association:

(d)-Representative of:

Ecton is of cultural heritage significance because it demonstrates the principal characteristics of a Victorian Georgian cottage.

Supported:	Not Supported:	Refer:	Signed:		 01/11/2010	

Name:	Cottage

103 King St Sandy Bay Hobart

Type: Residential, Habitation Feature Type: House

Use: Residential, Habitation Archit. Style: Victorian Georgian

Walls: Weatherboard Roof: Corrugated iron

Floors: 1 Integrity: Intact

Attic: Basement: Nominated By:

Visual Set back slightly from King St with a low stone fence and jasmine growing on the verandah obscuring the façade.

Relationships The cottage is separated from its neighbours by driveways at the side.

Historical A mid to late Victorian cottage reflecting the growth of Sandy Bay as a residential suburb in the second half of the Relationship:

Description: A plain double fronted single storey weatherboard building with a hipped corrugated iron roof and a partially

enclosed verandah at the front supported by timber posts with decorative brackets and a timber balustrade. The

cottage has double hung sash windows and a toplight to the front door.





#### STATEMENTS OF SIGNIFICANCE

(a)-Historical:	(e)-Creative / Technical:
-----------------	---------------------------

The cottage is of cultural heritage significance because it demonstrates the early stages of 19th century suburban development of Upper Sandy Bay.

(b)-Rarity: (f)-Community:

(c)-Research Potential: (g)-Association:

(d)-Representative of:

The cottage is of cultural heritage significance because it demonstrates the principal characteristics of a Victorian Georgian cottage.

Supported:	Not Supported:	Refe	er:	Signed:		01/11/2010	٥

Name: Miller Grove

111 King St Sandy Bay Hobart

Type: Residential, Habitation Feature Type: House; Garden

Use: Residential, Habitation Archit. Style: Federation Bungalow

Walls: Brick Roof: Tile

Floors: 1.5 Integrity: Intact

Attic: Basement: Nominated By:

Visual Miller Grove is set back slightly from the street with a plain garden at the front. Its presentation is partially defined by a modern picket fence based on contemporary designs.

Historical Built in the fi

Built in the first two decades of the twentieth century Miller Grove reflects the growing popularity of Sandy Bay as a

Relationship: residential suburb.

Description: A one and a half storey brick bungalow with a complex tile roof with hips and gables and terracotta ridge

ornamentation. The house has flying gables with timber skirts and brackets, a gable roofed dormer, bay windows a front verandah supported by massive roughcast masonry posts and stained glass in the front door. There is a

modern picket fence of contemporary styling to the street .





# STATEMENTS OF SIGNIFICANCE

(8	a)-Historical:	(e)-Creative / Technical:

Miller Grove is of cultural heritage significance because it demonstrates the growing popularity of Sandy Bay as a residential suburb in the early twentieth century. It also demonstrates changing domestic architectural philosophies and styles.

(b)-Rarity: (f)-Community:

(c)-Research Potential: (g)-Association:

(d)-Representative of:

Miller Grove is of cultural heritage significance because it demonstrates the principle characteristics of a Federation Bungalow in an appropriate garden setting.

Supported:	Not Supported:	Refer:	Signed:	/	01/11/2010

Name: Sunnyside

115 King St Sandy Bay Hobart

Type: Residential, Habitation Feature Type: House; Garden

Use: Residential, Habitation Archit. Style: Victorian Georgian

Walls: Weatherboard Roof: Corrugated iron

Floors: 1 Integrity: Intact

Attic: Basement: Nominated By:

Visual Sunnyside is set back slightly from the street on what was formerly a large block but which has subsequently been subdivided. It is set behind a modern picket fence but otherwise has unimpeded views to and from the street.

Historical Built in the mid to late nineteenth century the cottage reflects the rapid growth of Sandy Bay as a residential suburb. Relationship:

Description: A double fronted single storey weatherboard building with a hipped corrugated iron roof and a convex roofed verandah at the front supported by timber posts with decorative brackets. The cottage has double hung sash windows and a toplight to the front door. It has an established garden and a modern carport to the side.





## STATEMENTS OF SIGNIFICANCE

(a)-Historical:	(e)-Creative / Technical:

Sunnyside is of cultural heritage significance because it demonstrates the early stages of 19th century suburban development of Upper Sandy Bay.

(b)-Rarity: (f)-Community:

(c)-Research Potential: (g)-Association:

(d)-Representative of:

Sunnyside is of cultural heritage significance because it demonstrates the principal characteristics of a Victorian Georgian cottage in an established garden.

Supported:	Not Supported:	Refer:	Signed:			01/11/2010
------------	----------------	--------	---------	--	--	------------

Name: House

6 Greenlands Ave Sandy Bay Hobart

Type: Residential, Habitation Feature Type: House; Garden

Use: Residential, Habitation Archit. Style: Federation Bungalow

Walls: Weatherboard Roof: Corrugated iron

Floors: 1 Integrity: Intact

Attic: Basement: Nominated By:

Visual The house is set close to the street boundary and is largely obscured by modern trees and shrubs.

Relationships

Historical Built in the first two decades of the twentieth century after the subdivision of Greenlands Ave.

Relationship:

Description:

A fine early twentieth century weatherboard residence with hipped corrugated iron roof and gables projecting to the street and side. The house has roughcast chimneys and a return verandah with detailed decorative elements. Its

setting is affected by postwar shrubs on the street frontage and by a low postwar concrete fence.





## STATEMENTS OF SIGNIFICANCE

(a)-Historical: (e)-Creative / Technical:

The house is of cultural heritage significance because it demonstrates the growing popularity of Sandy Bay as a residential suburb in the early twentieth century. It also demonstrates changing domestic architectural philosophies and styles.

(b)-Rarity: (f)-Community:

(c)-Research Potential: (g)-Association:

(d)-Representative of:

The house is of cultural heritage significance because it demonstrates the principle characteristics of a Federation Bungalow in an appropriate garden setting.

Supported:	Not Supported:	Refer:	Signed:	 /	01/11/2010

Name:	Regent Street Bridge Abutments

cnr Regent St & Fitzroy Place Sandy Bay Hobart

Type: Transport, Land Feature Type: Abutments

Use: Transport, Land Archit. Style: Not applicable

Walls: Sandstone masonry Roof:

Floors: Integrity: Altered

Attic: Basement: Nominated By:

Visual Bridge abutments under the concrete bridge crossing Sandy Bay Rivulet at Regent St. The abutments can only be

Relationships viewed from the side of the rivulet.

Historical Plans show crossings of the Sandy Bay Rivulet at Regent St from at least 1858. Relationship:

Description: Stone abutments of an earlier bridge crossing at Regent St. The abutments are of coursed squared sandstone with

an edging of dressed stone. They are surrounded by later concrete abutments.





## STATEMENTS OF SIGNIFICANCE

(a)-Historical:	(e)-Creative / Technical:

The bridge abutments are of cultural heritage significance because they demonstrate the development of Regent St as a link to the increasingly popular residential area of Sandy Bay in the late nineteenth century.

(b)-Rarity: (f)-Community:

(c)-Research Potential: (g)-Association:

## (d)-Representative of:

The bridge abutments are of cultural heritage significance because they demonstrate the principle characteristics of nineteenth century bridge building technology.

Supported:	Not Supported:	Refer:	Signed:		01/11/2010

Hobart

Corrugated iron

Name:	Cottage	e and Barn
	1	Lincoln St

Walls:

Description:

Weatherboard

1 Lincoln St Sandy Bay

Type: Primary Industry, Agriculture Feature Type: House; Barn

Use: Residential, Habitation Archit. Style: Victorian Georgian

Floors: 1 Integrity: Largely Intact

Attic: Basement: Nominated By:

Visual The cottage is set back from Lincoln St and is mostly obscured by a twentieth century garden with an asphalt driveway and c1950 carport in front. The rear barn is only visible from the carpark of a block of flats in Regent St.

Historical Relationship: The cottage and barn are early Victorian structures in Upper Sandy Bay. They have been divided into three flats in the mid to late twentieth century.

A small double fronted weatherboard cottage with several wings. The front wing has a later Victorian verandah with timber posts and cast iron brackets. Its door has a narrow toplight while the windows have modern awning sashes. There is a paved driveway in front of the house leading to a c1950 carport. At the rear of the property there is a large gambrel roofed barn of brick and bluestone, covered in part by creepers.

Roof:





## STATEMENTS OF SIGNIFICANCE

(a)-Historical:	(e)-Creative / Technical:
-----------------	---------------------------

The house and barn are of cultural heritage significance because they demonstrate the early rural character and economy of Sandy Bay.

(b)-Rarity: (f)-Community:

The house and barn are of cultural heritage significance because they are rare surviving examples of an early Victorian farm in inner suburban Hobart.

(c)-Research Potential: (g)-Association:

(d)-Representative of:

The house and barn are of cultural heritage significance because they demonstrate the principal characteristics of early Victorian farm buildings.

Supported:	Not Support	ed:	Refer:	Signed:		01/11/2010

Name: House

30 Regent St Sandy Bay Hobart

Type: Residential, Habitation Feature Type: House

Use: Residential, Habitation Archit. Style: Victorian Georgian

Walls: Weatherboard Roof: Corrugated iron

Floors: 1.5 Integrity: Intact

Attic: Basement: Nominated By:

Visual Set back slightly from Regent St the residence is partially obscured from the street by a modern and intrusive paling fence. The house is on the same setback as neighbouring properties.

Historical A mid to late Victorian residence in Sandy Bay reflecting its growth as a popular residential suburb.

Relationship:

Description:

A double fronted one and a half storey weatherboard cottage with a hipped corrugated iron roof and a partially enclosed bullnosed verandah at the front. There is a skillion addition at the rear and a small dormer in the front. The

plain chimney is of sandstock bricks.





## STATEMENTS OF SIGNIFICANCE

(a)-Historical:	(e)-Creative / Technical:
-----------------	---------------------------

The cottage is of cultural heritage significance because it demonstrates the early stages of 19th century suburban development of Upper Sandy Bay.

(b)-Rarity: (f)-Community:

(c)-Research Potential: (g)-Association:

(d)-Representative of:

The cottage is of cultural heritage significance because it demonstrates the principal characteristics of a Victorian Georgian cottage.

Supported:	Not Supported:	Refer:	Signed:		 01/11/2010	

Name: Cottage

13 Lincoln St Sandy Bay Hobart

Type: Residential, Habitation Feature Type: House

Use: Residential, Habitation Archit. Style: Victorian vernacular

Walls: Weatherboard Roof: Corrugated iron

Floors: 1 Integrity: Altered

Attic: Basement: Nominated By:

Visual Located at the end of Lincoln St and set in a damp site below street level adjacent to the Sandy Bay Rivulet. Relationships Concrete and gravel carparking at the street in front of the cottage detracts from its street presence.

Historical Relationship:

Description: A plain, small weatherboard Victorian workers cottage with a hipped corrugated iron roof. The cottage has been

divided into two flats, each with a door and window to the street façade. There are small corrugated awnings over

the doors.





#### STATEMENTS OF SIGNIFICANCE

(a)-Historical:	(e)-Creative / Technical:
-----------------	---------------------------

The cottage is of cultural heritage significance because it demonstrates the rural character of 19th century Upper Sandy Bay.

(b)-Rarity: (f)-Community:

(c)-Research Potential: (g)-Association:

(d)-Representative of:

The cottage is of cultural heritage significance because it demonstrates the principal characteristics of a Victorian vernacular cottage.

Supported:	Not Supported:	Refer:	Signed:	/	01/11/2010

Name:	Derwentwater Cottage

431 Sandy Bay Rd Sandy Bay

Hobart

Type:

Residential, Habitation

Feature Type:

House; Garden

Use:

Residential, Habitation

Archit. Style:

Federation Queen Anne

Walls:

Brick

Roof:

Corrugated iron

Floors:

Basement:

Integrity:

Altered at rear

Visual Relationships

Attic:

Formerly on a large block with expansive views to and from the River Derwent, the house is now hemmed in and largely obscured by a block of flats on Sandy Bay Rd. Two storey additions at the rear further detract from the

setting. The house is located on a rise and has mature trees and shrubs to the front.


Historical Relationship: Built in the first decades of the twentieth century the house reflects the expansion of residential development along

Sandy Bay Rd after the introduction of tram services to Lower Sandy Bay.

Nominated By:

Description:

A single storey Federation brick residence with a hipped and gabled corrugated iron roof and bay windows. The gables project to the street and north and are linked by a partially enclosed return verandah with timber posts and frieze. The gables feature roughcast and timber decorative elements. There is a two storey brick addition at the rear and an established garden at the front. The house is now divided into flats and has a substantial concrete carparking concourse at the side.







## STATEMENTS OF SIGNIFICANCE

		ica	

The house is of cultural heritage significance because it demonstrates the growing popularity of Sandy Bay as a residential suburb in the early twentieth century. It also demonstrates changing domestic architectural philosophies and styles.

(b)-Rarity:	:
-------------	---

(f)-Community:

(e)-Creative / Technical:

(c)-Research Potential:

(g)-Association:

(d)-Representative of:

The house is of cultural heritage significance because it demonstrates the principle characteristics of a Federation Bungalow.

Supported:	Not Supported:	Refer:	Signed:		 01/11/2010	

Name: Jetty

435 opp Sandy Bay Rd Sandy Bay Hobart

Type: Transport, Marine Feature Type: Jetty; Boatshed

Use: Transport, Marine Archit. Style: Vernacular

Walls: Vertical board Roof: Corrugated iron

Floors: 1 Integrity: Intact

Attic: Basement: Nominated By:

Visual Located in the River Derwent south of Wrest Point casino, this small jetty is an important feature of the riverscape

Relationships along Sandy Bay Rd.

Historical Built by the 1930s the jetty is one of numerous jetties which formerly lined the River Derwent.

Relationship:
Description:

A small jetty with twin vertical board pavilions at its extremity. The pavilions have corrugated iron hip roofs and small four paned windows. There are further gable roofed dinghy hanging bays along the sides of the jetty and

around the pavilions. Access to the jetty is controlled by a locked mesh gate.





#### STATEMENTS OF SIGNIFICANCE

(a)-Historical: (e)-Creative / Technical:

The jetty is of cultural heritage significance as a remnant of the numerous jetties which formerly lined the river and contributed to Sandy Bay's riverine character.

(b)-Rarity: (f)-Community:

The jetty is of cultural heritage significance as it is a rare surviving example of the early twentieth century jetties which lined the River Derwent in Sandy Bay.

(c)-Research Potential: (g)-Association:

(d)-Representative of:

The jetty is of cultural heritage significance as it demonstrates the principal characteristics of a small early twentieth century private jetty in a fine setting.

Supported:	Not Supported:	Refer:	Signed:		 01/11/2010	I

Name: Garstang

> 46 Fisher Ave Sandy Bay Hobart

Residential, Habitation House; Garden; Hedge Type: Feature Type:

Residential, Habitation Use: Archit. Style: Federation Bungalow

Walls: Brick Corrugated iron Roof:

Floors: 1.5 Integrity: Intact

**✓** Attic: Basement: Nominated By:

Set on a rise above Fahan school with fine views to the south, the house has little street presence being obscured Visual by hawthorn hedges and an established garden.

Relationships

Lived in by Cicely Travers, of the Travers family who owned the adjacent Nateby dairy. Historical Relationship:

A one and a half storey residence of brick with a steep pitched gabled corrugated iron roof. Roughcast gables Description:

feature casement windows to upper level rooms. There is a large dormer to the Fahan elevation with arched French doors leading to a timber balcony. The ground floor features a verandah with timber posts and a corner bay.

The house is located in substantial and established gardens with a hawthorn hedge on the street boundary.





# STATEMENTS OF SIGNIFICANCE

(a)-Historical:	(e)-Creative / T	Γechnical

Garstang is of cultural heritage significance because it demonstrates the transformation of Sandy Bay from a rural district to a residential suburb in the twentieth century.

(b)-Rarity: (f)-Community:

(g)-Association: (c)-Research Potential:

(d)-Representative of:

Garstang is of cultural heritage significance because it demonstrates the principle characteristics of a substantial Federation Bungalow in an appropriate established garden setting.

Supported:	Not Supported:	Refer:	Signed:	 /	01/11/2010

Name:	House
maille.	110000

35 Derwent Water Ave Sandy Bay Hobart

Type: Residential, Habitation Feature Type: House; Garden

Use: Residential, Habitation Archit. Style: Inter War Old English

Walls: Brick Roof: Tile

Floors: 2 Integrity: Intact

Attic: Basement: Nominated By:

Visual A large house set well off the street in substantial and established gardens. The residence is difficult to see from Relationships the road and addresses water views to the east rather than the road alignment.

Historical The house was designed by well known Tasmanian architect, David Hartley Wilson, and built in 1937. Relationship:

Description: A substantial two storey brick residence with steep pitched tiled gable roofs, dormers, informal arrangement of casement windows, corbelled brickwork at the eave line. The house is located in a substantial established garden

and is a fine example of the Inter War Old English style.





## STATEMENTS OF SIGNIFICANCE

(a)-Historical: (e)-Creative / Technical:

The house is of cultural heritage significance because it demonstrates the growing popularity of Sandy Bay as a residential suburb in the twentieth century.

(b)-Rarity: (f)-Community:

(c)-Research Potential: (g)-Association:

The house is of cultural heritage significance because of its association with the well known twentieth century Tasmanian architect, David Hartley Wilson.

(d)-Representative of:

The house is of cultural heritage significance because it demonstrates the principle characteristics of a substantial Inter War Old English residence in a fine garden setting.

Supported:	Not Supported:	Refe	er:	Signed:		01/11/2010	٥

Name:	Frinton		

6 Ellington St Sandy Bay

Hobart

Type: Residential, Habitation Feature Type: House; Garden; ; ;

Use: Residential, Habitation Archit. Style: Inter War Georgian Revival

Walls: Rendered brick Roof: Tile

Floors: 2 Integrity: Intact

Attic: Basement: Nominated By:

Visual Relationships
Relationships
An imposing residence set above Sandy Bay Rd although obscured from it by intervening buildings. Frinton's main presence is from the River Derwent over which it has sweeping views. It is set in an established formal garden which enhances its setting.

which enhances its setting

Historical Built in 1932 as a 16 room house for Doug Jones, the youngest son of Sir Henry Jones. Relationship:

Description:

An imposing two storey rendered brick residence with a roof featuring several hipped pavilions of asbestos cement tiles. It has battered chimneys, casement windows with shutters, a portico over the entrance on Ellington St and a prominent Dutch style gable to the river elevation. The house is located in a fine established garden with a sweeping paved driveway. It is unusual in that the house formally addresses the river rather than the street frontage. The style is nonetheless imposing and picturesque at the same time.





## STATEMENTS OF SIGNIFICANCE

(a)-Historical:	(e)-Creative / Technical
-----------------	--------------------------

The house is of cultural heritage significance because it demonstrates the growing popularity of Sandy Bay as a residential suburb in the twentieth century.

(b)-Rarity:	(f)-Community:

(c)-Research Potential: (g)-Association:

(d)-Representative of:

The house is of cultural heritage significance because it demonstrates the principle characteristics of a substantial Inter War Georgian Revival residence in an appropriate established garden setting.

Supported: Not Supported: Refer: Signed: 01/1	11/2010

Data Co	llection	ı Sheet				T111	
Name:	Driveway						
	423	Sandy Bay Rd		Sandy Bay		Hobart	
Type:	Transport,	Land	Feature	Type:	Driveway		
Use:	Transport,	Land	Archit.	Style:	Not applicable		
Walls:				Roof:			
Floors:			Int	egrity:	Intact		
Attic:		Basement:	Nominated By:				
Visual Relationships		eway has minimal pı and trees.	resence to Sandy Bay	Rd. It is mar	ked by timber gates, a	paling fence and mature	
Historical Relationship:							
Description:	A long d near Sar	riveway with an aver ndy Bay Rd. There is	nue of mature exotic tre s a low paling fence wit	ees over a p th timber gat	aved and earth carriag	geway. There is c1960 carport dary.	
STATEMENT	MENTS OF SIGNIFICANCE						
(a)-Historical:				(e)-Creative	e / Technical:		
		heritage significand psophies and practic	e as it demonstrates es.				
(b)-Rarity:				(f)-Commu	nity:		
(c)-Research P	otential:			(g)-Associa	ation:		
(d)-Representa							
	aracteristic	heritage significances of a c1920 drivewa	e as it demonstrates ay with its mature				
Status:							

Supported:	Not Supported:	Refer:	Signed:	01/11/2010

Name:	House (former Stable)					
	46a	Fisher Ave	Sandy Bay	Hobart		
Type:	Primary Indu	ustry, Agriculture	Feature Type:	Stable; Garden; Hedge		
Use:	Residential,	Habitation	Archit. Style:	Vernacular		
Walls:	Weatherboa	ard	Roof:	Corrugated iron		
Floors:	1		Integrity:	Largely intact		
Attic:	✓ I	Basement:	Nominated By:			
Visual Relationships						
Historical Relationship:						

Description:

Formerly a stable this small weatherboard residence with a gabled corrugated iron roof. There are casement windows on the ground level and a loft door to the roof space. The rear of the residence is a skillion roofed wing. The residence is located in established gardens with a hawthorn hedge on the street boundary.



(e)-Creative / Technical:
(f)-Community:
(g)-Association:

Supported:	Not Supported:	Refer:	Signed:	 /	01/11/2010

Name:	Preana
-------	--------

487 Sandy Bay Rd Sandy Bay Hobart

Type: Residential, Habitation Feature Type: House

Use: Residential, Habitation Archit. Style: Inter War Georgian Revival

Walls: Rendered brick Roof: Corrugated iron

Floors: 1 Integrity: Intact

Attic: Basement: Nominated By:

Visual The house is set on a rise above Sandy Bay Rd, well back from the road behind a stone fence. It has an imposing street presence and has sweeping views of the River Derwent.

Historical Relationship:

Built in the interwar period the house reflects the growing popularity of Sandy Bay as a residential suburb.

Description: An imposing single storey rendered brick residence with a corrugated iron roof partially concealed by a parapet and a monumental verandah with concrete columns and parapet, and iron railing. There are bay windows to the

verandah, a circular drive and a stone fence to the road.





#### STATEMENTS OF SIGNIFICANCE

(a)-Historical: (e)-Creative / Technical:

The house is of cultural heritage significance because it demonstrates the growing popularity of Lower Sandy Bay as a residential suburb in the twentieth century.

(b)-Rarity: (f)-Community:

(c)-Research Potential: (g)-Association:

(d)-Representative of:

The house is of cultural heritage significance because it demonstrates the principle characteristics of a substantial Inter War Georgian Revival residence in an imposing setting.

Supported:	Not Supported:	Refer:	Signed:		

Name:	Jet Service Station	on (formerly Rive	rview Garage)
ivaille.	ool ool vioo olali	on (ioiinony i tivo	Trion Carago,

479 Sandy Bay Rd Sandy Bay Hobart

Type: Trade and Exchange, Commercial Feature Type: Service Station

Use: Trade and Exchange, Commercial Archit. Style: Inter War Functionalist

Walls: Brick Roof:

Floors: 2 Integrity: Largely intact

Attic: Basement: Nominated By:

Visual Located on a prominent street corner with its former views to the River Derwent now severed by a block of flats. Relationships The service station has been a prominent landmark on its site for over sixty years.

Historical Relationship:

Built as the Riverview Garage by E. Ohlson in 1935-6 and altered in 1937 the service station is the oldest petrol outlet still operating in Sandy Bay and probably one of the oldest purpose built service stations in Hobart. It demonstrates the growth in private vehicle ownership in Hobart in the prewar years, particularly in a well to do suburb such as Sandy Bay. The building's confident modern design sits well with the bright and progressive future

promised by the motor car.

Description: A fine two storey brick service station and residence with a flat roof concealed by a parapet. Functionalist in style with its curved façade and curved awning on concrete posts the service station has art deco decorative elements on the façade and pressed metal on the awning. Apart from a single storey shop addition the service station is

remarkably intact and is one of the earliest purpose built service stations still in use in Hobart.





# STATEMENTS OF SIGNIFICANCE

(a)-Historical: (e)-Creative / Technical:

The Jet Service Station is of cultural heritage significance because it is a very early purpose built petrol station in Hobart and is one of the oldest continuously operating stations in the city. It demonstrates the growth in popularity in the motor car in the interwar period.

(b)-Rarity: (f)-Community:

The Jet Service Station is of cultural heritage significance because it is a rare surviving purpose built interwar service station in Hobart.

(c)-Research Potential: (g)-Association:

(d)-Representative of:

The Jet Service Station is of cultural heritage significance because it demonstrates the principal characteristics of an interwar purpose built service station in the Functionalist style.

Supported: Not Supported: Refer: Signed: 01/1	11/2010

Name:	Stone Wall				
	1-3	Waimea Ave	Sandy Bay	н	obart
Type:	Residential,	, Habitation	Feature Type:	Wall	
Use:	Residential,	, Habitation	Archit. Style:	Not Applicable	
Walls:	Sandstone	masonry	Roof:		
Floors:			Integrity:		
Attic:		Basement:	Nominated By:		
Visual Relationships			cant allotment the wall is difficult to stock brick wall and hawthorn hedo		romantic visual appeal,
Historical Relationship:			former White Conduit Inn, built afte with either that public house or the		
Description:		of nineteenth cent e blocks and is larg	ury stone wall on the boundary bet	ween 1 and 3 Waimea Ave.	The wall is of squared



The wall is of cultural heritage significance because it demonstrates the principal characteristics of colonial sandstone

walls.
Status:

STATEMENTS OF SIGNIFICANCE	
(a)-Historical:	(e)-Creative / Technical:
The wall is of cultural heritage significance because it is a very early stone wall in Sandy Bay related to the first stages of settlement.	
(b)-Rarity:	(f)-Community:
The wall is of cultural heritage significance because is a rare surviving remnant of colonial stone walling in Sandy Bay.	
(c)-Research Potential:	(g)-Association:
The wall is of cultural heritage significance because it may yield information on colonial building techniques. There nay also be significant archaeological remains on the allotment.	
(d)-Representative of:	

Supported:	Not Supported:	Refer:	Signed:		 01/11/2010

Name:	Livingstone's	Dairy
10022201	•	•

61 Red Chapel Ave Sandy Bay Hobart

Primary Production, Agriculture House; Garden Type: Feature Type:

Residential, Habitation Use: Archit. Style: Federation Queen Anne

Weatherboard Corrugated iron Walls: Roof:

Floors: Integrity: Intact

Attic: Basement: Nominated By:

Set well back from Red Chapel Ave on an irregularly shaped block with an established garden. The house is on top Visual of the ridge and enjoys views to the River Derwent. It is obscured from the road by its gardens.

Relationships

Historical Relationship: The house was formerly part of the Livingstone family dairy, with most of the land subsequently subdivided for residential purposes. The Livingstone's were well known for their dairy in the first quarter of the twentieth century when a number of dairies operated in Sandy Bay, making their living by supplying Hobart's milk.

A single storey weatherboard cottage with a corrugated iron hipped and gabled roof. There is a bullnosed return Description: verandah between the gables, square bays with casement windows toplights, top and side lights to the main door

and pressed metal and timber screening in the gable. The house is located on an irregular block and has a fine

(g)-Association:

established garden.



# STATEMENTS OF SIGNIFICANCE

(a)-Historical:	(e)-Creative	/ Tr 1 1 .
(a)-Historical.	(e) (reative)	Lechnical

The house is of cultural heritage significance because it is a remnant of the late nineteenth/early twentieth century dairy industry in Sandy Bay.

(f)-Community: (b)-Rarity:

# (d)-Representative of:

(c)-Research Potential:

The house is of cultural heritage significance because it demonstrates the principal characteristics of an early twentieth century dairy farmhouse. The significance is enhanced by the garden setting and the irregular shaped allotment which reflects later subdivision.

Supported:	Not Supported:	Refer:	Signed:	/	/	01/11/2010

Data Co	llectio	n Sheet					T117
Name:	Child Ca	re Centre (foi	merly Friends' So	chool)			
	1	View St		S	andy Bay	Hoba	art
Type:	Educatio	n, School		Feature T	ype:	School	
Use:	Educatio	n, School		Archit. S	tyle:	Inter War Georgian Revival	
Walls:	Brick			F	Roof:	Corrugated iron	
Floors:	1			Integ	grity:	Largely Intact	
Attic:		Basement:	Nomina	ated By:			
Visual Relationships			ose to the street a trian lane to Grac		gh oblique	to it. It is on a rise above Grad	ce and York Sts and
Historical Relationship:	1925-6 School	on land purcused it until	hased from the G 1948, then the Ed	olf Links Estate lucation Departr	for 450 poi nent used i	or the Friends School, the stru unds. After Friends left the sit t as a correspondence school rently the site is a child care k	e in 1942 Mt Carmel until 1971 when the
Description:	heads main c The en building	are reinforced lassroom and try is recesse g is patterned	d concrete and that to one side of that ad with a projectin	e sills detailed be bay was an oping porch cover some the projecting at the same of the sa	orickwork. Toen arcaded upported one corners	d iron roof with metal roof ven There is a projecting bay to the d verandah now infilled to prov n ornate iron brackets. The gla simulating stone quoins. The s	front containing the vide another room. azing around the
STATEMENT	TS OF SIG	GNIFICANO	TE CE				
(a)-Historical:				(	e)-Creative	/ Technical:	
The school is o	cility for ov number of	er seventy ye	ificance as an impears. In particular institutions signifi	portant it has been	c)-Creative	/ Technical.	
(b)-Rarity:				<b>(</b> 1	f)-Commun	ity:	
						s of cultural heritage significar ing for several generations of	
(c)-Research P	otential:			(	g)-Associat	tion:	
				a E ii F	ssociation Bernard Wa mportant ec Friends Sch	is of cultural heritage significal with the significant twentieth of liker and for its association with ducational institutions in Hoba ool, Mt Carmel School, the Conservatorium of Music.	entury architect, h a number of rt. These include the
(d)-Representa	ative of:						
	the princip		ificance because stics of an interwa				
Status:							

01/11/2010 Signed: Supported: Not Supported: Refer:

Golf Links Clubhouse Name:

> View St Sandy Bay Hobart

Recreation House Type: Feature Type:

Residential, Habitation Use: Archit. Style: Federation

Weatherboard Corrugated iron Walls: Roof:

Floors: Integrity: Largely intact

Attic: Basement: Nominated By:

Located behind a high paling fence at the end of View St the building has little public presence. Its presentation to Visual Sandy Bay Rd reflects its construction 15 years prior to the construction of View St.

Relationships

The building was built in 1901 as the club house for the Sandy Bay golf links. It was used as a clubhouse for less Historical than 15 years before the links was sold for residential subdivision as the Golf Links Estate. It then became a private Relationship:

residence for many years.

A plain single storey weatherboard structure with a corrugated iron hipped roof. It has a partially enclosed verandah Description:

on two sides and various additions. It is set in an established garden and is enclosed by a paling fence.





## STATEMENTS OF SIGNIFICANCE

(a)-Historical:	(e)-Creative / Technical:
-----------------	---------------------------

The former clubhouse is of cultural heritage significance because it was the clubhouse for the Sandy Bay Golf Links, an important early twentieth century recreational facility which gave its name to a subsequent major subdivision now identified as a heritage precinct.

(b)-Rarity:	(f)-Community:
-------------	----------------

(g)-Association: (c)-Research Potential:

# (d)-Representative of:

The former clubhouse is of cultural heritage significance because it demonstrates the principal characteristics of an early twentieth century clubhouse.

Supported:	Not Supported:	Refer:	Signed:	01/11/2010

Name:	House
	32

View St

Sandy Bay

Hobart

Type: Residential, Habitation

Feature Type:

House; Garden

Use:

Residential, Habitation

Archit. Style:

Federation Bungalow

Walls: Brick

Roof:

Corrugated iron

Floors:

Basement:

Integrity:

Intact

Attic:

Basement: Nominated By:

Visual Relationships Set on a rise above the street from which it is concealed by an established garden.

Historical Relationship:

Built after the block was bought in the first sale following the subdivision of the Golf Links Estate in 1915.

Relationship:
Description:

A fine single storey brick bungalow with a hipped and gabled corrugated iron roof with a return verandah running between the gables. The verandah is supported by paired timber posts on brick piers and features timber frieze and balustrade and a flight of stone steps giving access to it. Windows are casement with toplights, there are square bays in the gabled wings. The property features a fine period garden.





# STATEMENTS OF SIGNIFICANCE

(a)	-п	isto	1102	11.
(~,				~

(e)-Creative / Technical:

The house is of cultural heritage significance because it is one of the first residences built after the subdivision of the Golf Links Estate and reflects a major growth in Sandy Bay's population and landscape character.

(b)-Rarity:

(f)-Community:

(c)-Research Potential:

(g)-Association:

(d)-Representative of:

The house is of cultural heritage significance because it demonstrates the principal characteristics of a Federation Bungalow in a fine garden setting.

Supported:	Not Supported:	Refer:	Signed:		01/11/2010

Name: McGuinness Dairy

50 Lord St Sandy Bay Hobart

Type: Primary Production, Agriculture Feature Type: House

Use: Residential, Habitation Archit. Style: Victorian Georgian

Walls: Brick Roof: Corrugated iron

Floors: 1.5 Integrity: Largely intact

Attic: Basement: Nominated By:

Visual Unusual in Lord St the house abuts the street alignment and addresses the side rather than the street. Its lack of setback and its presentation reflect its history as a pre-subdivision structure.

Historical The house was formerly a dairy leased from the Lord family by the McGuinness family from 1896.

Relationship:
Description:

A one and a half storey mid-Victorian brick dwelling with a gabled corrugated iron roof. There are chimneys at each end of the roof, a dormer, a later enclosed bullnosed verandah and a window in the upper gable. There is a c1950 concrete fence to the street with a mesh gate and a modern garage with a parapeted brick façade to the west.





#### STATEMENTS OF SIGNIFICANCE

(a)-Historical:	(e)-Creative / Technical:

The house is of cultural heritage significance because it is an early to mid-Victorian farm building.

(b)-Rarity: (f)-Community:

(c)-Research Potential: (g)-Association:

(d)-Representative of:

The house is of cultural heritage significance because it demonstrates the principal characteristics of an early to mid Victorian farm residence.

Supported:	Not Supported:	Refer:	Signed:		01/11/2010

Name: Water Stand Pipe

Lord St (outside 289 Sandy Bay Rd) Sandy Bay Hobart

Type: Services, Water supply and drainage Feature Type: Water stand pipe

Use: Services, Water supply and drainage Archit. Style: Not applicable

Walls: Roof:

Floors: Integrity: Intact

Attic: Basement: Nominated By:

Visual Located on the street edge of Lord St near the Sandy Bay Rd junction, the water stand pipe has a strong presence

Relationships to a leafy street.

Historical Once common around Hobart water stand pipes were use as water access points for water carriers, road water carts, steam rollers and fire tankers.

Description: A tall iron stand pipe with an iron tap at the top and an iron plinth at the base. There is a small interpretation sign on

the pipe.





# STATEMENTS OF SIGNIFICANCE

(a)-Historical: (e)-Creative / Technical:

The water stand pipe is of cultural heritage significance because it is an remnant of early twentieth century water supply infrastructure for domestic and firefighting use..

The water stand pipe is of cultural heritage significance because it demonstrates a high degree of technical achievement.

(b)-Rarity: (f)-Community:

The water stand pipe is of cultural heritage significance because it is a rare surviving example of early water supply technology.

(c)-Research Potential: (g)-Association:

(d)-Representative of:

The water stand pipe is of cultural heritage significance because it demonstrates the principal characteristics of early twentieth century water supply infrastructure.

Supported:	Not Supported:	Refer:	Signed:		01/11/2010

Naturally Natural Name:

> 16 Princes St Sandy Bay Hobart

Residential, Habitation Shop Type: Feature Type:

Use: Trade and commerce, Retail Archit. Style: Victorian Georgian

Weatherboard Corrugated iron Walls: Roof:

Floors: 1.5 Integrity: Intact

**✓** Attic: Basement: Nominated By:

Set on a sandstone terrace elevating it above the street level the building abuts the street boundary giving it a Visual strong street presence. It is a prominent and integral element of the nineteenth century streetscape. The expanse Relationships

of paved carpark at the rear detracts a little from the building's setting.

A mid to late Victorian structure demonstrating the growing popularity of Sandy Bay as a residential area in the late Historical nineteenth century.

Relationship:

A one and a half storey mid to late Victorian weatherboard structure with a corrugated iron gabled roof which has a Description: pair of dormers to the street. There is an enclosed bullnosed verandah to the street and barge boards to the gables

and dormers. There is a large expanse of paved carpark at the rear. The building is located on a coursed

sandstone terrace.





## STATEMENTS OF SIGNIFICANCE

(a)-Historical:	(e)-Creative / Technical:
-----------------	---------------------------

The building is of cultural heritage significance because it is a mid to late Victorian building forming part of an important nineteenth century streetscape and reflecting Victorian development patterns in Sandy Bay.

(f)-Community: (b)-Rarity:

(c)-Research Potential: (g)-Association:

(d)-Representative of:

The building is of cultural heritage significance because it demonstrates the principal characteristics of a mid to late Victorian structure.

Supported:	Not Supported:	Refer:	Signed:	/	01/11/2010

Name:	Tarantella (formerly Primitive Methodist Mission Hall)	)
ivaille.	rarantona (termeny i inimave incured and inicolori rian)	

16a Princes St Sandy Bay Hobart

Type: Place of Worship Feature Type: Restaurant

Use: Trade and Exchange, Commercial Archit. Style: Federation Freestyle

Walls: Brick Roof: Corrugated iron

Floors: 1 Integrity: Intact

Attic: Basement: Nominated By:

Visual Set on the Princes St road alignment the building has a strong street presence and is a prominent and integral element of the streetscape. Its siting near the Uniting Church enhances its heritage significance.

Historical Relationship: Formerly the mission hall attached to the 1904 Methodist church further up the street, the building is currently used as a restaurant.

Description: An imposing church hall with Art Nouveau and Gothic elements. It has flat headed windows on the side walls and pointed arch windows to the street with a porthole vent in the gable. The street gable is dominated by pilasters which extend above the roofline as gabled towers. There is also a single storey porch in the street facade.





#### STATEMENTS OF SIGNIFICANCE

(a)-Historical: (e)-Creative / Technical:

Tarantella is of cultural heritage significance because it is part of the early Methodist church infrastructure in Sandy Bay.

(b)-Rarity: (f)-Community:

Tarantella is of cultural heritage significance because it has

special meaning for the community from its history as a church hall.

(c)-Research Potential: (g)-Association:

(d)-Representative of:

Tarantella is of cultural heritage significance because it demonstrates the principal characteristics of an eclectically designed Federation church hall.

Supported:	Not Supported:	Refer:	Signed:	01/11/2010

Name:	Terrace
maine:	Terrace

1-3 Flinders St Sandy Bay Hobart

Type: Residential, Habitation Feature Type: House

Use: Residential, Habitation Archit. Style: Federation domestic

Walls: Weatherboard Roof: Corrugated iron

Floors: 1 Integrity: Intact

Attic: Basement: Nominated By:

Visual Set just below the street level and in a streetscape of humble early twentieth century dwellings, the cottages are only set back a short distance from the street. They are an integral part of the street. A gum tree in front of the

cottages is an intrusive element in the streetscape.

Historical Relationship:

A pair of early twentieth century worker's residences.

Description:

A pair of plain single storey weatherboard terraces with a hipped corrugated iron roof, front verandahs supported by timber posts and with timber railings, tour panelled timber doors with the upper panels in glass and with toplights, double hung sash windows and a brick firewall separated the cottages.

(g)-Association:





### STATEMENTS OF SIGNIFICANCE

(a)-Historical:	(e)-Creative / Technical:
-----------------	---------------------------

The terrace is of cultural heritage significance because it is a pair of early twentieth century worker's cottages.

(b)-Rarity: (f)-Community:

(d)-Representative of:

(c)-Research Potential:

The terrace is of cultural heritage significance because it demonstrates the principal characteristics of early twentieth century worker's cottages.

Supported:	Not Supported:	Refer:	Signed:	 /11/2010

Name: House

14 Duke St Sandy Bay Hobart

Type: Residential, Habitation Feature Type: House

Use: Residential, Habitation Archit. Style: Victorian Georgian

Walls: Brick Roof: Corrugated iron

Floors: 1 Integrity: Largely Intact

Attic: Basement: Nominated By:

Visual The house is set well back from Duke St and the façade is partially obscured by shrubs. It provides a mid

Relationships nineteenth century element in an otherwise early twentieth century streetscape.

Historical Relationship: An early to mid-Victorian cottage demonstrating the early suburbanisation of Sandy Bay. At the time the cottage was built the street was known as Reid St.

Description: A single storey double fronted brick mid-Victorian cottage with a hipped corrugated iron roof. There is a late-

Victorian verandah with timber posts, balustrade and frieze, and a bay under an added gable to the side. The house

is located on a large block and is set well back from the street.





#### STATEMENTS OF SIGNIFICANCE

(a)-Historical: (e)-Creative / Technical:

The house is of cultural heritage significance because it is an early brick cottage demonstrating the early stages of suburbanisation in Sandy Bay.

(b)-Rarity: (f)-Community:

The house is of cultural heritage significance because it is a rare surviving example of a brick Victorian Georgian cottage.

(c)-Research Potential: (g)-Association:

(d)-Representative of:

The house is of cultural heritage significance because it demonstrates the principal characteristics of a Victorian Georgian residence.

Supported: Not Supported: Refer: Signed: 01/1	11/2010

Name: House

24 Duke St Sandy Bay Hobart

Type: Residential, Habitation Feature Type: House

Use: Residential, Habitation Archit. Style: Victorian Georgian

Walls: Weatherboard Roof: Corrugated iron

Floors: 1.5 Integrity: Largely intact

Attic: Basement: Nominated By:

Visual The house is set well back from Duke St and the façade is partially obscured by shrubs. It provides a mid to late Victorian element to an otherwise early twentieth century streetscape.

•

Historical An mid to late Victorian cottage demonstrating the early suburbanisation of Sandy Bay. At the time the cottage was built the street was known as Reid St.

Description: A double fronted one and a half storey mid to late Victorian weatherboard cottage with a hipped corrugated iron roof, an enclosed verandah at the front, rendered corbelled chimneys and a later flat roofed dormer. The house is

set well back from the street and has a very modern filmsily built dome roofed gazebo near the street boundary.





#### STATEMENTS OF SIGNIFICANCE

(a)-Historical:	(e)-Creative / Technical:
-----------------	---------------------------

The house is of cultural heritage significance because it is a mid to late Victorian cottage demonstrating the early stages of suburbanisation in Sandy Bay.

(b)-Rarity: (f)-Community:

(c)-Research Potential: (g)-Association:

(d)-Representative of:

The cottage is of cultural heritage significance because it demonstrates the principal characteristics of a modest Victorian Georgian residence.

Supported:		Not Supported:	Refer:	Signed:		01/11/2010
------------	--	----------------	--------	---------	--	------------

**Baptist Church** Name:

> 239 Sandy Bay Rd Sandy Bay Hobart

Place of Worship Church Type: Feature Type:

Use: Place of Worship Archit. Style: **Federation Gothic** 

Brick Corrugated iron Walls: Roof:

Floors: Integrity: Intact

Attic: Basement: Nominated By:

The church is set a little back from Sandy Bay Rd with its street presence compromised by the adjacent c1930 Visual building on the corner of Princes St. From the front it presents a strong unified element to the streetscape. Relationships

Built in 1901 as St Matthias Anglican Church on the site of the former Queenborough School, the church was sold Historical to the Baptist Church in c1921 following the erection of St Peters Church in Grosvenor St. Relationship:

A turn of the century Gothic brick church with a gabled corrugated iron roof. It has a group of four stained glass Description: pointed arch windows topped by a rendered label mould. Similar label moulds surmount the doors to the two side wings. There is a pointed arch ventilator in the top of the gable and dentils to the gable parapet. The church has been extended significantly at the rear.





# STATEMENTS OF SIGNIFICANCE

(a)-Historical: (e)-Creative / Technical:

The church is of cultural heritage significance because it is the first Anglican and later Baptist church in Upper Sandy Bay.

(b)-Rarity:

(c)-Research Potential:

(d)-Representative of:

The church is of cultural heritage significance because it demonstrates the principal characteristics of a brick Federation church.

Status:

The church is of cultural heritage significance because it has special meaning for the community.

(g)-Association:

(f)-Community:

Supported:	Not Supported:	Refer:	Signed:	/		01/11/2010

Name:	House

241 Sandy Bay Rd Sandy Bay Hobart

Type: Residential, Habitation Feature Type: Shop

Use: Trade and Commerce, Retail Archit. Style: Victorian domestic

Walls: Weatherboard Roof: Corrugated iron

Floors: 1 Integrity: Altered

Attic: Basement: Nominated By:

Visual From the street the structure presents as an early twentieth century house turned into a shop with a minimal setback. It is an important part of the streetscape. The early to mid Victorian rear wing is very difficult to see from

the street, only being apparent from the plain chimneys.

Historical The rear wing appears to be a very early weatherboard cottage dating to the early development along Sandy Bay

Relationship: Rd

Description: From the street the structure presents as an early twentieth century weatherboard house with a corrugated iron hipped roof and gable projecting to the street, turned into a shop. The window in the gable has been replaced with a plate glass shop window. The rear wing is a weatherboard structure with a corrugated iron hipped roof, plain

sandstock chimneys with single corbels, and rough weatherboards fixed with hand cut nails.





# STATEMENTS OF SIGNIFICANCE

(a)-Historical:	(e)-Creative / Technical:

The shop is of cultural heritage significance because the rear wing is an early Victorian cottage demonstrating the early stages of suburbanisation in Sandy Bay.

(b)-Rarity: (f)-Community:

The shop is of cultural heritage significance because the rear wing is a rare surviving example of an early Victorian weatherboard cottage.

(c)-Research Potential: (g)-Association:

# (d)-Representative of:

The shop is of cultural heritage significance because the rear wing demonstrates the principal characteristics of an early Victorian weatherboard cottage, later incorporated into an early twentieth century domestic structure.

Supported:	Not Supported:	Refer:	Signed:	01/11/2010

Name:	Cottage
Name:	Conage

19 Princes St Sandy Bay Hobart

Type: Residential, Habitation Feature Type: House

Use: Residential, Habitation Archit. Style: Victorian Georgian

Walls: Weatherboard Roof: Corrugated iron

Floors: 1 Integrity: Largely intact

Attic: Basement: Nominated By:

Visual The cottage is set close to the street alignment behind a modern picket fence. It is an important part of the nineteenth century streetscape of this part of Princes St.

Historical The cottage appears to have been built during the early period of suburbanisation in Victorian Sandy Bay. Relationship:

Description: A small single storey beaded weatherboard cottage with an eaveless hipped corrugated iron roof. Chimneys are

rendered with single corbels. The cottage has been altered and is now flats with a porch cut into the façade. The western, early doorway is very small and windows are double hung sash. There are hip roofed weatherboard wings

to the rear.



# STATEMENTS OF SIGNIFICANCE

(a)-Historical: (e)-Creative / Technical:

The cottage is of cultural heritage significance because it demonstrates the early stages of suburbanisation in early Victorian Sandy Bay.

(b)-Rarity: (f)-Community:

The cottage is of cultural heritage significance because it is a rare surviving example of an early Victorian weatherboard cottage.

(c)-Research Potential: (g)-Association:

(d)-Representative of:

The cottage is of cultural heritage significance because it demonstrates the principal characteristics of an early Victorian Georgian weatherboard cottage.

Supported:	Not Supported:	Refer:	Signed:		 01/11/2010	

Cottage

Residential, Habitation

23

• •
Name:
Tunar
Type:
Use:
Walls:
Floors:
Attic:
Visual Relationships
Historical Relationship

Princes St Sandy Bay Hobart

Feature Type: House

Residential, Habitation Archit. Style: Victorian Georgian

Brick Roof: Corrugated iron

Floors: 1 Integrity: Intact

The cottage is set close to the street alignment behind a modern picket fence. It is an important part of the nineteenth century streetscape of this part of Princes St although the height of the fence reduces its street

presence

Historical The cottage appears to have been built during the early period of suburbanisation in Victorian Sandy Bay.

Description:

A modest double fronted brick cottage with a hipped corrugated iron roof, twelve pane double hung sash windows, a semi-circular fan over the entrance, stone sills and lintels and chimneys which have been heightened and

roughcast rendered.



### STATEMENTS OF SIGNIFICANCE

a)-Historical:	(e)-Creative / Technical:
a) Instancar.	(c) Creative / reclimear.

The cottage is of cultural heritage significance because it is an early Victorian brick cottage demonstrating the early stages of suburbanisation in Sandy Bay.

(b)-Rarity: (f)-Community:

The cottage is of cultural heritage significance because it is a rare surviving example of an early Victorian brick cottage.

(c)-Research Potential: (g)-Association:

(d)-Representative of:

The cottage is of cultural heritage significance because it demonstrates the principal characteristics of an early Victorian Georgian brick cottage.

Supported:	Not Supported:	Refer:	Signed:	/	/	01/11/2010

Name: Cottage

14 Grosvenor St Sandy Bay Hobart

Type: Residential, Habitation Feature Type: House

Use: Residential, Habitation Archit. Style: Victorian domestic

Walls: Weatherboard Roof: Corrugated iron

Floors: 1 Integrity: Intact

Attic: Basement: Nominated By:

Visual The cottage is in an elevated position close to the street alignment behind a modern picket fence. It is an important Part of the nineteenth century streetscape of Grosvenor St.

Historical The cottage appears to have been built during the early period of suburbanisation in Victorian Sandy Bay. Relationship:

Description: A modest mid Victorian double fronted weatherboard cottage with a gabled corrugated iron roof with a rear skillion.

The cottage has a later front verandah, partially enclosed, casement windows and a toplight to the six panelled front

door.





## STATEMENTS OF SIGNIFICANCE

(a)-Historical: (e)-Creative / Technical:

The cottage is of cultural heritage significance because it demonstrates the early stages of suburbanisation in Victorian Sandy Bay.

(b)-Rarity: (f)-Community:

The cottage is of cultural heritage significance because it is a rare surviving example of a modest Victorian worker's cottage.

(c)-Research Potential: (g)-Association:

(d)-Representative of:

The cottage is of cultural heritage significance because it demonstrates the principal characteristics of a modest Victorian worker's cottage.

Supported:	Not Sup	oorted:	Refer:	Signed:		01/11/2010

Data Co	llectio	n Sheet			T132
Name:	Bunning				
	30	Lord St	Sandy	Bay	Hobart
Type:	Resident	tial, Habitation	Feature Type:	Hou	se
Use:	Resident	tial, Habitation	Archit. Style:	Fede	eration Bungalow
Walls:	Brick		Roof:	Tile	
Floors:	1		Integrity:	Intac	et
Attic:		Basement:	Nominated By:		
Visual Relationships		ng is set close to the front path complete		war brick ar	nd iron fence. Two narrow poplars either side
Historical Relationship:		g was built in the fi sidential suburb.	rst decades of the twentieth cent	tury and ref	lects the rising popularity of Upper Sandy Bay
Description:	above feature windov	a square bay. A ve es stained glass top vs with leadlights a	randah along the front is suppor and sidelights, and three casen	ted by paire nent windov	ed tile roof and a gable projecting to the street ed timber posts. It shelters the entrance, which ws with toplights. The bay features casement ets and scalloped timber decoration. There is
TEMPAN.	FE OF SI	Chiercance			
TATEMEN	<b>FS OF SI</b>	GNIFICANCE			

# S

(a)-Historical:	(e)-Creative / Technical:
Bunning is of cultural heritage significance because it demonstrates the growing popularity of Upper Sandy Bay as a residential suburb in the first three decades of the twentieth century.	
(b)-Rarity:	(f)-Community:
(c)-Research Potential:	(g)-Association:
(d)-Representative of:	
Bunning is of cultural heritage significance because it demonstrates the principal characteristics of a Federation Bungalow.	

Supported:	Not Supported:	Refer:	Signed:		01/11/2010

Name: Princes Street School

Randall St Sandy Bay Hobart

Type: Education, Primary Feature Type: School

Use: Education, Primary Archit. Style: Federation Arts and Crafts

Walls: Brick Roof: Corrugated iron

Floors: Integrity: Largely Intact

Attic: Basement: Nominated By:

Visual The school is well sited in extensive grounds and has its main presentation to Randall St. It has sweeping lawns and mature shrubs on the Randall St frontage.

Historical Relationship:

Opened in 1922 to service a rising population of children resulting from the subdivision of the Golf Links Estate. The school reflects the changing demographics of the district and interwar educational architecture and philosophies.

Description:

A public school site comprising four main buildings: \*Main 1922 school building - a U-shaped block with parapets at the corners and the ends of wings, the parapets are formed by brick piers with gabled panels of rough cast between the brick piers and a rendered band at window sill height around the building. The axial former main entrance has now been infilled. The corrugated iron roof is topped with an octagonal turret. The rear of the building has been added to extensively with a major wing built around 1970-1980. The building is a good example of an inter war educational building. \*A 1934 classroom block of face brick with corrugated iron roof, timber windows and enclosed rear verandah. It has been extended in c1970 with a skillion. The front façade is marked by a prominent gable with the date inscribed in rendered detail. \* A c1970 administration block of face brick with a corrugated iron hipped roof and flat roofed verandah and c1970 kindergarten of face brick with steel framing and metal deck skillion roof are of no significance.



# STATEMENTS OF SIGNIFICANCE

(a)-Historical: (e)-Creative / Technical:

The school is of cultural heritage significance as it is the first major public school in Sandy Bay. It also demonstrates the changing demographics of Upper Sandy Bay following the subdivision of the Golf Links Estate and interwar educational philosophies.

(b)-Rarity:

(c)-Research Potential:

(d)-Representative of:

The school is of cultural heritage significance because it is a fine example of an interwar educational institution.

Status:

(f)-Community:

The school is of cultural heritage significance because it is likely to have special meaning for several generations of Sandy Bay residents who attended the school.

(g)-Association:

Supported:	Not Supported:	Refer:	Signed:		01/11/2010

use
١

111 Princes St Sandy Bay Hobart

Type: Residential, Habitation Feature Type: House

Use: Residential, Habitation Archit. Style: Federation Bungalow

Walls: Brick Roof: Corrugated iron

Floors: 2 Integrity: Intact

Attic: Basement: Nominated By:

Visual The house is set only a short distance back from the street behind a c1960s brick and iron fence. It is an imposing structure with a strong street presence and with sweeping 360 degree views.

Historical Built in the first decades of the twentieth century as Sandy Bay's popularity as a residential district increased. Relationship:

Description: An imposing two storey brick residence with a corrugated iron roof with several gabled wings. There are two parallel wings to the street, each with timber skirts and brackets. There is also an oriel window in the upper level, an arched

window at the lower and an arcaded entrance with paired timber posts on brick piers.





## STATEMENTS OF SIGNIFICANCE

(a)-Historical: (e)-Creative / Technical:

The house is of cultural heritage significance because it demonstrates the growing popularity of Upper Sandy Bay as a residential suburb in the first three decades of the twentieth century.

(b)-Rarity: (f)-Community:

(c)-Research Potential:(d)-Representative of:

The house is of cultural heritage significance because it demonstrates the principal characteristics of a Federation Bungalow.

Status:

(g)-Association:

Supported:	Not Supported:	Refer:	Signed:		01/11/2010

ottage

31 Parliament St Sandy Bay Hobart

Type: Residential, Habitation Feature Type: House

Use: Residential, Habitation Archit. Style: Victorian domestic

Walls: Weatherboard Roof: Corrugated iron

Floors: 1 Integrity: Largely intact

Attic: Basement: Nominated By:

Visual The cottage presents a modest profile to the street with the entrance facing up the hill rather than to the street. There is a low timber postwar fence to the street. The cottage is out of context with its neighbours and appears to

relate to King St or a larger former house.

Historical The cottage predates suburban subdivision of the street and may be related to an early farm.

Relationship:

Description:

A small double fronted weatherboard Victorian cottage with a gabled corrugated iron roof and a rear skillion. There is a partially infilled verandah with timber posts to the front and finials at the gable ends. The cottage is located on a

large block.





### STATEMENTS OF SIGNIFICANCE

(a)-Historical:	(e)-Creative / T	echnical
-----------------	------------------	----------

The cottage is of cultural heritage significance because it is an early to mid Victorian worker's cottage and it demonstrates the presuburban settlement pattern of Upper Sandy Bay.

(b)-Rarity: (f)-Community:

The cottage is of cultural heritage significance because it is a rare surviving example of a modest early to mid Victorian worker's cottage

(c)-Research Potential: (g)-Association:

(d)-Representative of:

The cottage is of cultural heritage significance because it demonstrates the principal characteristics of a Victorian worker's cottage

Supported:	Not Supported:	Refe	er:	Signed:		01/11/2010	٥

Data Co	llection	Sheet				T136
Name:	House					
	24	Parliament	t St	Sandy Ba	у	Hobart
Type:	Residential	, Habitation		Feature Type:	House	
Use:	Residential	, Habitation		Archit. Style:	Federation	
Walls:	Weatherbo	ard		Roof:	Corrugated iro	n
Floors:	1			Integrity:	Intact	
Attic:		Basement:		Nominated By:		
Visual Relationships	<b>-</b>	nt St where i				ion. It is located in the upper parts of It is fronted by an intrusive postwar
Historical Relationship:	Erected in residential		cades of	the twentieth century the house	e reflects the grow	rth of Sandy Bay as a popular
Description:	around 2 enclosed	three facete	ed bays (o orted by	only one remains) which forme	rly flanked the entr	oullnosed verandah which wraps rance. The verandah is partially e four panelled front door has frosted
			-		All has	



(e)-Creative / Technical:

# STATEMENTS OF SIGNIFICANCE

(a)-Historical:

The cottage is of cultural heritage significance because it demonstrates the growth of sandy Bay as a popular residential district in the early years of the twentieth century.	
(b)-Rarity:	(f)-Community:
(c)-Research Potential:	(g)-Association:
(d)-Representative of:	
The house is of cultural heritage significance because it demonstrates the principal characteristics of a Federation residence.	

Supported:	Not Supported:	Refer:	Signed:	/ /	01/11/2010

Name:	House
maille.	110000

22 Parliament St Sandy Bay Hobart

House; Garden Residential, Habitation Feature Type: Type:

Residential, Habitation Federation Arts and Crafts Use: Archit. Style:

Walls: Rendered Brick Roof: Asbestos cement shingles

Floors: Integrity: Extended sympathetically

Attic: Basement: Nominated By:

An imposing residence located in the upper reaches of Parliament St. It is set well back from the street in a garden Visual of lawns and exotic shrubs.

Relationships

Erected in the first decades of the twentieth century the house reflects the growth of the suburb as a popular Historical residential district. Lived in by Mr & Mrs Burn of Burns and Mart in Hobart. Relationship:

A large two storey rendered brick (roughcast) residence with a gabled roof of asbestos cement shingles and a Description: painted brick two storey extension to the north. The older wing has paired gables to the street with an oriel window

in one, tripled casement leadlight windows with toplights and roughcast battered chimneys





#### STATEMENTS OF SIGNIFICANCE

(a)-Historical:	(e)-Creative / Technical:
-----------------	---------------------------

The house is of cultural heritage significance because it demonstrates the growing popularity of Upper Sandy Bay as a residential suburb in the first three decades of the twentieth century.

(b)-Rarity: (f)-Community:

(g)-Association: (c)-Research Potential:

(d)-Representative of:

The house is of cultural heritage significance because it demonstrates the principal characteristics of a Federation Arts and Crafts residence.

Supported:	Not Supported:	Refer:	Signed:	 /	01/11/2010

Data Ca	.114: -	C1 t			Т120
Data Co	пестю	n Sneet			T138
Name:	Gare Loc	ch			
	548	Sandy Bay Rd	Sandy I	Зау	Hobart
Type:	Residenti	ial, Habitation	Feature Type:	House	
Use:	Residenti	ial, Habitation	Archit. Style:	Federation bungalow	
Walls:	Brick		Roof:	Corrugated iron	
Floors:	2	_	Integrity:	Largely Intact	
Attic:		Basement:	Nominated By:		
Visual Relationships			tly from Sandy Bay Rd although Derwent River over which it ha		a high rendered fence. Its
Historical Relationship:	McAula who rej plannin Womer Profess	y, who was from the ected intrinsic differe g. She was active in h's Suffrage Association McAulay was the	ce of Professor Alexander McAu prominent Butler family in Hob- ences between the sexes and a women's clubs and societies a tion. She was also a writer who foundation Professor of Mather ro-electric power in Tasmania	art, was an important Tasma dvocated education for girls, nd was the founding Preside contributed regularly to Tasr	anian feminist and suffragette sex education and family ent of the Tasmanian manian newspapers.
Description:	gables.		y brick residence with a gabled ome extensions, including a subry.		
STATEMENT		GNIFICANCE			
(a)-Historical:			(a) C**	eative / Technical:	
. ,			. ,		
(b)-Rarity:			(1) <b>-</b> Cor	nmunity:	

# $\mathbf{S}'$

(a) Historical.	(e) e
(b)-Rarity:	(f)-Co
(c)-Research Potential:	(g)-A
	Gare strong promi suffra McAu which
(d) Representative of:	

ssociation:

e Loch is of cultural heritage significance because of its no association with the McAulay family, in particular the ninent and important early twentieth century feminist and agette, Ida McAulay. This significance is reinforced by the ulay papers, Held in the Archives Office of Tasmania, the give great detail about this remarkable woman's life.

(u)·	-Ke	pre	sen	tau	٧e	oı.

Supported:	Not Supported:	Refer:	Signed:	/	01/11/2010

Name:	House
maille.	110000

117 King St Sandy Bay Hobart

Type: Residential, Habitation Feature Type: House; Garden

Use: Residential, Habitation Archit. Style: Inter War Georgian Revival

Walls: Stone Roof: Corrugated iron

Floors: 2 Integrity: Extended

Attic: Basement: Nominated By:

Visual The house is set well back from the street on an important corner. It is set in a large established garden and is difficult to see from the street.

Historical Relationship:

The bottom storey of the house was built in the mid to late nineteenth century while the upper floor was added in the first three decades of the twentieth century .

1

Description: A substantial two storey house of coursed sandstone on the bottom level and roughcast rendered brick on the upper. The house has a corrugated iron hipped roof with a single storey gabled wing to the King St frontage. There

are stone quoins on the lower level and verandahs to both levels on the Parliament St frontage. There are bay windows, shutters, double hung sash windows and top and side lights surrounding the four panel front door. The house is set in very large grounds with an established garden featuring mature trees.





# STATEMENTS OF SIGNIFICANCE

(a)-Historical: (e)-Creative / Technical:

The house is of cultural heritage significance because it is a substantial home built in two distinct periods in the nineteenth and twentieth century and is set in established gardens. It demonstrates the development of Sandy Bay as a popular residential suburb.

(b)-Rarity: (f)-Community:

(c)-Research Potential: (g)-Association:

(d)-Representative of:

The house is of cultural heritage significance because it in its extended form it demonstrates the principal characteristics of a substantial Inter War Georgian Revival residence in a fine garden setting.

Supported:	Not Sup	oorted:	Refer:	Signed:		01/11/2010

Name: House

40 Parliament St Sandy Bay Hobart

Type: Residential, Habitation Feature Type: House

Use: Residential, Habitation Archit. Style: Victorian Georgian

Walls: Weatherboard Roof: Corrugated iron

Floors: 1 Integrity: Intact

Attic: Basement: Nominated By:

Visual The house is set in a slightly elevated position close to the street alignment. Although exotic trees in the front slightly obscure the cottage it is an integral element in the streetscape.

Historical The Relationship:

Description:

The house was erected in the late Victorian period during the early stages of suburbanisation of Parliament St.

A modest single storey double fronted weatherboard cottage with a U-shaped corrugated iron hipped roof. The cottage has a verandah to the front with timber posts and balustrades, a toplight over the front door and a modern picket fence.





#### STATEMENTS OF SIGNIFICANCE

(a)-Historical:	(e)-Creative / Technical:
-----------------	---------------------------

The cottage is of cultural heritage significance because it is on eof the first houses built after the subdivision of Parliament Street in the late Victorian period.

(b)-Rarity: (f)-Community:

(c)-Research Potential: (g)-Association:

(d)-Representative of:

The cottage is of cultural heritage significance because it demonstrates the principal characteristics of a modest late Victorian Georgian cottage.

Supported:	Not Supported:	Refer:	Signed:			01/11/2010
------------	----------------	--------	---------	--	--	------------

Name:	Braithwaite's Bakery
Name:	Braithwaite's Bakery

42 Parliament St Sandy Bay Hobart

Type: Manufacturing and Processing, Other Feature Type: Bakery

Use: Residential, Habitation Archit. Style: Inter War Functionalist

Walls: Brick Roof: Corrugated iron

Floors: 2 Integrity: Largely Intact

Attic: Basement: Nominated By:

Visual A very prominent building forming a hard edge to two corners, the original shopfront has been infilled.

Relationships

Historical

Used as a bakery for many years with an oven still in situ in the rear wings and the current shopfront built in c1940.

Relationship: The bakery was operated by the Braithwaite family.

Description: The major street presence is of a c1940 two storey brick Functionalist shop with infilled shopfront and art deco

decorative detailing rendered over the door and the parapet. At the rear are a c1900 two storey weatherboard wing with a tin gabled roof and a single storey brick wing with a corrugated iron hipped roof. There are bread ovens in

(g)-Association:

the weatherboard wing.





# STATEMENTS OF SIGNIFICANCE

(a)-Historical: (e)-Creative / Technical:

The former bakery is of cultural heritage significance because it demonstrates early to mid twentieth century commercial patterns of corner stores and businesses serving highly localised communities.

(b)-Rarity: (f)-Community:

(c)-Research Potential:

(d)-Representative of:

The former bakery is of cultural heritage significance because it demonstrates the principal characteristics of a corner store and bakery which evolved over forty years to serve a highly localised community. The building remains highly recognisable as a former store.

Supported:	Not Supported:	Refer:	Signed:	01/11/2010

18 Powell St Sandy Bay Hobart

Residential, Habitation House Type: Feature Type:

Residential, Habitation Use: Archit. Style: Federation domestic

Weatherboard Corrugated iron Walls: Roof:

Floors: Integrity: Intact

Attic: Basement: Nominated By:

Located on the high side of a narrow late nineteenth century street, close to the street behind a modern picket Visual fence. The cottage is part of a group and is an integral part of the late nineteenth century streetscape of Powell St. Relationships This streetscape is identified as a heritage streetscape.

The cottage was built in the mid 1890s when Powell St was subdivided for modest workers housing. It is the most Historical intact example of a number of similar spec houses built in the street in the 1890s. The houses are 8-12 & 18-22. Relationship:

A modest double fronted single storey weatherboard cottage with a hipped corrugated iron roof and front verandah Description: supported by timber posts. The house features paired eave brackets and a rendered chimney. The group of which it

(g)-Association:

is a part, while modest, is slightly more detailed than the cottages on the opposite of the road.





### STATEMENTS OF SIGNIFICANCE

(a)-Historical:	(e)-Creative / Technical:
-----------------	---------------------------

The cottage is of cultural heritage significance because it is a Federation worker's cottage, built as a spec house in the c1895 Powell St subdivision. This type of subdivision is unusual in Sandy Bay.

(b)-Rarity: (f)-Community:

(d)-Representative of:

(c)-Research Potential:

The cottage is of cultural heritage significance because it demonstrates the principal characteristics of modest late nineteenth century worker's cottages.

Supported:	Not Supported:	Refer:	Signed:	/	01/11/2010

Duta Co	HELHON	Sheet					1145
Name:	House						
	71	Lord St		Sandy Ba	у	Hobart	
Type:	Residential	, Habitation	Fear	ture Type:	House		
Use:	Residential	, Habitation	Arc	chit. Style:	Federation Bun	ngalow	
Walls:	Brick			Roof:	Tile		
Floors:	1			Integrity:	Intact		
Attic:		Basement:	Nominated By:				
Visual Relationships			,		_	ge on the street bounda streetscape of this par	,
Historical Relationship:	The hous	e was built in c19	915 after the subdivisi	on of the Golf	Links Estate.		

Description:

A good example of a Federation Bungalow the house is a single storey brick dwelling with a tiled hip roof with flying gables projecting to the street and the side. There is a return verandah with timber posts, brackets and balustrades, three faceted bays in the gabled wings, timber gable brackets and pressed metal in the gables. Windows are double hung sash and there is roughcasting in the chimneys.





# STATEMENTS OF SIGNIFICANCE

(a)-Historical:	(e)-Creative / Technical:
The house is of cultural heritage significance because it is an early bungalow in the Golf Links Estate and demonstrates the rapid growth in Sandy Bay's suburbanisation reflected in the Golf Links Estate subdivision.	
(b)-Rarity:	(f)-Community:
(c)-Research Potential:	(g)-Association:
(d)-Representative of:	
The house is of cultural heritage significance because it	

The house is of cultural heritage significance because it demonstrates the principal characteristics of a Federation Bungalow and of the housing typical of the Golf Links Estate, Sandy Bay's largest subdivision.

Supported:	Not Supported:	Refer:	Signed:	/	/	01/11/2010

Name:	Former	shop

51 Duke St Sandy Bay Hobart

Type: Trade and Exchange, Retail Feature Type: Shop

Use: Residential, Habitation Archit. Style: Federation

Walls: Weatherboard Roof: Corrugated iron

Floors: 2 Integrity: Intact

Attic: Basement: Nominated By:

Visual The former shop abuts the street boundary and with its shop front intact presents as an early twentieth century shop. It is an important part of the early twentieth century streetscape of the neighbourhood.

Historical Relationship: The former shop (currently a residence) has been a sweet shop and a cobbler's shop in its history. It dates from a period when small local stores were common features of the suburban landscape, prior to the increased popularity and affordability of motor vehicles which led to the development of more regional shopping centres.

Description: A two storey weatherboard building with a hipped corrugated iron roof. The ground floor is a former shopfront with

one side retaining multi-pane shopfront windows featuring pressed metal spandrels and the other the glass entrance. There is an awning above the shopfront. Upper level double hung sash windows are flanked by shutters.





#### STATEMENTS OF SIGNIFICANCE

(a)-Historical:	(e)-Creative / Techn	nical

The former shop is of cultural heritage significance because it is an early local store in an early twentieth century street, demonstrating highly localised retail patterns.

(b)-Rarity: (f)-Community:

The former shop is of cultural heritage significance because it is a rare surviving example of an intact early twentieth century shopfront in a suburban area.

(c)-Research Potential: (g)-Association:

(d)-Representative of:

The former shop is of cultural heritage significance because it demonstrates the principal characteristics of an intact early twentieth century shopfront in a contemporary streetscape.

Supported:	Not Supported:	Refe	er:	Signed:		01/11/2010	٥

Name:	House
Name:	nouse

56 Duke St Sandy Bay Hobart

Residential, Habitation House Type: Feature Type:

Residential, Habitation Use: Archit. Style: Federation domestic

Walls: Weatherboard Corrugated iron Roof:

Floors: Integrity: Intact

Attic: Basement: Nominated By:

The house is set close to the street boundary in a slightly elevated position. It is behind a low picket fence and is an Visual imposing and important element in the early twentieth century streetscape of upper Duke St. Relationships

Historical Relationship: The house appears to have been built in c1910 and reflects the growing popularity of Sandy Bay as a residential suburb in the early twentieth century.

An unusual single storey weatherboard house with a corrugated iron roof featuring a pair of gables projecting to the Description:

street. There are finials, square bays in the flying gables and a gabled porch leading to a verandah and the front door between the gabled wings. The porch and verandah feature timber posts, balustrades and frieze. The house is

(g)-Association:

fronted by a low picket fence on the street boundary.



#### STATEMENTS OF SIGNIFICANCE

a)-Historical:	(e)-Creative / Technical:
----------------	---------------------------

The house is of cultural heritage significance because it demonstrates the growing popularity of Upper Sandy Bay as a residential area in the early twentieth century.

(b)-Rarity: (f)-Community:

(c)-Research Potential: (d)-Representative of:

The house is of cultural heritage significance because it demonstrates the principal characteristics of a modest yet unusually detailed residence which conforms to the Federation vocabulary.

Supported:	Not Supported:	Refer:	Signed:		 01/11/2010	

Name:	Telegraph	Pole

63 outside Duke St Sandy Bay Hobart

Type: Communications, Telephone/telegraph Feature Type: Telephone Pole

Use: Communications, Telephone/telegraph Archit. Style: Not Applicable

Walls: Oyster Bay Pine Roof:

Floors: Integrity: Largely Intact

Attic: Basement: Nominated By:

Visual The telegraph pole is located on the street edge of Duke St near the Parliament St intersection. It forms a coherent

Relationships part of the late early twentieth century streetscape.

Historical Oyster Bay pine (Callitris rhomboidea) telegraph poles were used in the early twentieth century as they were considered to be the longest lasting of Tasmania's timbers. By 1934 the scarcity of the timber had ensured that

Oyster Bay pine poles were no longer in use.

Description: A tapering Oyster Bay pine telegraph pole with mortised cutouts for three cross arms no longer in situ. The pole is

still in use as a telephone pole.





#### STATEMENTS OF SIGNIFICANCE

(a)-Historical:	(e)-Creative / Technical:
-----------------	---------------------------

The telegraph pole is of cultural heritage significance because it is an early telegraph pole demonstrating the expansion of telegraphic and telephone services in the early twentieth century which transformed suburban life. It also demonstrates the use of scarce Tasmanian timber species for industrial use.

(b)-Rarity: (f)-Community:

The telegraph pole is of cultural heritage significance because it is a rare surviving example of an early Oyster Bay pine telegraph pole.

(c)-Research Potential: (g)-Association:

(d)-Representative of:

Supported:	Not Supported:	Refer:	Signed:	/	01/11/2010

36 outside Parliament St Sandy Bay Hobart

Communications, Telephone/telegraph Telephone Pole Type: Feature Type:

Communications, Telephone/telegraph Use: Archit. Style: Not applicable

Walls: Oyster Bay Pine Roof:

Floors: Integrity: Intact

Attic: Basement: Nominated By:

The telegraph pole is located on the street edge of Parliament St near the Princes St intersection. It forms a Visual coherent part of the late nineteenth/early twentieth century streetscape.

Relationships

Oyster Bay pine (Callitris rhomboidea) telegraph poles were used in the early twentieth century as they were Historical considered to be the longest lasting of Tasmania's timbers. By 1934 the scarcity of the timber had ensured that Relationship:

Ovster Bay pine poles were no longer in use.

A tapering Oyster Bay pine telegraph pole with morticed cutouts for three cross arms no longer in situ. The pole is Description:

still in use as a telephone pole.





#### STATEMENTS OF SIGNIFICANCE

(a)-Historical:	(e)-Creative / Technical:
-----------------	---------------------------

The telegraph pole is of cultural heritage significance because it is an early telegraph pole demonstrating the expansion of telegraphic and telephone services in the early twentieth century which transformed suburban life. It also demonstrates the use of scarce Tasmanian timber species for industrial use.

(b)-Rarity:	(f)-Community:

The telegraph pole is of cultural heritage significance because it is a rare surviving example of an early Oyster Bay pine telegraph

(g)-Association: (c)-Research Potential:

(d)-Representative of:

Supported:	Not Supported:	Refer:	Signed:	/	01/11/2010

House Name:

> 45 Regent St Sandy Bay Hobart

Residential, Habitation House Type: Feature Type:

Use: Residential, Habitation Archit. Style: Victorian Georgian

Walls: Weatherboard Corrugated iron Roof:

Floors: 1.5 Integrity: Largely intact

**✓** Attic: Basement: Nominated By:

Set close to the Regent Street boundary behind a high picket fence and with a modern exotic shrub in the corner. Visual The house's location on modern Regent St is unsympathetic with its Victorian history.

Relationships

A mid-Victorian cottage built during the early phase of suburban development of Sandy Bay when Regent St was Historical still called Parliament St. It reflects the first stages of suburban development away from the strip along Sandy Bay Relationship:

Rd

A double fronted single storey mid Victorian weatherboard cottage with a corrugated iron hipped rood, later dormer Description:

and a front verandah. The cottage is set back behind a high picket fence.





#### STATEMENTS OF SIGNIFICANCE

(a)-Historical: (e)-Creative / Technical:

The cottage is of cultural heritage significance because it is an early dwelling along Regent St, demonstrating the early suburbanisation of the neighbourhood.

(b)-Rarity: (f)-Community:

The cottage is of cultural heritage significance because it is a rare surviving example of a mid-Victorian cottage.

(g)-Association: (c)-Research Potential:

(d)-Representative of:

The cottage is of cultural heritage significance because it demonstrates the principal characteristics of a Victorian Georgian cottage.

Supported: Not Supported: Refer: Signed: 01/1	11/2010

ottage

41 Regent St Sandy Bay Hobart

Type: Residential, Habitation Feature Type: House

Use: Residential, Habitation Archit. Style: Victorian domestic

Walls: Weatherboard Roof: Corrugated iron

Floors: 1 Integrity: Largely intact

Attic: Basement: Nominated By:

Visual The cottage is set back slightly from the street in a bare yard with a mesh fence on the street boundary. With an Relationships infilled verandah the setting does not do justice to the significance of the cottage.

Historical Relationship: The cottage was built by c1870 when Regent St was still called Parliament St. It reflects the first stages of suburban development away from the strip along Sandy Bay Rd.

Description: A modest double fronted single storey weatherboard cottage with a U-shaped hipped corrugated iron roof and an infilled Victorian verandah. Chimneys are rendered and the cottage is located in a bare front yard with a mesh front fence.





# STATEMENTS OF SIGNIFICANCE

(a)-Historical:	(e)-Creative / Technical:
-----------------	---------------------------

The cottage is of cultural heritage significance because it is an early dwelling along Regent St, demonstrating the early suburbanisation of the neighbourhood.

(b)-Rarity: (f)-Community:

The cottage is of cultural heritage significance because it is a rare surviving example of a mid-Victorian cottage.

(c)-Research Potential: (g)-Association:

(d)-Representative of:

The cottage is of cultural heritage significance because it demonstrates the principal characteristics of a modest Victorian Georgian cottage.

Supported:	Not Supported:	Refer:	Signed:	 	 01/11/2010

ottage

64 Regent St Sandy Bay Hobart

Residential, Habitation House Type: Feature Type:

Residential, Habitation Use: Archit. Style: Victorian Georgian

Walls: Weatherboard Corrugated iron Roof:

Floors: Integrity: Largely Intact

Attic: Basement: Nominated By:

The cottage is set back slightly from the street behind a modern picket fence. It is an important nineteenth century Visual element in a highly degraded street.

Relationships

The cottage was built by c1870 when Regent St was still called Parliament St. It reflects the first stages of suburban Historical development away from the strip along Sandy Bay Rd. Relationship:

A plain double fronted single storey weatherboard cottage with a U-shaped corrugated iron hip roof and a partially Description: enclosed front verandah. The structure was originally a two roomed cottage, of rough cut weatherboards, at the

front with the rear wings being added in the late nineteenth century.





#### STATEMENTS OF SIGNIFICANCE

(a)-Historical:	(e)-Creative / Technical:
-----------------	---------------------------

The cottage is of cultural heritage significance because it is an early dwelling along Regent St, demonstrating the early suburbanisation of the neighbourhood.

(f)-Community: (b)-Rarity:

The cottage is of cultural heritage significance because it is a rare surviving example of a mid-Victorian cottage.

(g)-Association: (c)-Research Potential:

(d)-Representative of:

The cottage is of cultural heritage significance because it demonstrates the principal characteristics of a Victorian Georgian cottage.

Supported:	Not Supported:	Refer:	Signed:		01/11/2010

Name:	House
maille.	110000

31 Regent St Sandy Bay Hobart

Type: Residential, Habitation Feature Type: House

Use: Residential, Habitation Archit. Style: Federation Queen Anne

Walls: Brick Roof: Corrugated iron

Floors: 1 Integrity: Intact

Attic: Basement: Nominated By:

Visual Set back slightly from the street behind a c1950 brick and iron fence and an established postwar garden, the house Relationships has a strong street presence in an otherwise degraded streetscape.

icelationships

Historical Relationship:

Description:

An unusual single storey brick house with a corrugated iron hip roof featuring a gable with arched windows

projecting to the street. There is a corner bay and a bullnosed verandah with timber posts and brackets. The unusual aspect of the house is the large bay which takes up the entire street projecting gable. The tall chimneys

The house was built in the early twentieth century during the second phase of major suburban development in the

have rendered mouldings.

Regent St area.





#### STATEMENTS OF SIGNIFICANCE

(a)-Historical: (e)-Creative / Technical:

The house has cultural heritage significance because it demonstrates the early twentieth century phase of suburban development in the Regent St area.

(b)-Rarity: (f)-Community:

(c)-Research Potential: (g)-Association:

(d)-Representative of:

The house has cultural heritage significance because it demonstrates the principal characteristics of a Federation Queen Anne house.

Supported:	Not Supported:	Refer:	Signed:		 01/11/2010	

Name:	Bonnv
Name:	DOMIN

3 Pillinger St Dynnyrne Hobart

Type: Residential, Habitation Feature Type: House

Use: Residential, Habitation Archit. Style: Federation Bungalow

Walls: Weatherboard Roof: Corrugated iron

Floors: 1 Integrity: Intact

Attic: Basement: Nominated By:

Visual The house is set back from the street in an elevated position. Its strong street presence is degraded by a modern double garage at street level.

Historical Relationship:

The house was built in the early twentieth century and reflects the suburban growth of upper Sandy Bay in the first

nship: decades of the century.

Description: A highly detailed single storey weatherboard residence on a brick base. It has a corrugated iron hipped roof and gables projecting to the street and the side. A return verandah with paired timber posts, timber balustrade, frieze and latticework joins the gables. There is a square bay projecting to 45 degrees at the corner of the house with a

gable to the verandah in front of the bay. There is also a square bay to the street elevation with tripled double hung sash windows featuring leaded toplights. The property includes an intrusive modern double garage at the street

level.





## STATEMENTS OF SIGNIFICANCE

(a)-Historical: (e)-Creative / Technical:

The house is of cultural heritage significance as it demonstrates the growth in popularity of Upper Sandy Bay and Dynnyrne as a residential suburb in the early twentieth century.

(b)-Rarity: (f)-Community:

(c)-Research Potential: (g)-Association:

(d)-Representative of:

The house is of cultural heritage significance as it a fine example of a picturesque Federation Bungalow.

Supported:	Not Supported:	Refer:	Signed:	/	01/11/2010

Name:	The Deane	ry		
	9	Pillinger St	Dynnyrne	Hobart
Type:	Residential,	, Habitation	Feature Type:	House; Garden
Use:	Residential,	, Habitation	Archit. Style:	Federation Queen Anne
Walls:	Brick		Roof:	Corrugated iron
Floors:	2		Integrity:	Intact
Attic:		Basement:	Nominated By:	
Visual Relationships		e is set well back f hich features nume		tion. It is largely obscured from the street by a large

Relationship: Description:

Historical

A substantial two storey brick house with a corrugated iron hip roof with a gable projecting to the street. It has a two storey bay and verandahs to both levels with the upper verandah enclosed. There are roughcast elements in the gable and in spandrels in the bays. The house is set in very large gardens featuring mature trees and shrubs.





STATEMENTS OF SIGNIFICANCE	
(a)-Historical:	(e)-Creative / Technical:
The house is of cultural heritage significance as it demonstrates the popularity of upper Sandy Bay and Dynnyrne as a residential suburb in the first decades of the twentieth century.	
(b)-Rarity:	(f)-Community:
(c)-Research Potential:	(g)-Association:
(d)-Representative of:	

The house is of cultural heritage significance as it demonstrates the principal characteristics of a Federation Queen Anne residence in a large garden setting.

Supported:	Not Supported:	Refe	er:	Signed:		01/11/2010	٥

Name:	Cottage
ivame:	Collage

20 Pillinger St Dynnyrne Hobart

Type: Residential, Habitation Feature Type: House

Use: Residential, Habitation Archit. Style: Victorian domestic

Walls: Weatherboard Roof: Corrugated iron

Floors: 1 Integrity: Intact

Attic: Basement: Nominated By:

Visual The cottage is set very close to the street behind a picket fence. It has a strong street presence and is an important Part of a heritage streetscape.

Historical Relationship:

The cottage has been built in two stages with the Victorian northern hipped wing extended in the early twentieth century by a gabled wing. The house demonstrates the growth in popularity of upper Sandy Bay and Dynnyrne as a residential suburb in the late Victorian period with the subdivision of Pillinger St (then Dynnyrne St).

residential suburb in the late victorian period with the subdivision of Pillinger St (then Dynnyme St).

Description: A modest L-shaped single storey weatherboard cottage built in two stages. The first stage is a small late Victorian hip roof wing with a central chimney, minimal eaves and double hung sash windows. This wing previously faced away from the street with the entrance on the northern façade. The door was removed to the street façade when the gabled wing was added in the early twentieth century. The gabled wing features a decorative timber screen and a pair of double hung sash windows. The door has a top light and is sheltered by small porch supported by timber posts. There is a low picket fence on the street boundary.



#### STATEMENTS OF SIGNIFICANCE

(a)-Historical:	(e)-Creative / Technical:
-----------------	---------------------------

The cottage is of cultural heritage significance as it is an early cottage in Pillinger Street and in its fabric demonstrates two stages of suburban development. It also demonstrates the practice of extending older dwellings to meet contemporary needs and design fashions.

(b)-Rarity: (f)-Community:

The house is of cultural heritage significance as it contains a rare surviving example of a Victorian worker's cottage.

(c)-Research Potential: (g)-Association:

The house is of cultural heritage significance as it demonstrates the process of extending and altering existing dwellings to meet later accommodation needs and fashions.

#### (d)-Representative of:

The house is of cultural heritage significance as it demonstrates the principal characteristics of a late Victorian cottage extended in the Federation period to meet accommodation needs and contemporary fashions.

Supported:	Not Support	ed:	Refer:	Signed:		01/11/2010

Name:	House
inallie.	110000

30 Pillinger St Dynnyrne Hobart

Type: Residential, Habitation Feature Type: House; Garden

Use: Residential, Habitation Archit. Style: Federation Queen Anne

Walls: Brick Roof: Corrugated iron

Floors: 2 Integrity: Intact

Attic: Basement: Nominated By:

Visual The house is set back slightly from the street behind a tall paling fence and an established garden. It is a dominant residence in the streetscape of upper Pillinger St.

Historical Relationship:

The house was built in the first decades of the twentieth century and demonstrates the growing popularity of Upper Sandy Bay and Dynnyrne as a residential suburb.

Description: A very fine picturesque two storey brick residence with a corrugated iron gabled roof featuring a widow's walk. The house is on a stone base and has a half timbered effect in the upper level. There is a two storey bay with casement

windows and a tall, narrow chimney. The lower floor verandah angles out at 45 degrees at the corner and is roofed by corrugated iron The main five panelled timber door is at this corner. The verandah is well detailed with timber posts, brackets and balustrades. There is a large decorative arch in the southern façade. The house is set in a

good established garden and has a tall paling fence on the street boundary.





# STATEMENTS OF SIGNIFICANCE

(a)-Historical: (e)-Creative / Technical:

The house is of cultural heritage significance as it demonstrates the growth in popularity of Upper Sandy Bay and Dynnyrne as a residential suburb in the early twentieth century.

(b)-Rarity: (f)-Community:

(c)-Research Potential:(d)-Representative of:

The house is of cultural heritage significance as it a fine example of a picturesque Federation Queen Anne house set in a good garden.

Status:

(g)-Association:

Supported:	Not Supported:	Refer:	Signed:	 /	01/11/2010

Name:	House

106 King St Dynnyrne Hobart

Type: Residential, Habitation Feature Type: House

Use: Residential, Habitation Archit. Style: Federation Bungalow

Walls: Brick Roof: Corrugated iron

Floors: 1 Integrity: Intact

Attic: Basement: Nominated By:

Visual Setback very slightly from King St behind a picket fence the house is part of a small group of similar residences and forms an integral part of the streetscape.

Historical Relationship:

The house was built in the first decades of the twentieth century and demonstrates the residential development of upper King St during that period.

Description: A fine single storey brick bungalow with a hipped corrugated iron roof with gables projecting to the street and the north. A partially enclosed return verandah runs between the gables and features timber posts and brackets. The

four panel front door is flanked by top and side lights. There is pressed metal and timber screening in the gables and a square bay below the flying gable which addresses the street. There are rough cast elements to the

(g)-Association:

chimneys.





# STATEMENTS OF SIGNIFICANCE

(a)-Historical:	(e)-Creative / Techn
(a)-1118t011ca1.	(e)-Cleative / lec

The house is of cultural heritage significance as it demonstrates the growth in popularity of Upper Sandy Bay and Dynnyrne as a residential suburb in the early twentieth century.

(b)-Rarity: (f)-Community:

(c)-Research Potential:

(d)-Representative of:

The house is of cultural heritage significance as it demonstrates the principal characteristics of a Federation Bungalow.

Supported: Not Supported: Refer: Signed: 01/1	11/2010

104 King St Dynnyrne Hobart

Type: Residential, Habitation Feature Type: House

Use: Residential, Habitation Archit. Style: Federation Bungalow

Walls: Brick Roof: Corrugated iron

Floors: 1 Integrity: Intact

Attic: Basement: Nominated By:

Visual Setback very slightly from King St behind a low brick fence the house is part of a small group of similar residences and forms an integral part of the streetscape.

Historical Relationship: The house was built in the first decades of the twentieth century and demonstrates the residential development of upper King St during that period.

Description: A fine single storey brick bungalow with a corrugated iron hipped roof featuring large roof planes and gables projecting to the street and north. There is a partially enclosed return verandah between the gables, supported by timber posts on stone piers. There is bay with casement windows and toplights in the street gable and a bay with a shingled skirt to the verandah.





# STATEMENTS OF SIGNIFICANCE

(a)-Historical:	(e)-Creative / Technical:
The house is of cultural heritage significance as it demonstrates the growth in popularity of Upper Sandy Bay and Dynnyrne as a residential suburb in the early twentieth century.	
(b)-Rarity:	(f)-Community:
(c)-Research Potential:	(g)-Association:

(d)-Representative of:

The house is of cultural heritage significance as it demonstrates the principal characteristics of a Federation Bungalow.

Supported:	Not Supported:	Refe	er:	Signed:		01/11/2010	٥

Name:	House

108 King St Dynnyrne Hobart

Residential, Habitation House; Garden Type: Feature Type:

Use: Residential, Habitation Archit. Style: **Federation Bungalow** 

Walls: Brick Corrugated iron Roof:

Floors: Integrity: Intact

Attic: Basement: Nominated By:

Setback slightly from King St behind a low stone fence and garden the house is part of a small group of similar Visual residences and forms an integral part of the streetscape. Relationships

The house was built in the first decades of the twentieth century and demonstrates the residential development of Historical upper King St during that period. Relationship:

A fine brick bungalow with a hipped corrugated iron roof featuring large roof planes and gables to the street and Description: north. The gables feature pressed metal and timber screens and timber brackets. The street gable has an arched window head and a stone string course. A return verandah supported by timber posts on low stone piers runs between the gables and shelters a bay and an entrance featuring stained glass door and top and side lights. There is a postwar stone and iron fence on the street boundary and a late twentieth century front garden.





# STATEMENTS OF SIGNIFICANCE

(a)-Historical:	(e)-Creative / Technical:

The house is of cultural heritage significance as it demonstrates the growth in popularity of Upper Sandy Bay and Dynnyrne as a residential suburb in the early twentieth century.

(f)-Community: (b)-Rarity:

(c)-Research Potential:

(d)-Representative of: The house is of cultural heritage significance as it demonstrates

the principal characteristics of a Federation Bungalow.	
Status:	

Supported:	Not Supported:	Refer:	Signed:	/	/	01/11/2010

(g)-Association:

Data Co	llection	Sheet					T159
Name:	Stretton Cr	oft					
	6	Proctors R	d		Dynnyrne		Hobart
Type:	Residential	, Habitation			Feature Type:	House; Mature tree	
Use:	Residential	, Habitation			Archit. Style:	Federation Bungalow	
Walls:	Brick				Roof:	Corrugated iron	
Floors:	1				Integrity:	Intact	
Attic:		Basement:		Nominated	By:		
Visual Relationships				ctors Rd with the river in the		the front garden, the hou	se has a low profile to the
Historical Relationship:		e was built i ctors Rd dui			f the twentieth century	y and demonstrates the r	esidential development of
Description:		•		•		0 0	projecting to the street and

street and estone piers and sheltering an entrance with stained glass panels. The three battered roughcast chimneys are features with terracotta pots and tile decorative elements. The upper portion of the gable is roughcast and there is a rendered art nouveau panel bearing the property's name in the lower portion. There is a verandah at the side and rear. A curved

(e)-Creative / Technical:

brick path leads through an established garden and past a large palm tree to the street.



The house is of cultural heritage significance as it demonstrates

the principal characteristics of a Federation Bungalow.



# STATEMENTS OF SIGNIFICANCE

(a)-Historical:

The house is of cultural heritage significance as it demonstrates the growth in popularity of Upper Sandy Bay and Dynnyrne as a residential suburb in the early twentieth century.	
(b)-Rarity:	(f)-Community:
(c)-Research Potential:	(g)-Association:
(d)-Representative of:	

Supported:	Not Supported:	Refer:	Signed:	01/11/2010

98 King St Dynnyrne Hobart

Residential, Habitation House; Garden; Mature trees Type: Feature Type:

Residential, Habitation Federation Arts and Crafts Use: Archit. Style:

Walls: Brick Tile Roof:

Floors: Integrity: Intact

Attic: Basement: Nominated By:

Set back from the street in a large established garden with mature trees the house has a reduced presence to the Visual street. Relationships

Historical Relationship: The house was built in the first decades of the twentieth century and demonstrates the growing popularity of upper King St as a residential district during that period.

A large two storey brick house, roughcast in the upper level, with a gabled tile roof featuring several gabled wings. Description:

There are timber screens in the gables, arched windows, timber skirts to sunrooms and a single storey brick addition to the west. The house has bay windows with stained glass toplights and stained glass in the main

entrance. There are paved paths and a large mature palm tree in the garden.





#### STATEMENTS OF SIGNIFICANCE

(a)-Historical: (e)-Creative / Technical:

The house is of cultural heritage significance as it demonstrates the growth in popularity of Upper Sandy Bay and Dynnyrne as a residential suburb in the twentieth century.

(b)-Rarity: (f)-Community:

(d)-Representative of:

(g)-Association: (c)-Research Potential:

The house is of cultural heritage significance as it demonstrates the principal characteristics of a substantial Federation Arts and Crafts residence in an appropriate garden setting.

Supported: Not Supported: Refer: Signed: 01/1	11/2010

Name:	Cranbrook
-------	-----------

45 Proctors Rd Dynnyrne Hobart

Residential, Habitation House Type: Feature Type:

Inter War California Bungalow Use: Residential, Habitation Archit. Style:

Brick Corrugated iron Walls: Roof:

Floors: Integrity: Intact

Attic: Basement: Nominated By:

Set back from the street in an elevated position with a lawn and garden partially obscuring views to and from the Visual residence. Relationships

Historical

Built in the interwar years when the middle reaches of Proctors Rd were developed as a residential area.

Relationship: Description:

A fine single storey brick bungalow with a corrugated iron hip roof featuring a prominent gable to the street. The gable features a rectangular ventilator in a scalloped timber skirt. Concrete steps lead to a verandah below the gable. The verandah is supported by timber posts on brick piers and features fine timber detailing with brackets and a frieze and gable brackets. Casement windows have reinforced concrete lintels and stained glass top lights. The art nouveau front door has stained a glass top light and a fine curved glass panel with stained glass elements. There is a square bay with an awning roof and casements featuring stained glass toplights. There is a lawn and established garden in front of the house.





(a)-Historical:

The house is of cultural heritage significance as it demonstrates the growth in popularity of Upper Sandy Bay and Dynnyrne as a residential suburb in the interwar period.

(b)-Rarity:

(c)-Research Potential:

(d)-Representative of:

The house is of cultural heritage significance as it demonstrates the principal characteristics of a brick Inter War California Bungalow.

Status:

(f)-Community:

(e)-Creative / Technical:

(g)-Association:

Supported:	Not Supported:	Refer:	Signed:	/		01/11/2010

Name:	Bayswater (	Corner	Post

320 below Sandy Bay Rd Sandy Bay Hobart

Type: Residential, Other Feature Type: Boundary post

Use: Residential, Other Archit. Style: Not applicable

Walls: Sandstone Roof:

Floors: Integrity: Intact

Attic: Basement: Nominated By:

Visual Relationships The corner post is located on the street edge adjacent to a brick gas pumphouse on the edge of the public reserve at the entrance to Marieville Esplanade. The post is strongly related to identical posts and wrought iron gates at

300 Sandy Bay Rd although they are visually severed from them.

Historical The corner post marked the corner of John Lord's Bayswater. Other posts and wrought iron gates are still extant at

Relationship: the entrance to 300 Sandy Bay Rd

Description: A fine tall ashlar sandstone corner post with a stone plinth and capital. The post stands in isolation from its related

fence elements.





#### STATEMENTS OF SIGNIFICANCE

(a)-Historical:	(e)-Creative / Technical:
-----------------	---------------------------

The post is of cultural heritage significance as it demonstrates the changing residential development patterns along Sandy Bay Rd.

(b)-Rarity: (f)-Community:

The post is of cultural heritage significance as it is a rare surviving example of a late Victorian stone fence post.

(c)-Research Potential: (g)-Association:

(d)-Representative of:

The house is of cultural heritage significance as it demonstrates the principal characteristics of a Victorian boundary post for a major residence.

Supported:	Not Supported:	Refer:	Signed:		 01/11/2010	I

**Data Collection Sheet** T163 Gas Pumphouse Name: 320 below Sandy Bay Rd Sandy Bay Hobart Pump house Services, Gas Feature Type: Type: Services, Gas Federation Use: Archit. Style: Walls: **Brick** Roof: Tile Floors: Integrity: Intact Basement: Attic: Nominated By: Set on the street edge in the corner of a park and partially obscured by exotic shrubs. It has a strong visual Visual relationship with the adjacent Bayswater corner post. Relationships Hobart had reticulated gas as early as 1857. The introduction of domestic gas appliances in the 1880s popularised Historical the fuel just as Sandy Bay experienced a building boom. 1920s plans show that pipes were laid under footpaths. Relationship: The small brick pumphouse is a material reminder of this phase. There has been no reticulated gas in Hobart since A very small brick gas pumphouse with a tiled gable roof, a timber finial, plain timber barge boards and stone sills Description: and lintels.



demonstrates the principal characteristics of a Federation gas



#### STATEMENTS OF SIGNIFICANCE

pumphouse. Status:

(a)-Historical:	(e)-Creative / Technical:
The pumphouse is of cultural heritage significance as it demonstrates the reticulation of gas to domestic users in Sandy Bay until the 1970s.	
(b)-Rarity:	(f)-Community:
(c)-Research Potential:	(g)-Association:
(d)-Representative of:	
The pumphouse is of cultural heritage significance as it	

Supported:	Not Supported:	Refer:	Signed:	 /	01/11/2010

Name:	Bayswater

1 Sayer Cres Sandy Bay Hobart

Type: Residential, Habitation Feature Type: House; Gates

Use: Residential, Habitation Archit. Style: Victorian Italianate

Walls: Brick Roof: Slate

Floors: 2 Integrity: Extended

Attic: Basement: Nominated By:

Visual
Relationships
The house is set well back from the street an is partially obscured by hedges and shrubs. The visual setting of the house is severely compromised by a large paved carpark at the front and the two storey extension at the side.

Important elements of the original property such as the boundary posts and gates are now off site.

Historical Built for John Lord in 1889 the property was subdivided in 1918 and the house later into flats. Relationship:

Description: A fine two storey Victorian Italianate brick residence on a stone base with a hipped slate roof featuring paired eave brackets. There is a two storey bay to the front with a rendered string course between the storeys. A bullnosed return verandah has partially been enclosed on both levels. The verandah encompasses a turret on the eastern side. Chimneys are tall and narrow with roughcast upper thirds and terracotta pots. There is a very unsympathetic c1960 two storey addition to the west and a very unsympathetic asphalt carpark in front. The property entrance on Sayer Cres has a very fine pair of timber gates with fine gateposts. These possibly date to the 1918 subdivision.

The residence is structurally intact although in need of maintenance.





#### STATEMENTS OF SIGNIFICANCE

(a)-Historical:	(e)-Creative / Technical:
The house is of cultural heritage significance as it demonstrates the late nineteenth century popularity of Sandy Bay Rd as a	
residential area for wealthy Hobartians.	

(b)-Rarity: (f)-Community:

(c)-Research Potential: (g)-Association:

(d)-Representative of:

The house is of cultural heritage significance as it demonstrates the principal characteristics of a fine Victorian Italianate mansion.

Supported:	Not Support	ed:	Refer:	Signed:		01/11/2010

Name:	House
	30
Type:	Residenti
**	Desident

View St

Sandy Bay

Hobart

al, Habitation

Feature Type:

House;

Use:

Residential, Habitation

Basement:

Archit. Style:

**Federation Bungalow** 

Brick Walls:

Roof:

Floors:

Integrity:

Nominated By:

Intact

Tile

Visual Relationships

Attic:

Located on a prominent corner site the house is in an elevated position and has unimpeded views to and from it. It is an important part of the c1915-25 streetscape.

Historical

Built as one of the early houses of the Golf Links Estate subdivision after the first sale in 1915.

Relationship: Description:

A fine single storey brick bungalow with a tiled hip roof featuring gables projecting to both street elevations a corner gable at 45 degrees. Gables have timber skirts and brackets with square bay windows below. The bays feature casement windows with stained glass toplights. There is a fine return verandah with brick balustrade and round concrete posts and a corner bay under the corner gable. Concrete steps lead from a corner gate via a curved concrete path to the verandah. There is a keyhole window with stained glass and stained glass in the front door and its top and side lights.





## STATEMENTS OF SIGNIFICANCE

/ \	TT		1
(a)	)-Hist	orica	I:

(e)-Creative / Technical:

The house is of cultural heritage significance as it one of the first houses built in the Golf Links Estate, the largest residential subdivision in Sandy Bay.

(b)-Rarity:

(f)-Community:

(c)-Research Potential:

(g)-Association:

(d)-Representative of:

The house is of cultural heritage significance as it is an outstanding example of a Federation Bungalow.

Supported:	Not Supported:	Refer:	Signed:		 01/11/2010	

Name:	Elverton
-------	----------

14 Dresden St Sandy Bay Hobart

Residential, Habitation House Type: Feature Type:

Use: Residential, Habitation Archit. Style: Victorian Italianate

Rendered brick Slate Walls: Roof:

Floors: Integrity: Intact

Attic: Basement: Nominated By:

Set back from the street behind a high fence Elverton has little street presence. It addresses the River Derwent, Visual over which it has sweeping views, rather than the street. Relationships

Built in 1892 by former Hobart mayor, Daniel Freeman and later sold in 1908 to the Sisters of the Good Shepherd Historical who used it for accommodation associated with the nearby Mt St Canice convent. Elverton is now owned by the Relationship:

current Lord Mayor, John Freeman.

A large rambling single storey Victorian residence of painted and rendered brick with a slate roof featuring a two Description: major hipped wings and several other hipped and gabled wings. The house has tall rendered chimneys with richly moulded corbels, double hung sash windows and a verandah along the river frontage. There are bay windows at

the front and rear. The house is set in large grounds and has a high rendered fence to the street.





#### STATEMENTS OF SIGNIFICANCE

(0	)-Historical:	(e)-Creative / T	'achnical.
(a	i)-mistoricar.	(e)-Creative / 1	ecnnicai:

Elverton is of cultural heritage significance as it demonstrates the growing popularity of Lower Sandy Bay as a residential district for wealthy Hobartians in the late nineteenth century.

(f)-Community: (b)-Rarity:

(g)-Association: (c)-Research Potential:

(d)-Representative of:

The house is of cultural heritage significance as it demonstrates the principal characteristics of a Victorian Italianate residence..

Supported:	Not Supported:	Refer:	Signed:	/	01/11/2010

ttag	e
tta	аg

28 Margaret St Sandy Bay Hobart

Residential, Habitation House Type: Feature Type:

Residential, Habitation Use: Archit. Style: Victorian Regency

Walls: Rendered brick Roof: Corrugated iron

Floors: Integrity: Intact

Attic: Basement: Nominated By:

Located opposite Ashfield and tucked away in a secluded corner with a narrow frontage, the house has little street Visual presence.

Relationships

The cottage appears to have erected in the mid-nineteenth century and is likely to be related to Ashfield. Historical Relationship:

A small single storey rendered brick cottage with restrained detailing. It has a corrugated iron hipped roof featuring Description: a hipped wing projecting to the street. There are stone quoins, early double hung sash windows, a later verandah

with timber posts and iron brackets. The windows have stone sills and architraves with carved ornamentation.





#### STATEMENTS OF SIGNIFICANCE

(a)-Historical:	(e)-Creative / Technical:
-----------------	---------------------------

The house is of cultural heritage significance as it is an early Victorian cottage, probably related to the Ashfield estate.

(f)-Community: (b)-Rarity:

The house is of cultural heritage significance as it rare surviving example of an early Victorian rendered brick cottage..

(g)-Association: (c)-Research Potential:

(d)-Representative of:

The house is of cultural heritage significance as it demonstrates the principal characteristics of a Victorian Regency cottage.

Supported:	Not Supported:	Refer:	Signed:	/	01/11/2010

Name:	Mayfair	Veterinary	Clinic

2 Russell St Sandy Bay Hobart

Type: Residential, Habitation Feature Type: Veterinary clinic

Use: Health Services, Veterinary Archit. Style: Federation Bungalow

Walls: Brick Roof: Corrugated iron

Floors: 1 Integrity: Largely intact

Attic: Basement: Nominated By:

Visual Set close to the street boundary in a slightly elevated position the house has a strong presence to the street.

Relationships

Historical

The house was built in the first quarter of the twentieth century and demonstrates the growing popularity of Upper

Relationship: Sandy Bay as a residential suburb.

Description: A single storey brick bungalow with a corrugated iron hipped roof featuring a corner gable and rafters exposed in

the eaves. There is a return verandah supported by timber posts on brick pillars. There is also a square bay with fine windows featuring decorative arch glazing bars and stained glass panels, and a door at the corner of the

verandah at 45 degrees to the façade. The door has top and side lights.





#### STATEMENTS OF SIGNIFICANCE

(a)-Historical:	(e)-Creative / Technical:
-----------------	---------------------------

The house is of cultural heritage significance as it demonstrates the early twentieth century growth in popularity of Upper Sandy Bay as a residential suburb.

(b)-Rarity: (f)-Community:

(c)-Research Potential: (g)-Association:

(d)-Representative of:

The house is of cultural heritage significance as it demonstrates the principal characteristics of a Federation Bungalow.

Supported:	Not Supported:	Refer:	Signed:	/	01/11/2010

Name: Bridge Abutment

cnr Quayle St and Marieville Esp Sandy Bay Hobart

Type: Transport, Land routes Feature Type: Bridge abutments

Use: Transport, Land routes Archit. Style: Not applicable

Walls: Sandstone masonry Roof:

Floors: Integrity: Intact

Attic: Basement: Nominated By:

Visual Located below the pedestrian bridge across Sandy Bay Rivulet at the end of Marieville Esp. The abutments are

Relationships easily visible.

Historical The abutments relate to the nineteenth century road bridge across Sandy Bay Rivulet.

Relationship:

Description:

Coursed sandstone abutments on both sides of the Sandy Bay Rivulet with a later concrete abutment above them.





#### STATEMENTS OF SIGNIFICANCE

(a)-Historical: (e)-Creative / Technical:

The abutments are of cultural heritage significance as they are the abutments of a nineteenth century road bridge across Sandy Bay Rivulet and demonstrate an earlier phase of the rivulet crossing.

(b)-Rarity: (f)-Community:

The abutments are of cultural heritage significance as they are rare surviving nineteenth century bridge abutments.

(c)-Research Potential: (g)-Association:

(d)-Representative of:

The abutments are of cultural heritage significance as they demonstrate the principal characteristics of nineteenth century sandstone bridge abutments.

Supported:	Not Supported:	Refer:	Signed:	 /	01/11/2010

Name:	Closeburn	(formerly	Lampton)	)

8 Braeside Ave Sandy Bay Hobart

Type: Residential, Habitation Feature Type: House

Use: Residential, Habitation Archit. Style: Federation Bungalow

Walls: Brick Roof: Slate

Floors: 1 Integrity: Intact

Attic: Basement: Nominated By:

Visual Located on a rise above Sandy Bay Rd in front of Fahan School, Closeburn addresses Sandy Bay Rd rather than Braeside Ave but is virtually impossible to see from the road due to intervening buildings and hedges. The house is intervinible from the Biver Popular.

just visible from the River Derwent.

Historical Relationship: Built by Hobart businessman, T.G. Steele in 1908 and later owned by Dr Nairn Butler and his wife. The house has been called Tsu-Shima and Lampton in the past. When offered for sale to the Government in 1924 as a

gubernatorial residence it was described as having 3 living rooms, 7 bedrooms, 2 bathrooms, a store room, an enclosed verandah, a kitchen, scullery, wash-house, dairy and man's room as well as numerous outbuildings

including a garage and stable. The property was subdivided in c1938-40 to create Braeside Ave.

Description: A very fine rambling single storey brick residence with a slate hipped roof featuring several gables projecting to

different elevations. Gables feature pressed metal and timber screens. There are bay windows, an enclosed verandah to the eastern elevation and rendered corbels on the chimneys. The house has a small hip roofed

pavilion at the rear.





# STATEMENTS OF SIGNIFICANCE

(a)-Historical: (e)-Creative / Technical:

Closeburn is of historic cultural heritage significance because it demonstrates the development of Lower Sandy Bay as a popular residential suburb for successful Hobart business proprietors in the first decade of the twentieth century, particularly after the introduction of tram services in 1893.

(b)-Rarity: (f)-Community:

(c)-Research Potential: (g)-Association:

(d)-Representative of:

Closeburn is of historic cultural heritage significance because it is an outstanding example of a substantial Federation Bungalow.

Supported:	Not Supported:	Refer:	Signed:	01/11/2010

Name:	Long Beac	h Bathing Pavil	on		
	625 opp	Sandy Bay R	d	Sandy Bay	Hobart
Type:	Recreation			Feature Type:	Pavilion
Use:	Recreation			Archit. Style:	Late Twentieth Century Brutalist
Walls:	Concrete			Roof:	Concrete
Floors:	1			Integrity:	Intact
Attic:		Basement:	Nominated B	sy:	
Visual Relationships		lion is tucked in to Blinking Billy	• • •	Long Beach. It has a	a strong presence to the beach and the popular
Historical Relationship:	Designed	d by David Hartl	ey Wilson and built	in 1962 by Andrewa	artha Brothers to replace an earlier bathing shed.

Description: A concrete brick structure with twelve faceted bays featuring textured precast concrete panels. The panels were precast in sand on-site. The building is relieved by decorative work moulded in concrete along its front wall. It has a flat concrete roof doubling as a deck with iron railings around its perimeter. Garage doors are located at the western

end of the pavilion.



#### STATEMENTS OF SIGNIFICANCE

(a)-Historical:

The pavilion is of historic cultural heritage significance because it demonstrates the evolution of public amenities at a popular recreation location.

(b)-Rarity:

(c)-Research Potential:

(d)-Representative of:

The pavilion is of historic cultural heritage significance because it demonstrates the principal characteristics of a Late Twentieth Century Brutalist building.

Status:



(e)-Creative / Technical:

The pavilion is of historic cultural heritage significance because it demonstrates a degree of technical achievement in its construction techniques on site.

(f)-Community:

(g)-Association:

The pavilion is of historic cultural heritage significance because of its association with the prominent mid to late twentieth century Tasmanian architect, David Hartley Wilson.

Supported:	Not Supported:	Refer:	Signed:		01/11/2010

Name:	House
inallie.	110000

549 Sandy Bay Rd Sandy Bay Hobart

Type: Residential, Habitation Feature Type: House; Garden; Fence

Use: Residential, Habitation Archit. Style: Inter War Spanish Mission

Walls: Rendered brick Roof: Tile

Floors: 1 Integrity: Intact

Attic: Basement: Nominated By:

Visual Relationships Located on a rise above Sandy Bay Rd in Lower Sandy Bay the house is almost invisible from the street due to mature shrubs and trees. Its presence is indicated by a rendered fence with a Cordova tiled roof over the gate. The

house is visible from the river and has sweeping views over the river.

Historical Relationship:

Built in 1925 during a period of rapid suburban expansion in Lower Sandy Bay.

Description:

A white single storey rendered brick residence with a hipped Cordova tile roof. The house has prominent parapets, arched openings to an entrance portico, arched windows and tall flat roofed chimneys. It is set in an established exotic garden and features a rendered fence with a Cordova tiled roof to the gate.





#### STATEMENTS OF SIGNIFICANCE

(a)-Historical:	(e)-Creative / Technical:
(a)-HISIOHCAL	(C)-C)Calive / Technical.

The house is of historic cultural heritage significance because it demonstrates the rapid development of Lower Sandy Bay as a residential suburb in the interwar period.

(b)-Rarity: (f)-Community:

(c)-Research Potential: (g)-Association:

(d)-Representative of:

The house is of historic cultural heritage significance because it demonstrates the principal characteristics of an Inter War Spanish Mission in a fine garden setting and with an appropriate fence.

Supported:	Not Supported:	Refer:	Signed:		01/11/2010

Name:	House

622 Sandy Bay Rd Sandy Bay Hobart

Type: Residential, Habitation Feature Type: House; Garden; Hedge; Tennis Court

Use: Residential, Habitation Archit. Style: Federation Bungalow

Walls: Brick Roof: Tile

Floors: 1 Integrity: Intact

Attic: Basement: Nominated By:

Visual Set below Sandy Bay Rd in a large garden with numerous mature trees and shrubs, the house is located on the corner of Elma and Sandown Rds but is difficult to see from those roads because of hedges, shrubs and a paling

fence

Historical Built in c1910 by pioneer motor garage owner, Bert Heathorn, on land subdivided from the family's adjacent

Relationship: Sandown estate.

Description: A very fine single storey brick bungalow with a complex tiled roof featuring hipped and gabled elements and tall roughcast battered chimneys with terracotta pots. There is pressed metal and timber screening in the gables, a verandah supported by paired timber posts on brick pillars, and bays with casement windows topped by leaded toplights. The house is set in an established garden which includes a large cypress hedge and a tennis court. There

is a fine contemporaneous picket fence on the Sandy Bay Rd boundary.





#### STATEMENTS OF SIGNIFICANCE

(a)-Historical: (e)-Creative / Technical:

The house is of historic cultural heritage significance because it demonstrates the development of Lower Sandy Bay as a popular residential suburb for successful Hobart business proprietors in the first quarter of the twentieth century. In particular it is important demonstrating the beginnings of subdivisions in the Sandown/Nutgrove area.

(b)-Rarity: (f)-Community:

(c)-Research Potential: (g)-Association:

The house is of historic cultural heritage significance because of its association with the Heathorn family, a prominent commercial family in Hobart in the late nineteenth/early twentieth century which had large land holdings in Lower Sandy Bay.

#### (d)-Representative of:

The house is of historic cultural heritage significance because it is an outstanding example of a substantial Federation Bungalow set in extensive and established gardens with cypress hedge, tennis court and picket fence.

Supported:	Not Supported:	Refer:	Signed:		 01/11/2010	I

Fort Nelson Name:

> Folder St Sandy Bay Hobart

Military Fort: House Type: Feature Type:

Residential, Habitation Use: Archit. Style: Late Twentieth Century Organic

Corrugated iron Walls: Glass Roof:

Floors: Integrity: Intact

Attic: Basement: Nominated By:

Located on a prominent hilltop with sweeping 270 degree views. The house is surrounded by native bushland. Visual

Relationships

Description:

Fort Nelson was built ion 1909 as part of the Derwent River defence system. After purchasing it from the Historical Commonwealth in 1949 the well known architect, Esmond Dorney, and his wife built a small residence on one of the Relationship: two gun emplacements. A main house was built on the second emplacement in 1967 then replaced with a smaller dwelling in 1978 after being destroyed in a bushfire. The original 1949 dwelling was destroyed in fires in January

1998.

The site consists of the remains of Fort Nelson and a 1978 dwelling. The fort remains include reinforced concrete gun emplacement, observation point and magazines. There are also foundations of barracks and the fort commander's residence as well as early steel telegraph poles from Sandy Bay Rd. The residence is a circular dwelling steel framed structure on a concrete brick base and with large areas of glass wall. It was erected on the eastern gun emplacement. It features floor to ceiling windows giving views to the river from Bruny Island to the City of Hobart. Two small rectangular wings provide accommodation for bedrooms and services. The roof is a series of shallow barrels clad in corrugated iron. A small office/dwelling has been erected on the observation post site. The house is surrounded by native bushland and is accessed from Churchill Ave via a narrow paved lane.



#### STATEMENTS OF SIGNIFICANCE

#### (a)-Historical: (e)-Creative / Technical:

Fort Nelson is of cultural heritage significance as the final phase of shore-based defences erected along the Derwent River after European settlement. The infrastructure and the operations of the fort are easily understood by the remaining fabric.

(b)-Rarity:

Fort Nelson is of cultural heritage significance as a rare and relatively intact early twentieth century defensive fort along the Derwent River.

## (c)-Research Potential:

Fort Nelson is of cultural heritage significance as it has the potential to yield information on the operation of a defensive installation in the first half of the twentieth century.

# (d)-Representative of:

Fort Nelson is of cultural heritage significance because it demonstrates the principal characteristics of an early twentieth century defensive installation. The house is of cultural heritage significance as it demonstrates the principal characteristics of a The house is of cultural heritage significance as it demonstrates a high degree of creative and technical achievement in building a residence in an isolated location on an existing historic site.

(f)-Community:

#### (g)-Association:

Fort Nelson is of cultural heritage significance for its association with the military in Tasmania. The house is of cultural heritage significance for its association with the major postwar Tasmanian architect, Esmond Dorney.

Supported:		Not Supported:	Refer:	Signed:		01/11/2010
------------	--	----------------	--------	---------	--	------------

fine Late Twentieth Century Organic residence utilising its site and remnant historic fabric.

Supported:	Not Supported:	Refer:	Signed:		01/11/2010

Data Co	nection Sheet		117:	<b>5</b>
Name:	Cedar Court Hedges			
	Cedar Court	Sandy Ba	ay Hobart	
Type:	Residential, Other	Feature Type:	Hedge	
Use:	Residential, Other	Archit. Style:	Not applicable	
Walls:		Roof:		
Floors:		Integrity:	Intact	
Attic:	☐ Basement: ☐ Nomin	ated By:		
Visual Relationships	strong streetscape values. The lower	r part of Cedar Court is I	and behind several properties. The hedge has very lined with the cypress hedge on the eastern side an the fine Federation residence, The Gables, astrong	
Historical Relationship:		e hedge appears to be r	ntieth century and were planted extensively in parts related to the identified heritage property at 1 Cedar	
Description:		a significant hawthorn	boundaries and boundaries between a number of hedge on the lower part of Cedar Court. The listing restern side of Cedar Court.	
STATEMENT	TS OF SIGNIFICANCE		Significant Trees  o Hawthorn e Cypress	
(a)-Historical:		(e)-Crea	tive / Technical:	
they are a larg Sandy Bay der gardening phile	e of historic cultural heritage significance and early cypress hedge and hawthor monstrating early twentieth century land osophies. They also demonstrate the forthe identified heritage property, The Gal	n hedge in is the be scaping and rmer	ge is of historic cultural heritage significance becau est example of a cypress hedge in Sandy Bay.	se it
(b)-Rarity:		(f)-Com	munity:	
(c)-Research P	otential:	(g)-Asso	ociation:	
(d)-Representa	ative of:			
they demonstra	e of historic cultural heritage significanc ate the principal characteristics of subst awthorn hedges in Sandy Bay.			
Status:				

Supported:	Not Supported:	Refer:	Signed:	01/11/2010	

Name: Kingsley Bank

467 Sandy Bay Rd Sandy Bay Hobart

Type: Residential, Habitation Feature Type: House; Garden

Use: Residential, Habitation Archit. Style: Inter War Mediterranean

Walls: Rendered brick Roof: Tile

Floors: 1 Integrity: Largely Intact

Attic: Basement: Nominated By:

Visual Set well back in an elevated position on Sandy Bay Rd with low shrubby gardens in front. The house has sweeping

Relationships views over the River Derwent.

Historical Built by A.J. Walshe in 1932 the house demonstrates the rapid suburban growth in Lower Sandy Bay in the interwar

Relationship: years.

Description:

An imposing double fronted single storey residence with a tiled hip roof. It has a dominant white rendered façade with an entrance portico supported by concrete posts and flanked by arched parapets. A room has been extended out from the southern parapet while the northern parapet features three double hung sash windows with a fanlight

over the larger central window.





#### STATEMENTS OF SIGNIFICANCE

(a)-Historical: (e)-Creative / Technical:

The house is of historic cultural heritage significance because it demonstrates the rapid suburban growth of Lower Sandy Bay in the interwar years and changing fashions in domestic architecture.

(b)-Rarity: (f)-Community:

(c)-Research Potential: (g)-Association:

(d)-Representative of:

The house is of historic cultural heritage significance because it demonstrates the principal characteristics of an Inter War Mediterranean residence.

Supported:	Not Supported:	Refer:	Signed:	 /	01/11/2010

Name:	House

469 Sandy Bay Rd Sandy Bay Hobart

Type: Residential, Habitation Feature Type: House; Garden; Fence; Mature tree

Use: Residential, Habitation Archit. Style: Inter War Georgian Revival

Walls: Brick Roof: Tile

Floors: 2 Integrity: Intact

Attic: Basement: Nominated By:

Visual An imposing residence set well back from the road in an elevated position. The house has substantial gardens including a mature palm tree and an imposing concrete fence. It has fine views over the River Derwent.

Historical Built in 1939 by C.E. Wilson, the house demonstrates the rapid suburban growth of Lower Sandy Bay in the interwar years.

Description: An imposing two storey brick residence with a hipped tile roof featuring a very large hip roofed dormer. A concrete loggia with rounded and squared columns shelters the main door and a three faceted bay. The façade is flanked by

dominant concrete bays on stone bases. A flight of stone balustraded steps leads to the house from the street and

(g)-Association:

the concrete fence. It passes through an established terraced garden and under a large palm tree.





#### STATEMENTS OF SIGNIFICANCE

(a)-Historical: (e)-Creative / Technical:

The house is of historic cultural heritage significance because it demonstrates the rapid suburban growth of Lower Sandy Bay in the interwar years and changing fashions in domestic architecture.

(b)-Rarity: (f)-Community:

(c)-Research Potential:

(d)-Representative of:

The house is of historic cultural heritage significance because it demonstrates the principal characteristics of an Inter War residence.

Supported:	Not Supported:	Refer:	Signed:	 01/11/2010

Terrace Name:

> 34-36 Queen St Sandy Bay Hobart

Residential, Habitation House Type: Feature Type:

Use: Residential, Habitation Archit. Style: Victorian townhouse

Brick Slate Walls: Roof:

Floors: Integrity: Altered

Attic: Basement: Nominated By:

Set back slightly from Queen St the house has an imposing street presence and forms an important part of the Visual nineteenth century streetscape.

Relationships

The terrace had been built as a pair of townhouses by 1862. At the time there were few buildings in the immediate Historical vicinity - the townhouse was one of the first suburban dwellings in this part of Sandy Bay. Relationship:

A two storey early to mid-Victorian brick terrace with a hipped slate roof with gables projecting to the street at either Description:

end. There are bay windows. Originally two properties it is now under single ownership and with alterations to the configuration of the residences. There have also been alterations to various elements of the terrace although the

basic form remains intact.





## STATEMENTS OF SIGNIFICANCE

(a)-Historical: (e)-Creative / Technical:

The terrace is of historic cultural heritage significance because it is one of the first townhouses in Sandy Bay demonstrating the first stages of suburban development behind Marieville Beach.

(b)-Rarity: (f)-Community:

The terrace is of cultural heritage significance as it is a rare surviving example of an early to mid-Victorian townhouse in Sandy Bay.

(g)-Association: (c)-Research Potential:

(d)-Representative of:

The terrace is of historic cultural heritage significance because it demonstrates the principal characteristics of an early to mid-Victorian terrace townhouse.

Supported:	Not Supported:	Refer:	Signed:	01/11/2010

Name: Stable

2 Ashfield St Sandy Bay Hobart

Type: Primary industry, Agriculture Feature Type: Stable

Use: Residential, Other Archit. Style: Vernacular

Walls: Weatherboard Roof: Corrugated iron

Floors: 2 Integrity: Largely intact

Attic: Basement: Nominated By:

Visual Located behind 2 Ashfield St, the stable has a street presence to Margaret St. It is set back a short distance from

Relationships Margaret St enabling cars to be parked in front.

Historical Built in the late nineteenth/early twentieth century as a stable. Relationship:

Description: A two storey weatherboard stable with a gabled corrugated iron roof and a loft door cut in as a dormer in the

Margaret St elevation. An iron hook is located above the loft opening to assist with hauling hay into the loft. There

are garage doors below the loft.





#### STATEMENTS OF SIGNIFICANCE

(a)-Historical: (e)-Creative / Technical:

The former stable has cultural heritage significance as a late nineteenth/early farm building in suburban Sandy Bay demonstrating former rural activities and transportation means.

(b)-Rarity: (f)-Community:

The former stable has cultural heritage significance as a rare surviving example of a late nineteenth/early twentieth century timber stable in an urban location.

(c)-Research Potential: (g)-Association:

(d)-Representative of:

The former stable has cultural heritage significance as it demonstrates the principal characteristics of a late nineteenth/early twentieth century stable.

Supported:	Not Supported:	Refer:	Signed:	/	01/11/2010

Name:	Stable

52 King St Sandy Bay Hobart

Type: Primary industry, Agriculture Feature Type: Stable

Use: Community services, scouting Archit. Style: Vernacular

Walls: Weatherboard Roof: Corrugated iron

Floors: 2 Integrity: Largely intact

Attic: Basement: Nominated By:

Visual Located in a large paved carpark the former stable is a strong visual element within the carpark.

Relationships

Historical Built in the late nineteenth/early twentieth century as a stable.

Relationship:

Description:

A two storey weatherboard stable with a gabled corrugated iron roof and a skillion addition at the rear. There is a loft entrance in one gable surmounted by a gantry and hook. Small timber doors are in the side elevation along with

small boarded up window openings.





#### STATEMENTS OF SIGNIFICANCE

(a)-Historical: (e)-Creative / Technical:

The former stable has cultural heritage significance as a late nineteenth/early twentieth century farm building in the modern commercial heart of Sandy Bay.

(b)-Rarity: (f)-Community:

The former stable has cultural heritage significance as a rare surviving example of a late nineteenth/early twentieth century timber stable in the modern commercial heart of Sandy Bay.

(c)-Research Potential: (g)-Association:

(d)-Representative of:

The former stable has cultural heritage significance as it demonstrates the principal characteristics of a late

nineteenth/early twentieth century stable.

Supported:	Not Supported:	Refer:	Signed:	 	 01/11/2010

Hobart

Name:	Rifle Range Caretaker's House
	Grace St

....

Type: Residential, Habitation Feature Type: Preschool

Use: Education, Child care Archit. Style: Federation Bungalow

Walls: Weatherboard Roof: Corrugated iron

Floors: 1 Integrity: Largely intact

Attic: Basement: Nominated By:

Visual Located adjacent to the playing fields of the University of Tasmania the house has little street presence. It is an Relationships unusually domestic scale Federation building in an otherwise institutional setting.

Historical Relationship: Built as a caretaker's residence for the Sandy Bay Rifle Range it was taken over by the University of Tasmania after it moved to its Sandy Bay location after World War II. In recent years it has been used as a child care centre.

Description: A single storey weatherboard bungalow on a brick base with a corrugated iron hipped roof featuring gables to two elevations and gable ventilators at the tops of the hips. The gables feature timber and pressed metal screens, windows are double hung sash with four pane upper sashes and there is an enclosed return verandah. The building is surrounded by a bare grassed yard which is enclosed by a modern child proof metal fence.

Sandy Bay



## STATEMENTS OF SIGNIFICANCE

(a)-Historical:	(e)-Creative / Technical
<b>\</b>	(-)

The former rifle range caretaker's residence is of historic cultural heritage significance because it is an integral remnant of the rifle range which occupied the site for many years prior to the university and which was an important part of Tasmania's defense training facilities.

(b)-Rarity: (f)-Community:

(c)-Research Potential: (g)-Association:

The former rifle range caretaker's residence is of historic cultural heritage significance because of its association with early twentieth century defense training in Tasmania.

(d)-Representative of:

Supported:	Not Supported:	Refer:	Signed:		01/11/2010

University Temporary Buildings Name: Grace St Sandy Bay Hobart Education, Tertiary Feature Type: Hut Type: Education, Tertiary Use: Archit. Style: Vernacular Walls: Weatherboard Corrugated iron Roof: Floors: Integrity: Largely intact Attic: Basement: Nominated By: Three modest huts located between the Grace St carpark and the former rifle range caretaker's residence at the Visual University of Tasmania. They have an unusually low scale and plain presentation in an otherwise institutional Relationships

Historical Relationship:

Transported to the University of Tasmania by the army when the university relocated to the Sandy Bay site in the 1940s the huts were temporary accommodation for science faculties which had been overcrowded at the Domain

campus

Description: Three utilitarian single storey weatherboard huts with gabled corrugated iron roofs. One is on a concrete base, the other two on timber posts. The huts have large timber warehouse type doors and mesh covered windows.





## STATEMENTS OF SIGNIFICANCE

(a)-Historical:	(e)-Creative / Technical:
The university temporary huts are of historic cultural heritage	
significance because they were among the first buildings exected	

The university temporary huts are of historic cultural heritage significance because they were among the first buildings erected at the new University of Tasmania site after its relocation from the Domain campus. They demonstrate the austere conditions of early accommodation at the university and in society in general after the Second World War.

(b)-Rarity: (f)-Community: (c)-Research Potential: (g)-Association:

(d)-Representative of:

Supported:	Not Supported:	Refer:	Signed:	/	01/11/2010

**Data Collection Sheet** T183 Verandah Post Pads Name: Hobart 163 opp Sandy Bay Rd Sandy Bay Transport, Land routes Gutters; Post Pads Type: Feature Type: Use: Transport, Land routes Not Applicable Archit. Style: Walls: Sandstone Roof: Floors: Integrity: Remnants Attic: Basement: Nominated By: The gutters are located on the road edge and are surrounded by modern concrete kerbing. Visual Relationships The gutters were installed in the nineteenth century while the verandah post pads are of a similar age. The pads Historical were used to support verandah posts for the building behind the existing façade. Relationship: Description: A short section of sandstone kerbing, five to six metres long with four square verandah post pads located at equal intervals in the kerbing.

STATEMENTS OF SIGNIFICANCE	
(a)-Historical:	(e)-Creative / Technical:
The kerbing and verandah post pads are of historic cultural heritage significance because they are early street furniture in the Sandy Bay shopping area demonstrating nineteenth century kerbing technology.	
(b)-Rarity:	(f)-Community:
(c)-Research Potential:	(g)-Association:
(d)-Representative of:	
The kerbing and verandah post pads are of historic cultural heritage significance because they demonstrate the principal characteristics of nineteenth century kerbing and street furniture.	

Supported:	Not Supported:	Refer:	Signed:	01/11/2010

Data Co	llection	Sheet				T184
Name:	St George	's Cemetery Stone	Wall			
	65 below	Sandy Bay Rd		Sandy Bay		Hobart
Type:	Cemetery		Feature	е Туре:	Wall	
Use:	Cemetery		Archit	t. Style:	Not applicable	
Walls:	Sandstone	)		Roof:		
Floors:			In	itegrity:	Remnants	
Attic:		Basement:	Nominated By:			
Visual Relationships	Remnan	ts of stone walling	on the street edge of S	andy Bay R	d with a strong street p	resence.
Historical Relationship:	Bay Cem	netery and the 1880	Cemeteries Act enabl	led the gove	rnment to close old bur	Bill established the Cornelian rial grounds. The 1926 St n at the nearby Albuera St
Description:		coursed sandstone n need of maintena		ing and cuto	uts for a former iron pa	lisade fence. The fence in
STATEMENT	rs of sig.	NIFICANCE				
(a)-Historical:				(e)-Creativ	ve / Technical:	
		nistoric cultural her an early cemetery				
(b)-Rarity:				(f)-Comm	unity:	
		nistoric cultural her ng remnant of a ni				
(c)-Research P	otential:			(g)-Associ	iation:	
(d)-Representa	tive of:					
	nonstrates tl	nistoric cultural her he principal charac ence.				
Status:						

Supported:	Not Supported:	Refer:	Signed:	01/11/2010

Data Co	llection	n Sheet						Т	185
Name:	Blinking B	Billy Point Lightl	house						
	652 adj	Sandy Bay	Rd		;	Sandy Bay		Hobart	
Type:	Transport,	, Maritime			Feature	Type:	Lighthouse		
Use:	Recreation	n			Archit.	Style:	Utilitarian		
Walls:	Prefabrica	ated steel				Roof:	Iron		
Floors:					Inte	egrity:	Intact		
Attic:		Basement:		Nominated	By:				
Visual Relationships	emplace		Alexar	nder Battery.	It is very o	close to the	boundary of a	phouse and the searchlight neighbouring property which is t.	5
Historical Relationship:	in 1955 use by t	it was saved fro	om de useum	molition by S . Located on	Sir Geoffry One Tree	Walch and the light	transferred to t ght was named	t estuary. Following decommi the Hobart City Council in 1979 d Blinking Billy Light after the n	5 for
Description:								external balcony. There is no osed by a barbed wire topped	
STATEMENT	TS OF SIG	SNIFICANCE							
(a)-Historical:						(e)-Creative	e / Technical:		

(a)-Historical:	(e)-Creative / Technical:
-----------------	---------------------------

Blinking Billy Lighthouse is of cultural heritage significance because it is an integral part of the system of navigation lights and markers erected around the coast of Tasmania in the late nineteenth and early twentieth centuries.

(f)-Community: (b)-Rarity:

Blinking Billy Lighthouse is of cultural heritage significance because it is a rare surviving example of an iron lighthouse tower dating from the turn of the century.

(g)-Association: (c)-Research Potential:

Blinking Billy Lighthouse is of cultural heritage significance

Refer:

because of its association with the Hobart Marine Board, a major player in maritime safety in late nineteenth/early twentieth century Tasmania.

## (d)-Representative of:

Blinking Billy Lighthouse is of cultural heritage significance because it demonstrates the principal characteristics of a c1900 estuarine lighthouse tower.

Not Supported:

Status:

Supported:

01/11/2010

Dilli Co	ileelle!!	Sneer			
Name:	House				
	597	Sandy Bay	y Rd	Sandy Bay	Hobart
Type:	Residential,	, Habitation		Feature Type:	House; Garden
Use:	Residential,	, Habitation		Archit. Style:	Federation Arts and Crafts
Walls:	Brick			Roof:	Tile
Floors:	2			Integrity:	Intact
Attic:		Basement:		Nominated By:	
Visual Relationships		•		0 , ,	esidence is partially shielded from the road by down Park and enjoys extensive views to the River
Historical Relationship:	The house	e was built o	during t	he early stages of suburbanisation o	of Lower Sandy Bay.
Description:	A fine two	storey bric	k reside	ence, rendered with roughcast, and	a tiled gable roof. The house has tall roughcast

Status:

II roughcast chimneys, bracketed upper gable infill, oriel windows and a porte cochere at the entrance which forms a balcony for the upper level. Windows are casement. The house is located in an established garden.





## STATEMENTS OF SIGNIFICANCE

(a)-Historical:	(e)-Creative / Technical:
The house is of cultural heritage significance because it is an early substantial residence demonstrating the growing popularity of Lower Sandy Bay as a residential suburb for successful Hobart business proprietors following the introduction of tram services in 1893.	
(b)-Rarity:	(f)-Community:
(c)-Research Potential:	(g)-Association:
	The house is of historic cultural heritage significance because of its association with the famous 1930s Hollywood actor, Errol Flynn.
(d)-Representative of:	
The house is cultural heritage significance because it is a fine example of a substantial Federation Arts and Crafts residence in an established garden.	

Supported: Not Supported: Refer: Signed: 01/1	11/2010

Name:	House

46 Parliament St Sandy Bay Hobart

Type: Residential, Habitation Feature Type: House

Use: Residential, Habitation Archit. Style: Federation Italianate

Walls: Weatherboard Roof: Corrugated iron

Floors: 2 Integrity: Intact

Attic: Basement: Nominated By:

Visual A very prominent residence providing a strong focal endpoint to Duke St. The house is set close to the street

Relationships boundary and is an integral element of the early twentieth century streetscape.

Historical E Relationship:

Built around the turn of the century when the Parliament St area experienced rapid suburban growth.

Description: A fine two storey weatherboard residence with a gabled corrugated iron roof, a three faceted bay window, finials and decorative barge boards. There is a semi enclosed bullnosed porch to the front door, a modern picket fence

enclosing a small modern garden and a paved carpark at the side.





#### STATEMENTS OF SIGNIFICANCE

(a)-Historical: (e)-Creative / Technical:

The house is of historic cultural heritage significance because it is an early house in the Parliament St residential area demonstrating its suburban development in the late nineteenth/early twentieth century.

(b)-Rarity: (f)-Community:

(c)-Research Potential: (g)-Association:

(d)-Representative of:

The house is of historic cultural heritage significance because it demonstrates the principal characteristics of a Federation Italianate residence.

Supported:	Not Supported:	Refer:	Signed:	/	01/11/2010

Name:	House
maille.	110000

718 Sandy Bay Rd Sandy Bay Hobart

Type: Primary industry, Agriculture Feature Type: House; Mature trees

Use: Residential, Habitation Archit. Style: Federation domestic

Walls: Weatherboard Roof: Corrugated iron

Floors: 1 Integrity: Intact

Attic: Basement: Nominated By:

Visual The cottage is set well below Sandy Bay Rd in a very large allotment. It addresses the river rather than the road Relationships and is very difficult to see from the road.

Historical Telestionship:

The early part of the cottage appears to date from the late nineteenth century when the district was largely rural.

Description:

A weatherboard cottage built in two periods. The rear (street) frontage is a small weatherboard wing with a corrugated iron hipped roof. The front is a c1910-20 L-shaped weatherboard wing addressing the river. It has a gabled corrugated iron roof with finials and barge boards and a plain verandah supported by timber posts. The cottage is located on a very large allotment with a mature oak tree near the Sandy Bay Rd boundary.

(g)-Association:





## STATEMENTS OF SIGNIFICANCE

(a)-Historical: (e)-Creative / Technical:

The cottage is of cultural heritage significance because it is a nineteenth century farm cottage on a large allotment demonstrating the former rural character of the district.

(b)-Rarity: (f)-Community:

(d)-Representative of:

(c)-Research Potential:

The cottage is of cultural heritage significance because it demonstrates the principal characteristics of a modest late nineteenth century farm cottage.

Supported:	Not Supported:	Refer:	Signed:	01/11/2010

Cottage Name:

> 108 Queen St Sandy Bay Hobart

Residential, Habitation House Type: Feature Type:

Residential, Habitation Use: Archit. Style: Victorian Regency

Walls: Rendered brick Corrugated iron Roof:

Floors: Integrity: Intact

Attic: Basement: Nominated By:

The cottage is set well back from the street behind a modern high picket fence. It is modest in scale and has little Visual street presence. Relationships

The cottage appears to have been built in c1840 during the initial phase of residential development in Sandy Bay. Historical Relationship:

A very fine small double fronted single storey detached rendered brick cottage with a hipped corrugated iron roof. It Description:

has stone sills, lintels and architraves, and a late Victorian verandah with timber posts and cast iron frieze.





## STATEMENTS OF SIGNIFICANCE

(a)-Historical:	(e)-Creative / Techn
(a)-1118t011ca1.	(e)-Cleative / lec

The cottage is of cultural heritage significance because of its ability to demonstrate the pattern of early land settlement and modest residential buildings.

(f)-Community: (b)-Rarity:

The cottage is of cultural heritage significance because it is a rare surviving example of a very early rendered brick cottage. Its largely intact condition enhances this significance.

(g)-Association: (c)-Research Potential:

(d)-Representative of:

The cottage is of historic heritage significance because of its ability to demonstrate the principal characteristics of a single storey Victorian Regency cottage.

Supported:	Not Supported:	Refer:	Signed:		01/11/2010

Name:	Stella Maris

11 Rose Court

Sandy Bay

Hobart

Type: Primary Industry, Agriculture

Feature Type:

House

Use:

Residential, Habitation

Archit. Style:

Federation Arts and Crafts

Walls: Brick

Roof:

Corrugated iron

Intact

Floors:

Integrity:

Nominated By:

Visual Relationships

Attic:

Located in an elevated position near the boundary of the recently formed Rose Court, Stella Maris has an imposing presence with sweeping views to the east. The house has an important historical and visual relationship with the Mt

St Canice complex across the road.

Basement:

Historical Relationship:

Built in 1903 at a cost of 700 pounds, Stella Maris was designed by well known architect A.C. Walker. It was built as

'commodious men's quarters' for workers working in the Mt St Canice farm and was later used as hostel

accommodation for girls.

Description:

A fine modest single storey house in the Arts and Crafts style. It has a gabled corrugated iron roof with upper gable infill of shingles at the ends and pressed metal and timber in the main gable. There is a verandah supported by timber posts and a large circular brick arch surrounding paned sash windows at the front of the house.



## STATEMENTS OF SIGNIFICANCE

(a)-Historical:

Stella Maris is of cultural heritage significance as an important element of the Mt St Canice complex for 'fallen girls'.

(b)-Rarity:

(c)-Research Potential:

(d)-Representative of:

Stella Maris is of cultural heritage significance as a fine example of a modest Federation Arts and Crafts residence.

Status:

1	
	A STATE OF THE STA

# (e)-Creative / Technical:

(f)-Community:

Stella Maris is of cultural heritage significance as it is valued by the community as an important element of the Mt St Canice complex.

(g)-Association:

Stella Maris is of cultural heritage significance because of its association with the significant early twentieth century Tasmanian architect, A.C. Walker, and with the Catholic Church.

Supported:	Not Supported:	Refer:	Signed:		01/11/2010

Name: House

34 Princes St Sandy Bay Hobart

Type: Residential, Habitation Feature Type: House

Use: Residential, Habitation Archit. Style: Victorian Georgian

Walls: Weatherboard Roof: Corrugated iron

Floors: 1.5 Integrity: Largely intact

Attic: Basement: Nominated By:

Visual Set back a little from the street in a slightly elevated position the house addresses the street strongly. It forms a fine Relationships pair with the adjacent heritage listed cottage at 32 Princes St. It is an important part of the late Victorian

streetscape of Princes St.

Historical Built in the late Victorian period and demonstrating the growing popularity of Upper Sandy Bay as a residential

Relationship: suburb.

Description: A double fronted one and a half storey weatherboard cottage with a corrugated iron hipped roof. There is a

verandah at the front with timber posts and balustrade and cast iron frieze and. There is a pair of gable dormers with decorative barge boards and finials, sandstock chimneys, later extended, and a twentieth century weatherboard extension to the west. The house is fronted by a picket fence on the street boundary.

(g)-Association:





## STATEMENTS OF SIGNIFICANCE

(a)-Historical:	(e)-Creative / Technical:
-----------------	---------------------------

The cottage is of cultural heritage significance as a Victorian cottage demonstrating the sequential development of Upper Sandy Bay as a residential suburb in the late nineteenth century.

(b)-Rarity: (f)-Community:

(d)-Representative of:

(c)-Research Potential:

The cottage is of cultural heritage significance because it demonstrates the principal characteristics of a late Victorian Georgian cottage.

Supported:	Not Supported:	Refer:	Signed:		01/11/2010

Name: House

> 79 Princes St Sandy Bay Hobart

Residential, Habitation Feature Type: House Type:

Residential, Habitation Victorian Gothic Use: Archit. Style:

Walls: Weatherboard Corrugated iron Roof:

Floors: 1.5 Integrity: Largely intact

**✓** Attic: Basement: Nominated By:

Set close to the street boundary the house has a imposing presence to the street and is an integral part of the late Visual Victorian streetscape.

Relationships

The house appears to have been built in the 1880s when Upper Sandy Bay was becoming an increasingly popular Historical residential district. Relationship:

A fine one and a half storey weatherboard residence on a stone base. It has a steep pitched corrugated iron hipped Description:

roof featuring a prominent gable to the street frontage. The gable features ornate decorative barge boards, a finial, a shuttered upstairs window and a three faceted bay on the ground floor. There is also a small dormer in the western roof. The original bullnosed verandah has been removed and replaced with an unsympathetic timber

pergola.





## STATEMENTS OF SIGNIFICANCE

(a)-Historical:	(e)-Creative / Technical:

The house is of cultural heritage significance because it is a Victorian residence demonstrating the growing popularity of Upper Sandy Bay as a residential suburb in the late nineteenth century.

(f)-Community: (b)-Rarity:

(g)-Association: (c)-Research Potential:

(d)-Representative of:

The house is of cultural heritage significance because it demonstrates the principal characteristics of a Victorian Gothic residence.

Supported: Not Supported: Refer: Signed: 01/1	11/2010

Name:	House

18 Marieville Esp Sandy Bay Hobart

Type: Residential, Habitation Feature Type: House

Use: Residential, Habitation Archit. Style: Federation Italianate

Walls: Brick Roof: Corrugated iron

Floors: 2 Integrity: Intact

Attic: Basement: Nominated By:

Visual Relationships

Set back a little from the street on the corner of Marieville Esp and Marsden St the house has an imposing presence overlooking Marieville beach. It is part of an important group of three residences which form an outstanding heritage group and which contribute significantly to the waterfront.

odistanding heritage group and which contribute significantly to the waternorth

Historical The house was built in c1900 when the neighbourhood behind Marieville Esp was becoming an increasingly popular residential area.

Description:

A fine two storey Italianate house in brick with a hipped corrugated iron roof featuring gables projecting to both street elevations. There is roughcasting and timber screens in both gables and roughcasting between the upper floor windows. The gables surmount two storey bays. A return verandah featuring timber posts, timber balustrade to the top verandah and timber frieze to the bottom runs between the gables at both levels. The house has stone sills to double hung sash windows and top and side lights to doors at both levels.





## STATEMENTS OF SIGNIFICANCE

(a)-Historical:	(e)-Creative / Technical:
-----------------	---------------------------

The house is of cultural heritage significance for its ability to illustrate the historical and sequential subdivision of land behind Marieville Esplanade.

(b)-Rarity: (f)-Community:

(c)-Research Potential: (g)-Association:

(d)-Representative of:

The house is of historic heritage significance because of its ability to demonstrate the principal characteristics of a fine suburban Italianate residence. Its significance is enhanced because it is an integral element of an important group of three similar residences.

Supported:	Not Supported:	Refer:	Signed:		 01/11/2010	

Name:	House	
	20	

0 Marieville Esp Sandy Bay

Feature Type:

Hobart

Use: Residential, Habitation

Archit. Style:

Federation Italianate

Walls: Brick

Roof:

Corrugated iron

Intact

Floors: 2

Integrity:

Attic:

Type:

Basement:

Nominated By:

Visual Relationships Set back a little from the street the house has an imposing presence overlooking Marieville beach. It is part of an important group of three residences which form an outstanding heritage group and which contribute significantly to

the waterfront.

Historical Relationship:

The house was built in c1900 when the neighbourhood behind Marieville Esp was becoming an increasingly

ip: popular residential area.

Residential, Habitation

Description:

A fine two storey brick residence with a corrugated iron hipped roof featuring flying gables to the front and northern elevations. The gables feature roughcast and timber infill. The street facing gable has square bays on both floors. A return verandah supported by timber posts, paired on the street elevation, and with a cast iron railing at the upper level runs between the gables. The doors (five panelled main entrance) feature top and side lights. The residence is the middle residence of an important group of three which have similar proportions and detailing.





## STATEMENTS OF SIGNIFICANCE

(a)-			

The house is of cultural heritage significance for its ability to illustrate the historical and sequential subdivision of land behind Marieville Esplanade.

(b)-Rarity:

(f)-Community:

(e)-Creative / Technical:

(c)-Research Potential:

(g)-Association:

(d)-Representative of:

The house is of historic heritage significance because of its ability to demonstrate the principal characteristics of a fine suburban Italianate residence. Its significance is enhanced because it is an integral element of an important group of three similar residences.

Supported:	Not Supported:	Refer:	Signed:		01/11/2010

Name:	House

22 Marieville Esp Sandy Bay Hobart

Type: Residential, Habitation Feature Type: House

Use: Residential, Habitation Archit. Style: Federation Italianate

Walls: Brick Roof: Corrugated iron

Floors: 2 Integrity: Intact

Attic: Basement: Nominated By:

Visual Relationships Set back a little from the street the house has an imposing presence overlooking Marieville beach. It is part of an important group of three residences which form an outstanding heritage group and which contribute significantly to

the waterfront.

Historical The house was built in c1900 when the neighbourhood behind Marieville Esp was becoming an increasingly

Relationship: popular residential area.

Description: A fine two storey brick residence with a corrugated iron hipped roof featuring flying gables to both street elevations. The gables feature roughcast and timber infill. The Marieville Esp facing gable has square bays on both floors. A

return verandah supported by timber posts, paired on the Marieville Esp elevation, and with a timber balustrade identical to that of 18 Marieville Esp at the upper level and a timber frieze at the lower runs between the gables. The doors (five panelled main entrance) feature top and side lights. The residence is one of an important group of three

(g)-Association:

which have similar proportions and detailing.





#### STATEMENTS OF SIGNIFICANCE

(a	a)-Historical:	(e)-Creative / Technical:

The house is of cultural heritage significance for its ability to illustrate the historical and sequential subdivision of land behind Marieville Esplanade.

(b)-Rarity: (f)-Community:

(d)-Representative of:

(c)-Research Potential:

The house is of historic heritage significance because of its ability to demonstrate the principal characteristics of a fine suburban Italianate residence. Its significance is enhanced because it is an integral element of an important group of three similar residences.

Supported:	Not Supported:	Refer:	Signed:		 01/11/2010	

Name: Sandy Bay Rivulet Bridge

135 adj Sandy Bay Rd Sandy Bay Hobart

Type: Transport, Land routes Feature Type: Bridge; Retaining wall

Use: Transport, Land routes Archit. Style: Not applicable

Walls: Sandstone Roof:

Floors: Integrity: Damaged

Attic: Basement: Nominated By:

Visual The bridge is visible below the current rivulet crossing on Sandy Bay Rd.

Relationships

An early bridge crossing of Sandy Bay Rivulet, possibly relating to the first formed road constructed in 1824.

Historical Relationship:

Description:

The bridge is of coursed sandstone with a later brick arch (probably to replace an earlier arch. The abutments are largely intact although the top of the bridge has been overlaid with a twentieth century concrete carriageway. Nineteenth century sandstone retaining walls upstream of the bridge have been rendered over with cement. The original stone work is visible where the concrete is falling away. A section of the original bridge stonework is

threatened by a tree growing in the side.



## STATEMENTS OF SIGNIFICANCE

(a)-Historical:

The bridge is of historic cultural heritage significance because of its ability to demonstrate the growth and development of communication and transportation in Colonial Tasmania.

(b)-Rarity:

The bridge is of historic cultural heritage significance because it is a rare surviving colonial sandstone bridge in Hobart.

(c)-Research Potential:

The abutments have the potential to yield information on colonial bridge building techniques.

(d)-Representative of:

The bridge is of cultural heritage significance as they demonstrate the principal characteristics of colonial masonry bridges.

Status:



## (e)-Creative / Technical:

The bridge is of historic heritage significance because of their ability to demonstrate a high degree of technical and creative achievement.

(f)-Community:

(g)-Association:

Supported:	Not Supported:	Refer:	Signed:	/	01/11/2010

Not Supported:

Refer:

01/11/2010

Name:								
Trimor		Continue	Tumos					
Type:	Feature Type:							
Use:	Archit. Style:							
Walls:		_	Roof:					
Floors:			tegrity:					
Attic:	Basement:	Nominated By:						
Visual Relationships								
Historical Relationship:								
Description:								
STATEMENTS OF S	GNIFICANCE							
(a)-Historical:			(e)-Creative / Technical:					
(b)-Rarity:			(f)-Community:					
(c)-Research Potential:			(g)-Association:					
(d)-Representative of:								
Status:								

Not Supported:

Refer:

01/11/2010

Name:							
Type:	Feature Type:						
Use:	Archit. Style:						
Walls:	Roof:						
Floors:	Integrity:						
Attic:	Basement: Nominated By:						
Visual Relationships							
Historical Relationship:							
Description:							
STATEMENTS O	F SIGNIFICANCE						
(a)-Historical:	(e)-Creative / Technical:						
(b)-Rarity:	(f)-Community:						
(c)-Research Potent	al: (g)-Association:						
(d)-Representative of	of:						
Status:							

Not Supported:

Refer:

01/11/2010

Name:							
T.							
Type:	Feature Type:						
Use:	Archit. Style:						
Walls:	Roof:						
Floors:	Integrity:  Basement:  Nominated By:						
Attic:	Basement:						
Relationships							
Historical Relationship:							
Description:							
STATEMENTS OF	SIGNIFICANCE						
(a)-Historical:	(e)-Creative / Technical:						
(b)-Rarity:	(f)-Community:						
(c)-Research Potentia	g)-Association:						
(d)-Representative of							
Status:							

Not Supported:

Refer:

01/11/2010

Name:							
Т	Fortuna Tomas						
Type:	Feature Type:						
Use:	Archit. Style:						
Walls:	Roof:						
Floors: Attic:	Integrity:  Basement:  Nominated By:						
Visual	Basement: Nominated By:						
Relationships							
Historical Relationship:							
Description:							
STATEMENTS	OF SIGNIFICANCE						
(a)-Historical:	(e)-Creative / Technical:						
(b)-Rarity:	(f)-Community:						
(c)-Research Pote	ntial: (g)-Association:						
(d)-Representativ	of:						
Status:							

Not Supported:

Refer:

01/11/2010

Name:								
T.								
Type:	Feature Type:							
Use:	Archit. Style:							
Walls:	Roof:							
Floors:	Integrity:  Basement:  Nominated By:							
Attic:  Visual Relationships	Basement: Nominated By:							
Historical Relationship:								
Description:								
STATEMENTS	OF SIGNIFICANCE							
(a)-Historical:	(e)-Creative / Technical:							
(b)-Rarity:	(f)-Community:							
(c)-Research Pote	ntial: (g)-Association:							
(d)-Representative	of:							
Status:								

Not Supported:

Refer:

01/11/2010

Name:							
Type:	Feature Type:						
Use:	Archit. Style:						
Walls:	Roof:						
Floors:	Integrity:						
Attic:							
Visual Relationships	Busement. Nonlinated By.						
Historical Relationship:							
Description:							
STATEMENTS (	OF SIGNIFICANCE						
(a)-Historical:	(e)-Creative / Technical:						
(b)-Rarity:	(f)-Community:						
(c)-Research Poter	tial: (g)-Association:						
(d)-Representative	of:						
Status:							

Not Supported:

Refer:

01/11/2010

Name:							
_							
Type:	Feature Type:						
Use:	Archit. Style:						
Walls:	Roof:						
Floors:	Integrity:  Basement: Nominated By:						
Attic: Visual	Basement: Nominated By:						
Relationships							
Historical Relationship:							
Description:							
STATEMENTS	S OF SIGNIFICANCE						
(a)-Historical:	(e)-Creative / Technical:						
(b)-Rarity:	(f)-Community:						
(c)-Research Pote	ential: (g)-Association:						
(d)-Representativ	ve of:						
Status:							

Not Supported:

Refer:

01/11/2010

Name:					
Type:	Feature Type:				
Use:	Archit. Style:				
Walls:	Roof:				
Floors:	Integrity:				
Attic:	Basement: Nominated By:				
Visual Relationships					
Historical Relationship:					
Description:					
STATEMENTS (	DF SIGNIFICANCE				
(a)-Historical:	(e)-Creative / Technical:				
(b)-Rarity:	(f)-Community:				
(c)-Research Poter	tial: (g)-Association:				
(d)-Representative	of:				
Status:					

Not Supported:

Refer:

01/11/2010

Name:						
T.						
Type:	Feature Type:					
Use:	Archit. Style:					
Walls:	Roof:					
Floors:	Integrity:					
1 100101	Basement: Nominated By:					
Visual Relationships						
Historical Relationship:						
Description:						
STATEMENTS OF	SIGNIFICANCE					
(a)-Historical:	(e)-Creative / Technical:					
(b)-Rarity:	(f)-Community:					
(c)-Research Potentia	: (g)-Association:					
(d)-Representative of						
Status:						

Not Supported:

Refer:

01/11/2010

Name:						
Trimor		Footume	Tumoi			
Type:		Feature				
Use:	Archit. Style:					
Walls:	Roof:					
Floors:	Integrity:					
Attic:	Basement:	Nominated By:				
Visual Relationships						
Historical Relationship:						
Description:						
STATEMENTS OF SI	GNIFICANCE					
(a)-Historical:			(e)-Creative / Technical:			
(b)-Rarity:			(f)-Community:			
(c)-Research Potential:			(g)-Association:			
(d)-Representative of:						
Status:						