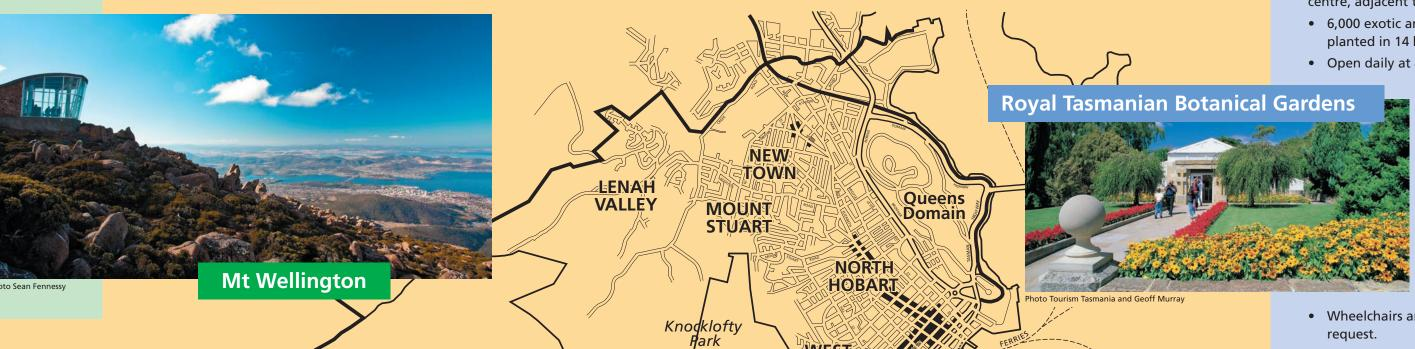
MT WELLINGTON provides a spectacular backdrop to Hobart and panoramic views of the City and Derwent River, and to a distance of 100km.

- Mt Wellington rises to a height of 1271 metres.
- Drive or take a coach tour to the pinnacle, which is 22km from the city centre.
- Barbecues and public toilets are provided at the picnic area at The Springs, which is approximately half way to the pinnacle.
- An enclosed observation shelter with interpretation displays is at the summit and is open daily from 8am to 4.30pm (6pm daylight saving time). People with disabilities may require assistance to access the shelter.
- Accessible walkway to western viewing deck.
- Accessible toilets.
- Accessible car parking.

The City of Hobart has an outstanding array of attractions for both tourists and residents to visit and enjoy.

City of Hobart



THE ROYAL TASMANIAN BOTANICAL GARDENS is Australia's second oldest botanic gardens and was established on the Queen's Domain in 1818. The Gardens is sited on the western bank of the Derwent River, two kilometres from the city centre, adjacent to Government House.

- 6,000 exotic and Australian native species are planted in 14 hectares (33 acres) of land.
- Open daily at 8am. Free admission.
 - Accessible parking zones are provided at the main entrance car park (enter off Tasman Highway).
 - An easy access pathway leads from the main entrance to the pond, Restaurant, Visitor Centre, Gardens Shop, Conservatory, Japanese Gardens and other main features in the Gardens.
- Wheelchairs are available for loan upon
- An easy access garden provides horticultural therapy opportunities for older people and people with disabilities.
- · Accessible toilets are provided.



buildings are registered with the National Trust. • Restored Georgian residences are a feature of Battery Point.

• Charming cottages are numerous in this small suburb, such as those which surround the circular village green, Arthur's Circus.

 Several antique shops and restaurants can be found in Hampden Road. Visit the Van Diemen's Land Memorial Folk Museum in historic "Narryna", which was completed in

 St George's Church was constructed in 1838, and the tower added in 1847. It can be found in Cromwell Street.

 Kelly's Steps link Kelly Street in Battery Point to the sandstone warehouses in Salamanca Place.

 Princes Park provides excellent views of the Derwent, Sullivans Cove and Mt Wellington. While much of this park is accessible to people in wheelchairs, some parts have steep gradients.

oto Tourism Tasmania & Tara Downey, Angela Blue Enterprises Pty Ltd

Mt Nelson

MT NELSON provides sweeping views of the Derwent River estuary and Greater Hobart, from the historic Signal Station on its summit. The area provides an ideal observation point in a quiet bushland setting.

 Mt Nelson Signal Station is at 700 Nelson Road, and is ten minutes drive by car from the City. Alternatively, travel by the Metro bus service which operates from Franklin Square.

 Picnic facilities and public toilets, including a unisex accessible toilet, are provided on the Signal Station site.

• The Mt Nelson Signal Station restaurant and kiosk are open daily.

• Bush walking tracks lead down to the suburbs of Sandy Bay and Taroona from the

courtesy of Geoffrey Lea

summit.

Salamanca Market

Salamanca

Place

Wrest Point Hotel Casino

LOWER

SANDY BAY

MOUNT

NELSON

Truganini Reserve

TAROONA

BATTERY

Enjoy the sights, sounds, flavours, action and colour of Australia's best outdoor market, every Saturday from 8.30 am to 3 pm at Hobart's Salamanca Place.

Set between graceful plane trees and the mellow sandstone facades of historic warehouses, Hobart's famous market at Salamanca Place attracts thousands of locals and visitors, every Saturday of the year.


- Fine Tasmanian art and craft.
- Flowers, fresh fruit and vegetables.
- Books and buskers, trash and treasure.
- Restaurants, galleries and outdoor cafes. • Public toilets including accessible toilets.
- Park in Salamanca Square, off Montpelier Retreat. Additional parking is reserved on Saturdays for people with disabilities, on the section of road between the two lawns, off
- Castray Esplanade. • Free wheelchair service.

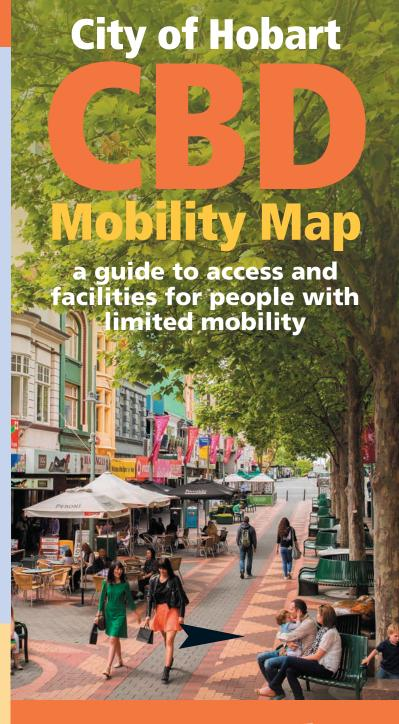


THE HOBART AQUATIC CENTRE was opened in 1997. The centre offers a climate controlled environment and a wide range of indoor facilities for use by all members of the community.

Entry off Davies Avenue at the Domain.

- Leisure pool with beach entry and water features.
- 25 metre, 6 lane pool.
- 50 metre, 8 lane pool.
- Dive/utility pool with platforms and springboards.
- Toddler pool and water slide.
- PVC wheelchair for pool entry available. • Other features include spa, sauna and steam room.
- · Cafe for refreshments.
- · Open daily except Christmas Day.
- Eight accessible parking zones available.
- Parent parking spaces available.
- Accessible change rooms and accessible toilets are provided.







Ph 13 3222

Information

Tasmanian Travel and Information Centre 20 Davey St (corner Elizabeth St) Ph 6238 4222. Open 7 days. Monday to Friday 8.30am to 5.30pm; Saturday, Sunday and public holidays 9am to 5pm.

Parking Information

Parking, transport and taxi concessions are available to assist people who have a permanent and severe disability. Enquiries: Transport Access Scheme Ph 1300 851 225. People with a temporary disability may apply for a temporary parking permit at the Hobart Council Centre Ph 6238 2711.

Metro Bus Information

To confirm if a wheelchair accessible bus is being used on a specific service, call 13 2201 (free call). All accessible bus services are marked with 💍 on individual timetables. Information on Metro's accessible services is available from the Hotline 13 2201, the Metroshop inside the Hobart GPO or at Metro's website at www.metrotas.com.au

Maxi Taxi Service **Taxi Combined Services**

Ph 13 2227 Information for people with hearing impairment

A public **TTY** payphone (Telephone TYpewriter) is available at the Royal Hobart Hospital.

Information for people with vision impairment

Map information for computer screens can be downloaded

at www.hobartcity.com.au

Free wheelchair service

To book a wheelchair for use at the Salamanca Market on Saturdays call 6238 2843 (Mon-Fri) or 0419 482 675 on market days. A free wheelchair for use in the CBD is also available from the Argyle Street Car Park: call 6238 2795.



Disclaimer: While all reasonable care has been taken in the preparation of this guide, no responsibility for omissions of any kind, whether negligent or otherwise, or for any loss, damage, injury or other consequence which may arise to any person relying on this publication, will be taken.

City of Hobart CBD Mobility Map a guide to access and facilities for people with limited mobility INTERCI **Toilets Onstreet Accessible Car Parking Spaces Accessible Toilets – open business hours** Magistrates **YCLE** LINC State Library Victoria Street cul de sac **Theatre Australian Taxation Office** Bathurst Street between Argyle and Elizabeth Royal Cat and Fiddle Arcade and Shopping Centre upper level B3 Watchorn Street half way up, right hand side ₩ A Liverpool Street opposite Mathers Lane **Police Station** Liverpool Street near Watchorn St **B3 Centrepoint Shopping Centre** C2 Murray Street near corner of Liverpool St В3 Argyle Street Car Park **Royal Hobart Hospital** C2 Collins Street near Harrington Street В4 under **C3** Victoria Street near Macquarie Street **B4** \\\ \Evans Trafalgar Place Arcade C1 Liverpool Street near Campbell Street Service Tasmania Collins Street opposite Collins Court **Federal Court C5** Street **C5** Collins Street outside Medicare, Trafalgar Place **C3** Civil Court **C5 C3 E** Federation Supreme Court Purdy's Mart near Wellington Court **C5** Macquarie Street outside Service Tasmania **Parliament House C5** Youth Arts and Recreation Centre D2 Salamanca Place outside Parliament House D2 Campbell Street near Royal Hobart Hospital City Hall **Hobart Private** Market Place Car Park Collins Street north of Campbell Street Franklin Square Macquarie Street outside Tasmanian Museum D3 Car Park D3 Tasmanian Museum and Art Gallery Elizabeth Street outside Hobart Council Centre D4 City of Hobart Town Hall D3 McDonald **Hobart Central** Elizabeth Street near Morrison Street, outside Ports Maritime Museum D3 Mid City 🗹 Hunter Street Market Place Corporation Building D4 **Hobart Council Centre Dunn Place** Franklin Wharf, rear of Waterside Pavilion D5 Salamanca Square Car Park **E2** Hunter Street (2 spaces) Salamanca Place **E5 E**5 Salamanca Place (2 spaces) Princes Wharf No 1 Castray Esplanade (2 spaces) Victoria **Accessible Toilets – open all hours** Dock The City of Hobart operates a free wheelchair service St David's Park for people wishing to shop in the CBD for a few hours. Car Park 🗾 Enquiries: Argyle Street Car Park, phone (03) 6238 2796. **Art Gallery Public Toilets – non accessible Harrington Street** For further information and additional copies, please contact Customer Services, City of Hobart, corner Cat & Fiddle Elizabeth and Davey Streets Hobart Tasmania 7000, phone (03) 6238 2711. **Parking** Constitution **Multi Storey Car Parks** Dock **Hobart Central Car Park*** Car entry from Melville Street, pedestrian entry from Kings Bathurst Street (10 accessible, 4 parent parking spaces) Pier **Village Cinema Complex Car Park** Tas Travel & **Marina** Car and pedestrian entry from Collins Street (3 accessible parking spaces) Centrepoint Car Park* Car entry from Victoria Street, pedestrian entry from Murray Street (16 accessible, 12 parent parking spaces) Audio tactile Council **Argyle Street Car Park*** Car entry from Argyle Street, pedestrian entry from State Offices -**™** Bus/Metro Elizabeth (9 accessible: 4 parent parking spaces: south side) Franklin Square Victoria (Accessible and parent parking spaces in Woolworths car **Street Pier** Taxi stand park: north side) **Trafalgar Place Car Park** Car entry from Macquarie Street, pedestrian entry from Accessible toilet Collins Street (4 accessible parking spaces) **Market Place Car Park** Car entry from Market Place, pedestrian entry **Public toilet** from Collins Street (8 accessible parking spaces) Salamanca Square Car Park FERRIES Baby change Car entry from Montpelier Retreat, pedestrian entry from Salamanca Square Day (3 accessible, 1 parent parking space) **Pedestrian Brooke Street Pier** Federal Court **Other Car Parks** Entry to major buildings Murray Village Cinema Complex & Car Park SALCON **Dunn Place Car Park** Street Pier Car and pedestrian entry from Davey Street Steep gradient - over 1 in 20 (2 accessible parking spaces) E BOARDOCK Car and pedestrian entry from Davey Street Rest spot and Franklin Wharf (4 accessible parking spaces) **Public TTY** Australian payphone **Tax Office Princes Wharf No 1 Other Accessible Car Parking Spaces** Supreme Court LINC State Library (1 accessible parking space) ≥ Castray Esplanade Mailbox Australian Tax Office (2 accessible parking spaces) Civil Court 19 Royal Hobart Hospital (short term parking with drop off/pick up) Services information Street Conservatorium of Music (1 accessible parking space) St Helens Hobart Town Hall (1 accessible parking space) Salamanca Place 🔈 **Tasmanian Travel and Private Hospital** Parliament House (1 accessible parking space) Malls, arcades Conservatorium of Music & shopping centres (F) to Salamanca Square Car Park Parks & gardens